
## Local Heritage List London Borough of Havering



Client: London Borough of Havering Date: July 2024



Essex County Council

Foreword from Councillor Graham Williamson, Cabinet Lead for Regeneration and Development:

"We dedicate this Local Heritage List in memory of Councillor Linda Hawthorn, following her passing in May 2023.

Councillor Hawthorn represented Upminster Ward on behalf of the Havering Residents Association Group from 1990 and served on a host of committees including Environment, Leisure and Culture and Regeneration, as well as being Member Champion for Historic Environment. She also supported Havering Arts Council, Upminster Windmill Preservation Trust and The Poyntz Charity, which provides almshouses and other help for the elderly.

We continue to mourn the loss of Linda, whose unwavering dedication to our historic environment and wider public service have profoundly impacted our community and her colleagues.

She continues to be deeply missed and I know her memory will continue to inspire future generations to pursue a path of dedication to our local heritage, and to have integrity and compassion in service to the public."

Our Havering community will always remember and be thankful for her exemplary service to our borough."

## Contents

Introduction Local Heritage Lists	<b>9</b> 9
Project Aims	9
Consultation and Adoption	10
Methodology Criteria for Assessing Assets	<mark>11</mark> 11
Survey Forms	13
Nominations	14
Additional Considerations	14
Review of the Local Heritage List	14
Example Local List and Nominations Proforma	16
Beam Park BP1: The Albion Public House and Moated Site	<mark>17</mark> 17
EIm Park ELP1: Astra House	<b>20</b> 20
ELP2: Single Officers Quarters	21
ELP3: The Good Intent Public House	22
Emerson Park EMP1: The Exchange, Hornchurch	<b>23</b> 23
EMP2: Emerson Park and Great Neames Halt	24
EMP3: 162, 164 and 166 Slewins Lane	26
EMP4: Cobblers Cottage	27
EMP5: Grasshoppers	28
EMP6: Pegtiles	29
EMP7: Tye Cottage	31
EMP8: Cattle Bridge	32
Gooshays G1: Forge House	<b>34</b> 34
G2: Rosemere and Jasmine Cottages	35
G3: The Forge and Forge Cottage	37
G4: Hill Farm House	39
G5: Pentowan Farm	41
G6: Spice Pits Farm Barn to NE of Farmhouse	43
G7: St Thomas C of E School	45
G8: Maylands Farmhouse	47
G9: Manor Farm House	49

G10: The Deer's Rest Public House (formerly The Bear Public House)	51
G11: The Red House	53
Hacton H1: Defence Buildings at Hornchurch Country Park	<b>55</b> 55
H2: RAF Hornchurch Heritage Centre	57
H3: St George's Hospital	58
Harold Wood HW1: The Church of St Peter	<b>59</b> 59
HW2: Barn at Great House	61
HW3: Great House	62
HW4: Harold Court	63
HW5: 121 Shepherds Hill	65
HW6: Ivy Lodge Farm	66
HW7: 4 and 5 Grays Cottages	67
HW8: Little Tomkyns	69
HW9: Great Readings Barn	71
Havering-atte-Bower HAB1: Bower Farmhouse and Outbuildings	<b>72</b> 72
HAB2: Fairlight	74
HAB3: Brickfield Cottage	76
HAB4: Fernside	77
HAB5: South Lodge	78
HAB6: The Hall	79
HAB7: The Walled Garden at Bedfords	80
HAB8: The Water Tower	81
HAB9: The Church of the Ascension	82
HAB10: Park Farm	84
HAB11: 1-4 Havering Green Cottages	85
HAB12: 5 and 6 The Green	87
HAB13: Dame Tipping's C of E School	88
HAB14: North Lodge	90
HAB15: The Vicarage	92
HAB16: The Orange Tree Public House	94
HAB17: White Lodge	96
HAB18: Havering Park Riding School	98
HAB19: Walls to Havering Park	100
Hylands & Harrow Lodge HL1: 213 Hornchurch Road	<b>101</b> 101
HL2: Harrow Inn (The Harrow)	102

HL3: Harrow Lodge	104
HL4: The Crown, Roneo Corner	105
Marshalls & Rise Park MRP1: 75 Main Road	<b>107</b> 107
MRP2: Harefield Manor Hotel	108
MRP3: Raphael's Park	110
MRP4: 1 Meadway, Romford	112
MRP5: 36 Meadway, Romford	114
MRP6: 40 Parkway	116
MRP7: 54 Parkway, Romford	118
MRP8: Marshalls Park Lower School	120
MRP9: Victoria Centre	121
MRP10: Reed Pond House, 23 Reed Pond Walk	123
MRP11: 29 Reed Pond Walk	125
MRP12: 31 Reed Pond Walk, Romford	127
MRP13: 33 Reed Pond Walk	129
MRP14: 37 Reed Pond Walk	131
Mawneys M1: The Church of the Good Shepherd	<b>133</b> 133
M2: Gobions Farm	135
M3: The Bell and Gate	136
Rainham & Wennington RW1: Berwick Pond Farm	<b>138</b> 138
RW2: 12 Broadway, Rainham	140
RW3: Outbuilding to the north of The Vicarage	141
RW4: The Angel Public House	142
RW5: The Bell Public House	144
RW6: Moor Hall	146
RW7: 9 to 27 Upminster Road South	147
RW8: Rainham Village Primary School and Nursery	148
RW9: South Hall Farm Cottage	150
Rush Green & Crowlands RGC1: Crowlands Infants School	<mark>151</mark> 151
RGC2: The Crown Public House	152
RGC3: Matlock House, 89 Mawney Road	154
RGC4: Triumphant Chapel (formerly Church of St John)	155
RGC5: Victorian Buildings, Oldchurch Hospital	156
RGC6: The Coopers Arms Public House	157
RGC7: Doctors and Nurses Blocks	158

Squirrels Heath SH1: The Drill Hotel	<b>160</b> 160
SH2: 1-6 and 7-12 Hare Hall Lane, Romford	162
SH3: 224 Main Road	164
SH4: 202-210 Main Road	165
SH5: Pump at Junction of Main Road and Severn Avenue	166
SH6: Squirrels Heath School	167
SH7: Hare Park School	169
SH8: The New Inn	170
SH9: 448, 450 and 452 Upper Brentwood Road	171
SH10: South Lodge Works	173
St Alban's SAL1: The Century Youth House	<b>175</b> 175
SAL2: 2 - 8 Brentwood Road	177
SAL3: 42-44 Brentwood Road	178
SAL4: The Durham Arms	179
SAL5: 3 King's Road, Romford	181
SAL6: 14 King's Road, Romford	182
SAL7: Parish Church of St Alban Protomartyr	182
SAL8: Kingsmead Mansions	184
SAL9: Former Park Lane School	185
SAL10: 19-23 Princes Road, Romford	187
SAL11: 20-28 Princes Road, Romford	188
SAL12: 46-62 Princes Road, Romford	190
SAL13: 230-268 South Street	192
SAL14: Page Calnan Building	194
SAL15: The Goose (formerly The Moreland Arms)	195
SAL16: The Old Oak Public House	196
SAL17: 91 Victoria Road	197
SAL18: 165-167 Victoria Road	198
SAL19: 169-171 Victoria Road	199
SAL20: Old Mill Parade	201
SAL21: Station Parade	203
SAL22: The Victoria Public House	205
SAL23: The Wheatsheaf Public House	206
SAN1: The Billet	<b>207</b> 207
SAN2: The Hermitage	208
SAN3: The Fatling (formerly The Bull Inn and Fatling and Firkin)	210

SAN4: The Chaplaincy	211
SAN5: The Rising Sun (formerly The Cricketers)	212
SAN6: Walls to Old Hornchurch Chaplaincy	213
SAN7: School House and Halls	214
SAN8: The Chequers Public House	215
SAN9: Jack Cornwell Cottages	216
SAN10: Taxi Offices	217
SAN11: Upminster Bridge Station	219
SAN12: Langtons Primary School	221
<b>St Edward's</b> SE1: Trinity Methodist Church	<b>222</b> 222
SE2: Gidea Park Preparatory School and Nursery (Balgores House)	224
SE3: 81 Eastern Road (The Orchard)	226
SE4: 84 and 86 (Roseville and Craigville) Eastern Road	227
SE5: 90 Eastern Road	228
SE6: 10 Gilbert Road	229
SE7: 25-35 High Street, Romford	229
SE8: Prudential Building	232
SE9: Romford Brewery (Havering Museum)	233
SE10: The White Hart	236
SE11: The Woolpack Inn	238
SE12: The Sun Public House	240
SE13: 40 Main Road	242
SE14: Hill Court	243
SE15: Romford Baptist Church	244
SE16: Romford Station	246
SE17: 62-76 Western Road	248
SE18: The Bull Inn	250
SE19: The Mawney Arms	252
SE20: Lloyds Bank	254
SE21: The Co-op Bank	256
SE22: 9 Market Place (HSBC)	258
SE23: 28 Market Place (Savers)	259
SE24: 64 South Street	260
SE25: 97 South Street	262
SE26: 99 - 101 South Street	263
SE27: 103-111 (odd) South Street	265
SE28: 113-117 South Street	267

SE29: 131 South Street	269
SE30: Quadrant Arcade	271
<b>Upminster</b> U1: Barn and farmhouse at Rainham Lodge	<b>274</b> 274
U2: 7 and 8 Church Lane	276
U3: St Mary's Church of England School (Bell House and Benyon House)	277
U4: Southside and Brookside	278
U5: White Post Farm	279
U6: Byron Parade	280
U7: Hacton House	282
U8: 1 and 2 United Cottages	284
U9: 1 and 2 Bridge Cottages	285
U10: 5 and 6 Bridge Cottages	286
U11: Banks House	287
U12: Estate House	288
U13: Manor Farm	289
U14: Exchange House	290
U15: 303 & 309 St Marys Lane	292
U16: Trinity United Reformed Church	294
U17: Barn West of Great Sunnings	296
U18: Cranham Hall Farm	297

## Introduction

#### **Local Heritage Lists**

The National Planning Policy Framework (2023, Para. 195) outlines that heritage assets range from sites and buildings of local historic value to those of the highest significance, such as World Heritage Sites which are internationally recognised to be of Outstanding Universal Value. These assets are an irreplaceable resource, and should be conserved in a manner appropriate to their significance, so that they can be enjoyed for their contribution to the quality of life of existing and future generations.

Non-designated heritage assets are buildings, monuments, sites, places, areas or landscapes identified as having a degree of heritage significance meriting consideration in planning decisions but which do not meet the criteria for designated heritage assets.<sup>1</sup>.

Local heritage listing is a means for communities and a local planning authority to identify heritage assets that are valued as distinctive elements of the local historic environment. It provides clarity on the location of assets and what it is about them that is significant, helping to ensure that strategic local planning properly takes account of the desirability of their conservation. Sometimes it may also help to identify additional assets of high significance, which may warrant consideration for designation at the national level. The process of preparing a local heritage list not only allows communities to identify local heritage that they would like recognised and protected, but it is also an opportunity for local authorities and communities to work in partnership. Creating a local heritage list helps to improve access to clear, comprehensive and current information about the historic environment at the local level through resources such as Historic Environment Records (HERs) which can speed up the planning process<sup>2</sup>. The local list can be provided to the Greater London Historic Environment Record (GLHER) so it forms part of wider datasets which are typically consulted during the planning process.

#### **Project Aims**

In 2023, the London Borough of Havering commissioned Place Services to undertake a review of the existing Local List. This started with setting criteria for assessing local listing. The draft criteria were subject to public consultation from 29<sup>th</sup> June 2023 to 10<sup>th</sup> August 2023 and were amended based on the comments received. Following this consultation and agreement on the proposed criteria, the sites on the existing Local List have been assessed against this criteria.

<sup>&</sup>lt;sup>1</sup> Planning Practice Guidance Paragraph: 039 Reference ID: 18a-039-20190723

<sup>&</sup>lt;sup>2</sup> https://historicengland.org.uk/images-books/publications/local-heritage-listing-advice-note-7/heag301-local-heritage-listing/

Members of the public and other interested parties were asked to nominate buildings, monuments, sites, places, areas and landscapes of local interest. The nominations were also assessed to determine whether they merit inclusion in the Local Heritage List.

This project will assist the London Borough of Havering to make clear and current information on nondesignated heritage assets accessible to the public and thereby provide greater clarity and certainty for developers and decision-makers.

### **Consultation and Adoption**

Consultation on the assessment criteria took place between 29<sup>th</sup> June and 10<sup>th</sup> August 2023 and the criteria has been amended based on the comments received.

Following this, a nominations period commenced in September 2023 during which nominations for new additions to the Local List were made. These were assessed individually by Place Services and recommendations were made for the final list to be proposed for adoption by the Council. The format of the final list proforma is included at the end of this document for reference.

# Methodology

The methodology below applies to both the re-assessment of the existing Local List entries against the new criteria and the review of the nominations. The nominated assets were assessed against the criteria to determine their inclusion on the Local List.

## **Criteria for Assessing Assets**

The criteria used to assess the existing Local List and nominated buildings, monuments, sites, places, areas or landscapes has been informed by the criteria and methodology suggested by Historic England. This approach ensures that the output is consistent with similar surveys at both a local and national level.

The selection criteria are inclusive and wide-ranging, ensuring that the Local List will take account of the range and distinctiveness of assets across the Borough. For inclusion in the Local List, an asset must be one of the types listed in the first 'Asset Type' criterion and must then demonstrate significance under at least one of the other criterion below. By doing so, this will determine that the asset has a degree of significance meriting consideration in planning decisions.<sup>3</sup>.

Criterion	Description
Asset Type	Heritage asset types, including buildings, structures, monuments, sites, places, areas, parks, gardens and designed landscapes may be considered for inclusion.
Age	The age of an asset is an important criterion. The Borough's historic environment reflects its development over time and includes medieval manors and farms, seventeenth and eighteenth century country house estates, nineteenth century suburbs, and early twentieth century housing developments. Assets dating from before the arrival of the railways (Romford in 1839, and Hornchurch and Upminster in 1885) are likely to be of particular interest. A large proportion of structures in Havering are likely to be of nineteenth or twentieth century derivation, however, for assets of a recent date, the degree of authenticity in regard to its architectural interest (see 'authenticity' criterion below) is important. Assets dating to the First and Second World Wars may also be of local interest.
Authenticity	This criterion is an important consideration in relation to the age of the asset and its architectural interest. Assets should be recognisably of their time, or of a phase in their history. If they have been unsympathetically altered, the change should be easily reversible. An asset which is substantially unaltered or retains the majority of its original features or elements, qualifies under this criterion.

<sup>3</sup> Planning Practice Guidance Paragraph; 039 Reference ID: 18a-039-20190723

Rarity	This is appropriate for all assets. Due to the rapid expansion of the Borough in the nineteenth and twentieth centuries following the arrival of the railways and the redevelopment of country estates in the c. 1930s, assets pre-dating the nineteenth century are likely to be less common.
Architectural and Artistic Interest	This criterion concerns the intrinsic design and aesthetic value of an asset relating to local and/or national styles, materials, construction and craft techniques, or any other distinctive characteristics. Whilst now in Greater London, much of Havering was historically part of the County of Essex and as such architectural styles, details and materials found in the Borough can be illustrative of its diverse historic development.
Group Value	This criterion applies to groupings of assets with a clear visual design or historic relationship. Examples in Havering may include Victorian terraces, military complexes or historic farmsteads.
Archaeological Interest	The asset may provide evidence about past human activity in the locality, which may be in the form of buried remains, but may also be revealed in the structure of buildings or in a designed landscape, for instance. Heritage assets with archaeological interest are the primary source of evidence about the substance and evolution of places, and of the people and cultures that made them.
Historic Interest (Including Social and Communal Interest)	A significant historical association of local or national note, including links to important local figures or industry that may enhance the significance of a heritage asset. Surviving documents and sources relating to assets may enhance their historic interest.
	Social and communal interest may be regarded as a sub-set of historic interest but has special value in local listing. As noted in the PPG: 'Heritage assets can also provide meaning for communities derived from their collective experience of a place and can symbolise wider values such as faith and cultural identity'. It therefore relates to places perceived as a source of local identity, distinctiveness, social interaction and coherence, contributing to the 'collective memory' of a place.
Designed Landscape Quality	This criterion concerns the interest attached to locally important historic designed landscapes, parks and gardens which may relate to their design or social history. Types of historic designed landscapes in the Borough
	include remains of medieval moated sites set within parkland, gardens associated with country houses, and landscapes potentially associated with prominent landscape designers.

### **Survey Forms**

An assessment pro-forma has been completed for every entry on the Local List (an example pro-forma is included below) to explain their significance. The same pro-forma assessment has been completed for any sites nominated for inclusion on the Local List.

To ensure the correct and most useful information is gathered for each site or nomination, the assessment form will include:

#### Section A

- Photograph
- Entry Name
- Unique Identification Number (composed of year assessed and chronological number, for example 2019001, 2019002)
- Site Address (including postcode **or** grid reference)
- Conservation Area (where appropriate)
- Ward
- Original use and current use (where known)
- Site accessible (yes/no).<sup>4</sup>

#### Section B

- Brief Description.<sup>5</sup>
- Assessment against criteria
- Notes (including any concerns)
- Overall condition
  - **Good:** Structurally sound, weathertight, no significant repairs required.
  - **Fair:** Structurally sound, but needing minor repairs or showing signs of a lack of general maintenance.
  - Poor: Deteriorating masonry and/or leaking roof and/or defective rainwater goods usually accompanied by rot outbreaks within and general deterioration of most elements of the building fabric, including external joinery; or where there has been a fire or other disaster which has affected part of the building.

<sup>&</sup>lt;sup>4</sup> Sites can only be accessed with the owner's permission. If the sites are not visible from the public realm their condition, completeness and overall significance cannot be fully appreciated and may hinder the assessment process.

<sup>&</sup>lt;sup>5</sup> Additional photographs can be provided here to illustrate particular features of significance.

- Very bad: Structural failure/instability and/or loss of significant areas of roof covering leading to major deterioration of interior; or where there has been a major fire or other disaster which has affected most of the building.
- Unable to determine (limited access or visibility).
- Date assessed

#### Section C

• Recommendation (inclusion or not inclusion, retention or removal)

#### **Nominations**

Nominated assets have been assessed against the above criteria, however, where nominations benefit from a national designation, such as Listed Buildings, these have been omitted from further assessment to avoid 'double designation'.

#### **Additional Considerations**

#### Access

Assessments have been undertaken from the public realm. Where a nomination is not visible from the public realm an assessment cannot be undertaken.

#### Unauthorised Works

Whilst these assessments may identify alterations or extensions which are unfavourable, no research has not been undertaken to determine whether these have the benefit of the appropriate permissions. Inclusion or exclusion from this report does not imply acceptability of any works.

#### Condition

This assessment includes a summary of condition. This summary is based upon available access and should not be considered definitive or conclusive. This is intended as an initial assessment to highlight the requirement for further action and to assist in the deliberation of the appropriateness of withdrawing Permitted Development Rights.

#### **Review of the Local Heritage List**

Using the below pro-forma, additional assets can be nominated for inclusion on the Local Heritage List by contacting DevelopmentPlanning@havering.gov.uk. They must meet the criteria detailed above to

be considered for inclusion. Any new nominations will be collated and reviewed as a group every three years (only if the number of nominations exceeds 10). If the number of nominations is below 10, the nominations will be on hold until the next review. Any nominations deemed to meet the criteria will be considered by the Council for addition to the Local Heritage List, and a revised Local Heritage List published. However, in accordance with national policy.<sup>6</sup>, should any assets be identified as having heritage value during the planning process, these will be considered as non-designated heritage assets in the determination of planning applications even if they are not included on the Local Heritage List.

<sup>&</sup>lt;sup>6</sup> Planning Practice Guidance; Paragraph: 040 Reference ID: 18a-040-20190723

## **Example Local List and Nominations Proforma**

#### **Section A: General Information**

1. Name				
2. UID				
3. Address				
4. Postcode				
5. Grid Ref				Insert Photograph
6a. Conservation	Yes		No	
Area				
6b. If yes, which CA				
7. Description (Including	a Asset	t Type	)	
	,		/	

8. Age (X)							
Pre-1840		1840-		1914-		Post	
		1913		1947		1947	
					Exact date	(if known):	
9. Authentic							
		gnificant pha					
		gnificant pha					
		gnificant pha			tions and/or	extensions	
		is of multiple		phases			
10. Archited	ctural and Ar	tistic Interest					
11. Historic	Interest (Inc	luding Socia	I and Comm	nunal Interes	t)		
12. Group \	/alue						
13. Landmark Status / Townscape Value							
14. Archaeo	ological Inter	rest					
15. Overall	Condition						
Good		Fair		Poor		Very Poor	
Unknown		Notes:					
16. Recomm	mended for i	nclusion		Yes		No	
17. Date of	assessment	t					

## **Beam Park**

## **BP1: The Albion Public House and Moated Site**

#### **Section A: General Information**

1 Nome	The Albien Dublic Her	ico and Maatad Sita
1. Name	The Albion Public Hou BP1	
2. UID	2 Rainham Road	and the second
3. Address		
4. Postcode	Rainham RM13 8SS	
5. Grid Ref	TQ 52151 82726	
6a. Conservation Area	No	
6b. If yes, which CA		
		The Albion Public House looking north
		REA DOVERSO 185 0 185 175 180 184 181 182 181 182 Tithe Map 1848
		B88 3'873 700 700 888 2'845 P 10 700 800 yds 889 1138 890 1138 892 315 05 Map: Revised: 1895, Published: 1897
7. Description (Including	g Asset Type)	

Central historic core of the building has two, faux half-timbered gables facing to the south (overlooking the car park). There are extensions to the west and east. The single-storey range around the beer garden may also have historic origins as ancillary yard buildings (potentially depicted on the 1890s OS map above).

The historic mapping indicates the presence of a medieval moated site to the east, this is still evident above ground.

0 000	Chaose an item
8. Age Exact date (if known):	Choose an item. Varies between the two structures The PH is nineteenth century, the Moated Site
Exact date (il known).	may be fourteenth century.
9. Authenticity	A single significant phase with significant alterations and/or extensions
10. Architectural and Artis	
	of the public house has been considerably diminished by modern additions and historic plan form, with the C19 range of lean-to outbuildings around a yard may have
survived.	
The moated interior now f	vives, with the southern part of the moat still water filled, though obscured by trees. forms the outer beer garden for the public house. It is of some architectural interest, form and pattern of high-status dwelling in the former rural landscape.
11. Historic Interest (Inclu	Iding Social and Communal Interest)
	to have historic origins as a beer house. The Chapman and Andre map of 1777 indicates stern side of the road, with 'Little Dovers' on the eastern side, at the site of the public
	around the beer garden may also have historic origins as ancillary yard buildings ne 1890s OS map above). Here the whole group are labelled ad 'Dovers'
	tates that plot 184 was an 'Orchard and Moat', under the ownership and occupancy of noated site is likely to have considerable archaeological potential and has significant
enclosing a raised platform in the east of England an	In the thirteenth to fourteenth centuries and consist of a rectangular ditch or moat, m, within which a manorial centre was established. They were particularly concentrated and were built outside of urban locations, but typical of the rural landscape, where they gnifying ownership and management of the land within the medieval feudal system. The rable historic interest.
12. Group Value	
	ve some limited links to the moated site, through the ownership in the past. However, s the moated manor and would not have had a functional relationship with the moated
13. Landmark Status / To	wnscape Value
	ne landmark value, although its setting and the street scene have not evolved
vicinity.	inded by mature trees, but the structure itself is not a prominent, visible feature in the
14. Archaeological Interes	
	me archaeological interest, due to its origins as a rural beer house on the edge of the

The moated site has a significant degree of archaeological interest, evidencing past settlement and ownership.			
15. Overall Condition	Fair		
Notes:	High potential for the moated site to be included. The public house does not sufficiently fulfil the criteria, due to its diluted architectural interest. Site visit recommended to photograph the Moated Site.		
16. Recommended for inclusion		Yes for the Moated Site – the Albion to be excluded	
17. Date of assessment 21/03/2024		21/03/2024	

## Elm Park ELP1: Astra House

#### **Section A: General Information**

1. Name	Astra House	
2. UID	ELP1	
3. Address	30 Astra Close,	
	Hornchurch	
4. Postcode	RM12 5NJ	
5. Grid Ref	TQ 52773 84937	
6a. Conservation	Yes	
Area		
6b. If yes, which CA	RAF Hornchurch	
	Conservation Area	

#### 7. Description (Including Asset Type)

A single-storey red brick building with a tiled hipped roof and small gablets, tall cupola with copper dome in the centre of the ridge. Symmetrical façade of seven bays with a central portico articulated with brick pilasters and supported on a pair of Tuscan columns, and a plain entablature which currently contains signage for the Rosewood Medical Centre. Six tall mullion and transom windows to the front elevation. Brick quoins. Connected rear range which has a taller roof, extended on several occasions. Currently a Medical Centre.

8. Age	1914-1947			
Exact date (if known):	1938			
9. Authenticity	A single significant phase with some alterations and/or extensions			
10. Architectural and Artis	stic Interest			
	less for RAF Hornchurch. The symmetrical façade, attractive portico on Tuscan			
	of architectural interest. The architecture is influenced by seventeenth century polite			
	ty construction and is of interest.			
11. Historic Interest (Inclu	Iding Social and Communal Interest)			
0 0	ant local historic interest due to its association with RAF Hornchurch and World War II.			
	ng both World Wars, defending London and the southeast of England from German			
8	e of Britain. In later years the airfield accommodated the Flying Aircrew Selection			
Centre. The RAF base clo	osed in 1962.			
12. Group Value				
	g group value with Astra Court East, Astra Court West (Single Officers Quarter) and			
the former Warrant Officers' accommodation buildings on Wood Lane.				
13. Landmark Status / Townscape Value				
The building makes a positive contribution to the streetscene at Astra Close. It is the principal building within				
the RAF Hornchurch Conservation Area.				
14. Archaeological Interest				
Some archaeological interest as evidence of late 1930s construction techniques and use of materials.				
15. Overall Condition Good				
Notes:				
16. Recommended for inclusion Yes				
17. Date of assessment				

### **ELP2: Single Officers Quarters**

#### **Section A: General Information**

1. Name	Single Officers Quarters		
2. UID	ELP2		
3. Address	34-66, Astra Close,		
	Hornchurch		
4. Postcode	RM12 5NJ		
5. Grid Ref	TQ 52745 84941		
6a. Conservation	Yes		
Area			
6b. If yes, which CA	RAF Hornchurch		
	Conservation Area		
7. Description (Including	ng Asset Type)		
Late 1030s purpose-b	uilt officer's accommodation b	lock Two-storey, red brick construction with tiled hipped	

Late 1930s purpose-built officer's accommodation block. Two-storey, red brick construction with tiled hipped roof and prominent chimney stacks. Mullion and transom windows. Accessed from both Astra Close and Wood Lane. North block is L shaped on plan and linked with south block. Also known as Astra Court West. Converted to residential flats. Modern rooflights and a box dormer.

8. Age	1914-1947			
Exact date (if known):	1938			
9. Authenticity	A single sig	gnificant phase with some alterations and/or extensions		
10. Architectural and Artis	stic Interest			
		f traditional construction with well-proportioned Neo-Georgian character reflects the interwar military buildings designed to fit discretely into urban		
11. Historic Interest (Inclu	ding Social a	and Communal Interest)		
These buildings formed the accommodation for single officers who worked at RAF Hornchurch during the middle decades of the twentieth century. The building is of significant local historic interest due to its association with RAF Hornchurch and World War II. The airfield operated during both World Wars, defending London and the southeast of England from German bombers during the Battle of Britain. In later years the airfield accommodated the Flying Aircrew Selection Centre. The RAF base closed in 1962.				
12. Group Value				
The building shares strong group value with Astra House, Astra Court East and the former Warrant Officers' accommodation buildings on Wood Lane.				
13. Landmark Status / Townscape Value				
N/A				
14. Archaeological Interest				
Some archaeological interest as evidence of late 1930s construction techniques and use of materials.				
15. Overall Condition	Good			
Notes:	Notes:			
16. Recommended for inc	16. Recommended for inclusion Yes			
17. Date of assessment		11/01/2024		

## **ELP3: The Good Intent Public House**

#### Section A: General Information

1. Name	The Good Intent Public Ho	use
2. UID	ELP3	
3. Address	South End Road,	
	Hornchurch	1
4. Postcode	RM12 5NU	the Alline Annual
5. Grid Ref	TQ 52863 84722	
6a. Conservation Area	No	
6b. If yes, which CA		
7. Description (Including	Asset Type)	

Two-storey public house of brick construction and rendered under a plain tile pitched roof with three chimney stacks along the ridge. Five multi-section casements on the first floor, one taller window breaking the eaves level, and a row of triple and double casement windows on the ground floor. Windows have leaded lights. A former doorway has been bricked up. Half of front façade painted dark red, half painted cream. Large single-story rear and side extensions with flat roofs.

8. Age	1914-1947			
Exact date (if known):				
9. Authenticity	A single significant phase with some alterations and/or extensions			
10. Architectural and Artis	stic Interest			
		e constructed in traditional style, typical of its time. Its simple form and windows, is of some architectural interest		
11. Historic Interest (Inclu	ding Social a	and Communal Interest)		
The public house is important in the local history for its association with RAF Hornchurch and the Second World War air force officers. It was the closest public house to the Officers Mess and quarters at the former RAF base and popular with aircrews during the Second World War. The pub-sign commemorates its association with the Second World War fighter pilots, and there are items of RAF Hornchurch memorabilia on display inside the pub. It is still an important social space for the surrounding community.				
12. Group Value				
The public house shares group value with the RAF Hornchurch buildings at Astra Close, Wood Lane and Second World War defence buildings in Hornchurch Country Park.				
13. Landmark Status / Townscape Value				
The building has local landmark value, deriving from its wide façade fronting the road.				
14. Archaeological Interest				
Some archaeological interest as evidence of late 1930s construction techniques and use of materials.				
15. Overall Condition	verall Condition Good			
Notes:				
16. Recommended for inc	lusion	Yes		
17. Date of assessment11/12/2023				

## **Emerson Park**

## EMP1: The Exchange, Hornchurch

#### **Section A: General Information**

1. Name	The Exchange, Hornchurch			
2. UID	EMP1			
3. Address	107 Butt Green Road,			
	Hornchurch	Vis ANS		
4. Postcode	RM11 2LD	the second second		
5. Grid Ref	TQ 53816 88294			
6a. Conservation	No			
Area				
6b. If yes, which CA				
7. Description (Including	a Asset Type)			
		ed brick construction in Neo-Georgian style. Flat roof behind		

Former Telephone Exchange building, two-storey red brick construction in Neo-Georgian style. Flat roof behind tall, rendered parapet. Three bay projection to front elevation, semi-circular arched windows at ground level, flat arched windows at first floor. Set back entrance bay to left with flat brick arch with keystone to doorway. Converted to residential flats.

8. Age	1914-1947		
Exact date (if known):			
9. Authenticity	A single significant phase and which is largely intact		
10. Architectural and Artis	stic Interest		
		Neo-Georgian style. Utilitarian in design which illustrates its original t good quality brickwork and simple detailing including semi-circular	
windows and keystone ab	<b>U</b>		
11. Historic Interest (Inclu	ding Social a	nd Communal Interest)	
The building has historic i	nterest and c	ommunal value deriving from its original function as the local Telephone	
Exchange.			
12. Group Value			
Some group value with other Telephone Exchange buildings across the Borough as a good example of this			
building type.			
13. Landmark Status / Townscape Value			
The building has some landmark and townscape value deriving from its distinctive form and character. It has			
prominent presence in the street.			
14. Archaeological Interest			
Some archaeological interest in its original fabric and any evidence of its original use as a Telephone			
Exchange.			
15. Overall Condition	Condition Good		
Notes:			
16. Recommended for inc	clusion	Yes	
17. Date of assessment 28/03/2024			

## **EMP2: Emerson Park and Great Neames Halt**

#### Section A: General Information

1. Name	Emerson Park and Great Neames Halt,
2. UID	EMP2
3. Address	Emerson Park
	Station, Butts
	Green Road,
	Hornchurch
4. Postcode	RM11 3HS
5. Grid Ref	TQ 53978 87866
6a. Conservation Area	No
6b. If yes, which CA	
7. Description (Including	
	, constructed on a frame of rolled steel columns and wrought iron brackets, vaulted
steel corrugated roof wit	n timber valances edging.

8. Age	1840-1913	
Exact date (if known):	1909	
9. Authenticity	A single significant phase and which is largely intact	
10. Architectural and Artis	stic Interest	
· ·	a canopy, single-row steel column construction and timber valance edging.	
11. Historic Interest (Including Social and Communal Interest)		
Emerson Park Railway Station open in 1909 to serve the Romford to Upminster line of the London, Tilbury and Southend Railway. It was originally named Emerson Park Halt and was shown in some timetables as Emerson Park and Great Neames Halt. A good example of unmanned halts which were the smallest of Victorian railway stations.		

12. Group Value			
N/A			
13. Landmark Status / To	wnscape Va	lue	
N/A			
14. Archaeological Interest			
Some archaeological interest as evidence of the construction and use of materials in nineteenth century transport infrastructure.			
15. Overall Condition	Good		
Notes:			
16. Recommended for inclusion Yes			
17. Date of assessment 11/12/2023			

## EMP3: 162, 164 and 166 Slewins Lane

#### **Section A: General Information**

1. Name	162, 164 and 166 Slewins Lane
2. UID	EMP3
3. Address	166 Slewins Lane,
	Hornchurch
4. Postcode	RM11 2BS
5. Grid Ref	TQ53770 88388
6a.	No No
Conservation	
Area	
6b. If yes, which	
CA	
7. Description (In	cluding Asset Type)

Group of three late eighteenth century cottages, historically named Burnt House Cottages. Two storeys with mansard tiled attic with catslide rear extension. Nos 164 and 166 weatherboarded. No 162 rendered. Sash and case windows differing in the numbers of panes. No 166 is larger, with symmetrical façade with central modern porch. Modern replacement sash windows in different styles.

8. Age	Pre-1840		
Exact date (if known):			
9. Authenticity	A single sig	nificant phase with some alterations and/or extensions	
10. Architectural and Artis	tic Interest		
An attractive row of cottag architectural interest.	ges with well-	proportioned form, vernacular details and traditional materials of	
11. Historic Interest (Inclu	ding Social a	and Communal Interest)	
Dating from the late eighteenth century, the row of cottages is one of the earliest survivals in the Borough. Of value in illustrating the historic rural character of the area prior to large scale nineteenth and twentieth century expansion.			
12. Group Value			
The cottages share group value with each other.			
13. Landmark Status / Townscape Value			
The cottages historically occupy a prominent position at the end of Butts Green Road.			
14. Archaeological Interest			
The surviving historic fabric is of archaeological value in illustrating eighteenth century construction techniques.			
15. Overall Condition	n Good		
Notes:	Notes:		
16. Recommended for inc	lusion	Yes	
17. Date of assessment26/01/2024			

## **EMP4: Cobblers Cottage**

#### **Section A: General Information**

1. Name	Cobblers Cottage	
2. UID	EMP4	
3. Address	274 and 276 Wingletye Lane,	
	Hornchurch	
4. Postcode	RM11 3BL	
5. Grid Ref	TQ55151 88321	
6a.	No	
Conservation		
Area		
6b. If yes, which		
CA		
		- Contraction of the second
7. Description (Inc	luding Asset Type)	
Nineteenth centur	y pair of timber framed cottages. C	Central section is one and a half storey and two bays, with
two casement win	dows at ground floor and pitched r	oof dormers. Later side extensions at each side. Pitched

tile roof with axial brick chimney stack. Replacement uPVC casement windows.

8. Age	Pre-1840		
Exact date (if known):			
9. Authenticity	A single significant phase with some alterations and/or extensions		
10. Architectural and Artis	tic Interest		
		vell-proportioned form and details This cottage is a characterful building Borough, and its traditional, vernacular architecture lends the house	
architectural and aesthetic		belough, and to additional, tomaodial alonitotato fordo alo nodoo	
11. Historic Interest (Inclu	ding Social a	and Communal Interest)	
This group of farmers cottages were historically associated with Grade II Listed Lilliput, one of the oldest buildings in the area. Historic value in permitting an appreciation of the historic rural character of the area prior to large scale nineteenth and twentieth century expansion.			
12. Group Value			
Taken as a group with the neighbouring properties at Pegtiles, Tye and Grasshopper Cottages, this site on Wingletye Lane has a distinct historic character set apart from the surrounding area which has been dominated by post-war and modern domestic housing.			
13. Landmark Status / Townscape Value			
N/A			
14. Archaeological Interest			
The surviving historic fabric is of archaeological value in providing evidence of eighteenth century construction techniques.			
15. Overall Condition	15. Overall Condition Good		
Notes:	Notes:		
16. Recommended for inc	lusion	Yes	
17. Date of assessment 26/01/2024			

### **EMP5: Grasshoppers**

#### **Section A: General Information**

1. Name	Grasshoppers	
2. UID	EMP5	and the second s
3. Address	264 Wingletye Lane, Hornchurch	
4. Postcode	RM11 3BL	
5. Grid Ref	TQ55180 88270	
6a. Conservation Area	No	
6b. If yes, which CA		
7. Description (Inc	luding Asset Type)	
clay tile roof. Main	, 0	e. Two storey and two bays, white rendered with plain der pitched timber porch, with single window at ground extension. Brick chimney stack.

8. Age	Pre-1840			
Exact date (if known):				
9. Authenticity	A single sig	A single significant phase with some alterations and/or extensions		
10. Architectural and Artis	stic Interest			
An attractive rural farmers	s cottage wit	h well proportioned form and vernacular details This cottage is a		
0		arliest survivals in the Borough, and its traditional, vernacular architecture		
lends the house a high his	storic and ae	esthetic value.		
11. Historic Interest (Inclu	ding Social a	and Communal Interest)		
		istorically associated with Grade II Listed Lilliput, one of the oldest		
		permitting an appreciation of the historic rural character of the area prior		
to large scale nineteenth	and twentiet	h century expansion.		
12. Group Value				
		ng properties at Pegtiles, Tye and Cobblers Cottages, this site on		
Wingletye Lane has a distinct historic character set apart from the surrounding area which has been dominated				
by post-war and modern domestic housing.				
13. Landmark Status / Townscape Value				
N/A				
14. Archaeological Interes	14. Archaeological Interest			
The surviving historic fabric is of archaeological value in providing evidence of eighteenth century construction				
techniques.				
15. Overall Condition Good				
Notes:	Notes:			
16. Recommended for inc	16. Recommended for inclusion Yes			
17. Date of assessment 26/01/2024				

### **EMP6: Pegtiles**

#### Section A: General Information



Seventeenth-eighteenth century timber frame cottage. One and a half storeys, three bays, white rendered with plain clay tile roof. Single-storey hipped-roof extension to north. Two storey later rear range with central small cupola and end chimney stack. Entrance within rear range within porch. Replacement uPVC casement windows.

8. Age	Pre-1840				
Exact date (if known):					
9. Authenticity	A single significant phase with some alterations and/or extensions				
10. Architectural and Artis	stic Interest				
An attractive rural farmers	s cottage with well proportioned form and vernacular details This cottage is a				
characterful building and	one of the earliest survivals in the Borough, and its traditional, vernacular architecture				
lends the house architect					
	ding Social and Communal Interest)				
This group of farmers cottages were historically associated with Grade II Listed Lilliput, one of the oldest					
buildings in the area. Historic value in permitting an appreciation of the historic rural character of the area prior					
to large scale nineteenth and twentieth century expansion.					
12. Group Value					
	e neighbouring properties at Cobblers, Tye and Grasshopper Cottages, this site on				
<b>.</b> .	tinct historic character set apart from the surrounding area which has been dominated				
by post-war and modern domestic housing.					
13. Landmark Status / Townscape Value					
N/A					
14. Archaeological Interes	st				

The surviving historic fabric is of archaeological value in providing evidence of potentially seventeenth century construction techniques and eighteenth century adaptations.			
15. Overall Condition	Good		
Notes:			
16. Recommended for inclusion Yes			
17. Date of assessment		26/01/2024	

## **EMP7: Tye Cottage**

#### **Section A: General Information**

1. Name	Tye Cottage	
2. UID	EMP7	
3. Address	268 and 270 Wingletye	
	Lane, Hornchurch	
4. Postcode	RM11 3BL	
5. Grid Ref	TQ5517488290	
6a.	No	
Conservation		
Area		
6b. If yes, which CA		
7. Description (Inc	cluding Asset Type)	
seventeenth-eight	teenth century or earlier single	storey range of timber-framed buildings, perhaps originally

seventeenth-eighteenth century or earlier single-storey range of timber-framed buildings, perhaps originally outbuildings. No 270 is two storeys with cross wing. Entrance within rear range within traditional timber porch. Slate roof with chimney stack.

8. Age	Pre-1840			
Exact date (if known):				
9. Authenticity	A single significant phase with some alterations and/or extensions			
10. Architectural and Artis	stic Interest			
An attractive rural farmers	s cottage with	n well proportioned form and vernacular details This cottage is a		
characterful building and	one of the ea	arliest survivals in the Borough, and its traditional, vernacular architecture		
lends the house architect	ural and aest	thetic value.		
11. Historic Interest (Inclu	ding Social a	and Communal Interest)		
		istorically associated with Grade II Listed Lilliput, one of the oldest		
buildings in the area. Hist	oric value in	permitting an appreciation of the historic rural character of the area prior		
to large scale nineteenth	and twentieth	n century expansion.		
12. Group Value				
Taken as a group with the neighbouring properties at Cobblers, Pegtiles and Grasshopper Cottages, this site				
on Wingletye Lane has a distinct historic character set apart from the surrounding area which has been				
dominated by post-war and modern domestic housing.				
13. Landmark Status / Townscape Value				
14. Archaeological Interest				
The surviving historic fabric is of archaeological value in providing evidence of potentially seventeenth century				
construction techniques and eighteenth century adaptations.				
15. Overall Condition Good				
Notes:	Notes:			
16. Recommended for inc	16. Recommended for inclusion Yes			
17. Date of assessment	17. Date of assessment 26/01/2024			

## **EMP8: Cattle Bridge**

#### Section A: General Information

4 Marsa	Osttle Dridge	
1. Name	Cattle Bridge	
2. UID	EMP8	
3. Address	Cattle Bridge	
	between Woodhall	
	Crescent and	
	Burnway, Emerson	
1 Destanda	Park RM11 3NZ	
4. Postcode		
5. Grid Ref 6a. Conservation Area	TQ54563 87456 No	
6b. If yes, which CA	INU	
ob. If yes, which CA		
7. Description (Including	g Asset Type)	
Late nineteenth century	v footbridge over Upmin	ster to Romford railway line. Brick construction, London stock
		e, capped with modern, steeply sloped concrete coping stones.
		wer parapet walls. Internal face of walls now painted dark brown.
Tarmacadam footpath s		

## Tarmacadam footpath surface.

8. Age	1840-1913				
Exact date (if known):					
9. Authenticity	A single significant phase with some alterations and/or extensions				
10. Architectural and Artistic Interest					
Limited architectural interest as a utilitarian structure built as part of the railway infrastructure. Likely constructed in stock brick (now painted) with blue engineering coping blocks. Alterations include taller parapet					

wall in centre with modern concrete coping, painting of brickwork and tarmacadam footpath surface. Recognisable as a piece of late nineteenth century infrastructure, but of limited architectural interest.

11. Historic Interest (Including Social and Communal Interest)

Constructed in the early 1890s as part of the Upminster to Romford branch railway line which opened in 1893. Thought to have originally been designed as a cattle bridge to allow livestock to cross the railway line which, when constructed, crossed undeveloped fields in this location. Now used as a footbridge. Historic interest as part of the development of the railways in the nineteenth century and in providing an understanding of the historic landscape and land use prior to the laying out of the surrounding residential development.

12. Group Value

Group value with the other historic structures associated with the Upminster to Romford railway line.

13. Landmark Status / Townscape Value

N/A

14. Archaeological Interest

Some archaeological interest in providing evidence of late nineteenth century infrastructure construction.

15. Overall Condition	Good	
Notes:		
16. Recommended for inclusion		Yes
17. Date of assessment		22/03/2024

# Gooshays

### G1: Forge House

#### **Section A: General Information**

1. Name	Forge House
2. UID	G1
3. Address	Chequers Road, Noak Hill
4. Postcode	RM3 7NA
5. Grid Ref	TQ54415 93776
6a. Conservation Area	No
6b. If yes, which CA	N/A



7. Description (Including Asset Type)

Nineteenth-century two-storey, five-bay house, constructed of red brick with stone details and slate roof. Only one of the original two central stacks with clay pots survives. The main façade has a central door with two sash windows at ground and first floor on each side. All the original timber frame sash windows have been replaced. A two-storey rear extension and lean-to were added at the beginning of the twenty-first century.

Section D - Assessment					
8. Age	1840-1913				
Exact date (if known):					
9. Authenticity	A single sig	nificant phase with some alterations and/or extensions			
10. Architectural and Artis	tic Interest				
Despite the later alterations, the house retains its traditional and vernacular character. This adds to the wealth of historic fabric which is prevalent in the area.					
11. Historic Interest (Inclue	11. Historic Interest (Including Social and Communal Interest)				
The house is identified in historic nineteenth-century maps and the 1919 Auction Map of the Dagnam Park Estate as a Post Office. The site also included Smiths Shop, which was demolished at the end of the twentieth century, and garden. This group of nineteenth-century buildings, including the Forge and Forge Cottage on the opposite side of Chequers Road, are important survivals from a time when Noak Hill was an isolated and self- sufficient community with its own agricultural trades.					
12. Group Value					
The Old Post Office (Forge House) has group value with the Forge and Forge Cottage.					
13. Landmark Status / Townscape Value					
N/A					
14. Archaeological Interest					
The house has some archaeological value as evidence of nineteenth century building techniques and use of materials.					
15. Overall Condition	Good				
Notes:					
16. Recommended for inc	Yes				
17. Date of assessment		24/11/2023			

## **G2: Rosemere and Jasmine Cottages**

#### **Section A: General Information**

2. UID       G2         3. Address       Chequers Road, Noak Hill         4. Postode       RM3 7NA         5. Grid Ref       TQ54334 93794         6a.       Conservation         Area       No         Conservation       No         Carl       N/A         CA       N/A	1. Name	Rosemere and Jasmine Cottage	is in the second s
3. Address       Cheguers Road, Noak Hill         4. Postcode       RM3 7NA         5. Grid Ref       TOS4334 93794         6a.       No         Conservation       Area         Bb. If yes, which CA       NA         CA       NA         Bb. If yes, which CA       NA         CA       NA         CA       NA         CA       NA         CA       CA         Bb. If yes, which CA       NA         CA       CA         Bb. If yes, which CA       NA         CA       CA			
a. Postocode       RM3 7NA         G. Grid Ref       TOS4334 93794         Ga. Conservation       No         Area       No         Bb. If yes, which CA       NA         CA       NA         Ga. If yes, which CA       NA         CA       Secondary CA         Ga. If yes, which CA       NA         CA       Secondary CA         Ga. If yes, which CA       NA         CA       Secondary CA         Ga. If yes, which CA       NA         CA       Secondary CA         Ga. If yes, which CA       NA         CA       Secondary CA         Ga. If yes, which CA       NA         CA       Secondary CA         CA			
S. Grid Ref       TQ54334 93794         Ga.       No         Conservation       No         Bb. If yes, which CA       N/A         Gb. If yes, Which CA       If yes,			
Balance       No         Bb. If yes, which CA       N/A         Bb. If yes, which CA       N/A         Image: An and the set type       Image: An and the set type         Image: An and the set type       Image: An and the set type			
Area       MA         6b. If yes, which CA       NA         Image: Second Se			
6b. If yes, which CA       N/A         Book If yes, which CA       N/A         Image: CA       Image: CA         Ima	Conservation		
CA			
7. Description (Including Asset Type)		N/A	
7. Description (Including Asset Type)			
7. Description (Including Asset Type)			
Dair of late, ninoteenth contury, one and a half storey, brick built actes as with a mask Tuder applied timber	7 Description (Inc	cluding Asset Type)	Collages in Chequers Road, 1976, London Metropolitan Archives
	Pair of late pinete	Juding Asset Type)	av brick built opttages with a mask Tuder epplied timber

Pair of late -nineteenth century, one-and-a-half-storey, brick-built cottages with a mock Tudor applied timber framing over a shallow jetty. Tile roof with two central dormers with shiplap timber frontage and cheeks

surrounding the windows. Prominent central chimney stack and projecting chimney breasts to each gable end. The side elevations have raised diaper brick pattern to the first floor.

Jasmine Cottage (to the northeast) has a prominent modern entrance porch and traditional timber frame casement windows. The rear dormer is fitted with an unsympathetic Juliet balcony.

Rosemere Cottage (to the southwest) has unsympathetic modern uPVC casement windows. The rear range has two dormers of traditional design.

8. Age	1840-1913				
Exact date (if known):					
9. Authenticity	A single sig	gnificant phase with some alterations and/or extensions			
10. Architectural and Artis	tic Interest				
The architectural and artistic interest of this pair of cottages is derived from their attractive symmetry, and their high-quality mock Tudor design and materiality. Together, they make a strong positive contribution to the street scene on Chequers Road and add to the wealth of historic fabric which is prevalent in the area.					
11. Historic Interest (Inclu	ding Social	and Communal Interest)			
No known historic association.					
12. Group Value					
The two cottages have group value with each other.					
13. Landmark Status / To	wnscape Va	lue			
N/A					
14. Archaeological Interest					
The pair have some archause of materials.	aeological va	alue as evidence of the late-nineteenth century building techniques and			
15. Overall Condition	Good				
Notes:					
16. Recommended for inc	clusion	Yes			
17. Date of assessment		24/11/2023			

# G3: The Forge and Forge Cottage

# **Section A: General Information**

1. Name	The Forge and Forge Cottage	
2. UID	G3	
3. Address	Chequers Road, Noak Hill	ŀ
4. Postcode	RM3 7NA	
5. Grid Ref	TQ54356 93826	
6a.	No	
Conservation		
Area		
6b. If yes, which	N/A	P
CA		
		-
		1000
		(**)
		10
		10000
		Little
		1
		1
		1
		64.3
		1
		-
		-
		The For



The Forge and Forge Cottage in Chequers Road, 1981, The Friends of Dagnam Park

7. Description (Including Asset Type)

This nineteenth-century range of buildings comprises a pair of cottages and the attached forge within the leanto extension to the west. The cottages are one-and-a-half storeys with tiled gambrel roof with traditional catslide dormers and central stack. The eastern part of the building appears on the 1840s Tithe and apportionments map, The west extension and the lean-to were added towards the end of the nineteenth century, as along with the rear outbuildings. Two additional dormers to match the existing were added between the end of the twentieth Century and the twenty-first century. The historic timber frame sash and casement windows have been replaced with uPVC casement of traditional design. The cottages were originally rendered. The recently installed timber cladding has concealed the original window details. The entrance to the historic forge has now been blocked.

8. Age	1840-1913	}	
Exact date (if known):			
9. Authenticity	A single significant phase with some alterations and/or extensions		
10. Architectural and Artis	stic Interest		
Despite the recent alterat wealth of historic fabric w		tages retain their traditional and vernacular character. This adds to the alent in the area.	
11. Historic Interest (Inclu	ding Social	and Communal Interest)	
was in use until around th Cottage and the Old Post	The forge, which was initially located on the opposite side of Chequers Road, adjoining the Old Post Office, was in use until around the 1970s. This early group of nineteenth-century buildings, including the Forge, Forge Cottage and the Old Post Office, are important survivals from a time when Noak Hill was an isolated and self-sufficient community with its own agricultural economy.		
12. Group Value			
The Forge, Forge Cottage have group value with the Old Post Office (Forge House).			
	13. Landmark Status / Townscape Value		
N/A			
14. Archaeological Interest			
The cottages have some archaeological value as evidence of nineteenth -century building techniques and use of materials.			
15. Overall Condition	Good		
Notes:			
16. Recommended for inc	clusion	Yes	
17. Date of assessment 24/11/2023			

# G4: Hill Farm House

#### **Section A: General Information**

1. Name	Hill Farm House	
2. UID	G4	and the second se
3. Address	Church Road, Noak Hill,	
	Romford	
4. Postcode	RM4 1LD	addition in the second se
5. Grid Ref	TQ54068 93888	
6a.	No	
Conservation		
Area		
6b. If yes, which	N/A	
CA		
		London Picture Archive
		www.londonpicturearchive.org.at
		Copyring Prohibited You may not make copiestor screen grabe
		or this support without permission.
		Children Chi
		Church Road Noak Hill, Havering: Hill Farmhouse 1972, London
		Metropolitan Archives
7. Description (Inc	cluding Asset Type)	
		nhouse with associated historic farm buildings including the
		e north side of the yard. It is a two-storey double pile
construction with	a one storey lean-to side extension	on and a modern conservatory to the rear. The wall
construction is of	brick with darker brick dressings	and string course. The front slope of the front pile is still
covered with Wes	tmoreland slate laid in diminishin	a courses. The remaining slopes and the rear nile are now

covered with Westmoreland slate laid in diminishing courses. The remaining slopes and the rear pile are now covered with red tiles. Of the original four end stacks, those to the front survive. The rear stacks had been demolished or collapsed by the end of the twentieth century. The main façade comprises three bays with modern windows under cambered arches. The open central pediment bay has a lean-to tiled porch with side entry and central timber sash window, blank window under

cambered arch at first floor and a small oculus in the pediment. Timber sash windows survive to the side elevation.

It is unclear whether the farmhouse is in residential use or whether it is currently unoccupied.

8. Age	Pre-1840		
Exact date (if known):			
9. Authenticity	A single significant phase with some alterations and/or extensions		
10. Architectural and Artistic Interest			
Hill Farm draws its special interest from its high-quality design and materials, with high artistic value. It			
represents the largely rural history of the area before the encroachment of urban development following the			
Second World War and the Compulsory Purchase of the Harold Hill area in 1946.			
11. Historic Interest (Including Social and Communal Interest)			

The historic interest of Hill Farm mostly derives from its association with the Neave Family who owned the Dagnam Estate between the eighteenth and the early twentieth centuries and had a significant role in the local history and the development of Noak Hill. It is likely formed part of North End Farm bought by Sir Thomas Neave in 1824 and was sold at auction with the rest of the estate in 1919.

12. Group Value

The farmhouse is historically and functionally associated with the surrounding farm buildings which formed part of the historic yard. The former farmstead has some group value with the other farms which formed part of the Dagnam Park Estate under the Neave Family, as well as other designated and non-designated heritage assets such as the Bear public house, the Church of St. Thomas, St Thomas School and Manor Farm.

13. Landmark Status / Townscape Value

N/A

14. Archaeological Interest

Notwithstanding the loss of most of the original windows and of two of the chimney stacks, much of the original fabric is understood to survive and this contributes to its intrinsic archaeological interest. 15. Overall Condition Fair

15. Overall Condition Notes:

 16. Recommended for inclusion
 Yes

 17. Date of assessment
 24/11/2023

# G5: Pentowan Farm

# **Section A: General Information**

1. Name	Pentowan Farm	
2. UID	G5	
3. Address	Church Road, Noak Hill, Romford	14 I 196
4. Postcode	RM4 1LD	
5. Grid Ref	TQ54032 94107	
6a.	No	
Conservation		
Area		
6b. If yes, which CA	N/A	
7. Description (Inc	cluding Asset Type)	
		ndered with tile roof and gable-end chimney stacks with

Nineteenth-century two-storey, three-bay farmhouse, rendered with tile roof and gable-end chimney stacks with clay pots. The main façade is dominated by a central modern glass conservatory of traditional design, with timber-frame, two-over-two sash windows. The house has a one-and-a-half-storey rear extension with catslide roof and modern dormer with tiled cheeks. There is also a modern single-storey lean-to rear extension with timber casement windows.

The building is in residential use, the surrounding land is in the same ownership and still in use as a working farm.

8. Age	1840-1913			
Exact date (if known):				
9. Authenticity	A single significant phase with some alterations and/or extensions			
10. Architectural and Artis	stic Interest			
extended and altered, the	oric farmhouse which still sits amongst associated working farm buildings. Although architectural character and original form of the farmhouse are still legible.			
11. Historic Interest (Including Social and Communal Interest)				
The historic interest of Pentowan Farm mostly derives from its association with the Neave Family who owned the Dagnam Estate between the eighteenth and the early-twentieth centuries and had a significant role in the local history and the development of Noak Hill. As a rural farmhouse it is of historic interest as part of the agricultural history of the area.				

# 12. Group Value

The house has some group value with the other farms which formed part of the Dagnam Park Estate under the Neave Family, as well as other designated and non-designated heritage assets such as the Bear public house, the Church of St. Thomas, St Thomas School and Spice Pitts Farm.

13. Landmark Status / Townscape Value

N/A

14. Archaeological Interest			
Surviving original fabric contributes to its intrinsic archaeological interest.			
15. Overall Condition	Good		
Notes:			
16. Recommended for inclusion Yes			
17. Date of assessment 17/11/2023			

# G6: Spice Pits Farm Barn to NE of Farmhouse

# **Section A: General Information**

1. Name	Spice Pits Farm Barn to NE of	f Farmbouse
2. UID	G6	
3. Address	Church Road, Noak Hill	
4. Postcode	RM4 1LD	
5. Grid Ref	TQ53990 93963	
6a.	No	
Conservation		
Area		
6b. If yes, which CA	N/A	
		Econdon Picture Archive Www.tondomynessrearchive.org.ru Copy uge Powlpaide That mage within agene on sweet with the time generation.
		Church Road Noak Hill, Havering: Spice Pits Farm 1972, London
7 Deceription (Inc.		Metropolitan Archives
	cluding Asset Type)	d here with the reaf. Four here with reid strew eress ratio and
		d barn with tile roof. Four bays with mid-stray cross gable and
		a central modern porch to the west. Single-storey addition to ly in use as open stables. The barn has a wagon entrance on
		c highway. Collar and tie-beam roof construction with queen
struts and arched		a nighway. Collar and lie-beam fool construction with queen
struts and arched		

The barn has been converted into residential accommodation but, despite alterations as such the insertion of overly domestic windows, has largely retained the external appearance of an agricultural barn.

8. Age	1840-1913		
Exact date (if known):			
9. Authenticity	A single significant phase with some alterations and/or extensions		
10. Architectural and Artis	stic Interest		
The building is a good example of a vernacular timber-frame barn and is a physical testament to the dominant industry in the area prior to the expansion of London in the late-nineteenth- and twentieth century. Its vernacular character and the use of traditional materials contributes to the rural character of the area.			
11. Historic Interest (Including Social and Communal Interest)			

The historic interest of Spice Pits Farm Barn mostly derives from its association with the Neave Family who owned the Dagnam Estate between the eighteenth and the early twentieth centuries and had a significant role in the local history and the development of Noak Hill. Spice Pits Farm and its outbuilding were added to the estate in 1854. It is of historic interest as part of the historic agricultural economy of the area.

#### 12. Group Value

The barn has a historic and functional relationship with the adjoining Spice Pits Farm. The former farmstead has some group value with the other farms which formed part of the Dagnam Park Estate under the Neave Family, as well as other designated and non-designated heritage assets such as the Bear public house, the Church of St. Thomas, St Thomas School and Manor Farm.

13. Landmark Status / Townscape Value

N/A

14. Archaeological Interest

Despite the alterations resulting from the change of use, the surviving original fabric contributes to its intrinsic archaeological interest.

15. Overall Condition	Good	
Notes:		
16. Recommended for inc	clusion	Yes
17. Date of assessment		24/11/2023

# G7: St Thomas C of E School

#### **Section A: General Information**

1. Name	St Thomas C of E School
2. UID	G7
3. Address	Church Road, Noak Hill, Romford
4. Postcode	RM4 1LD
5. Grid Ref	TQ54141 93861
6a. Conservation Area	No
6b. If yes, which CA	N/A



7. Description (Including Asset Type)

Mid-nineteenth century school building. Two-storey red brick building with yellow stock brick detailing around doors and at corners of building elevations, and red tile roof. Central yellow brick four-centred arch entrance porch to the south elevation. The bases of the existing chimney stacks are likely to be original, however the historic Victorian chimney stacks have now been replaced. The main school building was largely extended between 2012 and 2014 with the addition of a side extension fronting Church Road. The existing prominent pair of modern Dutch gables with slit windows closely echo the historic ones in design, materiality and detailing. The original mullioned windows have been replaced with unsympathetic uPVC units. Victorian roof finials have also been lost.

The school permanently closed in 1977 and has previously been in residential and commercial use. It is now in use as a Radha Krishna Temple.

8. Age	1840-1913	
Exact date (if known):	1848	
9. Authenticity	A single significant phase with significant alterations and/or extensions	
10. Architectural and Artis	tic Interest	
This is a good example of Victorian school architecture which uses high-quality materials and detailing, fenestration and other characterful architectural features such as Dutch gables with slit and bulls eye windows. It is an architecturally distinctive building which has been extensively altered and extended but still retains many original features of architectural and artistic interest.		
11. Historic Interest (Including Social and Communal Interest)		
St. Thomas's Church of England school, Church Road, Noak Hill, was built in 1848 by subscription and government grant for 96 children. The school represents an era of educational improvement in England.		
12. Group Value		
The schoolhouse has group value with the Grade II Listed Church of St Thomas due to their historic and functional relationship as well as their visual relationship in views along Church Road. Both the Church and the School were part of the Dagnam Park Estate and were built under the patronage of the Neave Family.		

13. Landmark Status / Townscape Value			
N/A			
14. Archaeological Interes	st		
Notwithstanding the loss of some original features, most of the original fabric is likely to survive and contributes to the intrinsic archaeological interest of the school building.			
15. Overall Condition	Good		
Notes:			
16. Recommended for inclusion		Yes	
17. Date of assessment		24/11/2023	

# **G8: Maylands Farmhouse**

# **Section A: General Information**

4 . 5 1		
1. Name	Maylands Farmhouse	
2. UID	G8	100 M
3. Address	48 Colchester Rd, Romford	
4. Postcode	RM3 0AZ	
5. Grid Ref	TQ55849 92167	A
6a.	No	
Conservation		
Area		
6b. If yes, which	N/A	
CA		
7 Description (Inc	cluding Asset Type)	

7. Description (Including Asset Type)

The existing building is a mid-nineteenth century double-fronted farmhouse, although the site has earlier origins. It is a two-storey building, with hipped slate roof with axial stacks, and brick pinnacles at each corner and in the centre of the front range. The four windows to the principal elevation are unusually wide and have depressed pointed heads. The two windows to the west elevation are of similar width but with segmental heads. The central doorway has a modern timber porch on a brick plinth and an unsympathetic uPVC conservatory has been added to the principal elevation. Original timber windows have been replaced with unsympathetic uPVC heritage windows with trickle vents.

The main house is now in use as Bed & Breakfast and Events Venue, while the barn to the north has been in use as Golf Club House since the 1930s.

Section B – Assessment		
8. Age	1840-1913	
Exact date (if known):		
9. Authenticity	A single significant phase with some alterations and/or extensions	
10. Architectural and Artistic Interest		
The original building is a simple and attractive farmhouse set amongst surviving farm buildings and retains most of its original features and character. The uPVC conservatory to the front and the replacement uPVC		
windows have adversely impacted the architectural and artistic interest of the property however, overall, the		

building is considered to be of architectural and artistic interest. Interesting details including the brick pinnacles and wide windows contribute to its architectural interest.

11. Historic Interest (Including Social and Communal Interest)

Maylands Farmhouse and its surrounding farm buildings are of local historic interest. The 1840s Tithe map and apportionment show that the farmhouse, its outbuildings and the surrounding land were in the ownership of Sir Thomas Neave, grandson of Richard Neave who purchased Dagnams in 1772. The Neave family occupied high ranking positions in Essex. Richard Neave was appointed as High Sheriff of Essex in 1794 and his son, Thomas, was Steward of the Liberty of Havering-atte-Bower, a magistrate under the charter of the Liberty, and was appointed sheriff of Essex in 1828.

The Estate was sold at auction in 1919 and Maylands Farmhouse was sold to its tenant Mr. G. Gotheridge. At the time of auction, the farmstead is described as below:

Containing : Five Bed Rooms, Bath Room, hot and cold water. Lavatory Basin and W,C, Dinning Room, Drawing Room, Breakfast Room, Kitchen, Larder, Pantry, Cellar and detached Wood and Coal Sheds.

THE FARM BUILDINGS.

Comprising : Two-stall Nag Stable and Harness Room, Cart Horse Stable for Six, with Loft and Lean-to Hen House, Cow Stall accommodation for 44 Cows (including Cow Shed which has been converted by the Tenant into Loose Boxes and which he is under Agreement to return to its original condition if required to do so by an incoming Tenant), Coach House, Granary, large Barn used for Fodder or Mixing Room with Loft over, Lean-to Grain Pit, and Loose Box and large Waggon Lodge, together with Barn and open Sheds in Field No. 183.

A PAIR OF EXCELLENT COTTAGES.

Which each contain Three Bed Rooms, Sitting Room, Larder and Wash House, Wood and Coal Lodges and W. C.

Further information on the history of the site can be found at:

https://www.thefriendsofdagnampark2022.org/manor-farm-quilters.

12. Group Value

Maylands Farmhouse has group value with the surviving farm buildings, all of which formed the historic farmstead. Their significance as a group of farm buildings in their isolated location is still legible within their immediate setting which remains rural in character.

The Farmhouse also has some group value with the other assets comprising the historic Dagnam estate including Bower House, the Bear public house, the Manor of Gooshays, the Church of St. Thomas, the Priory and the school at Noak Hill (also built by the Neave Family in the nineteenth century), Brick Kiln Farm and Spice Pitts Farm.

13. Landmark Status / Townscape Value

N/A

14. Archaeological Interest

The 1777 Chapman and Andre Map of Essex shows that a group of buildings already named as Mayland existed in the location of the existing building and the site may have potential to reveal information about preexisting buildings.

Maylands Farmhouse and its farm buildings are of archaeological interest in providing an understanding of nineteenth-century construction techniques and use of materials.

15. Overall Condition	Good	
Notes:		
16. Recommended for inclusion		Yes
17. Date of assessment		17/11/2023

# **G9: Manor Farm House**

#### **Section A: General Information**

1. Name	Manor Farm House	
2. UID	G9	
3. Address	Noak Hill Road, Noak Hill	
4. Postcode	RM3 7LS	Sector (IN
5. Grid Ref	TQ54052 93371	
6a.	No	Margaret Margaret
Conservation		
Area		
6b. If yes, which	N/A	
CA		
		And the second
7. Description (Inc	luding Asset Type)	

Mid-nineteenth century traditional farmhouse, probably built on the site of an earlier building. Originally built as a two-storey, three-bay building and later extended in the twentieth century, the house was further extended in 2010s concealing the original front elevation. The house is clad with modern weatherboarding under a clay tile roof with three yellow Stock brick chimney stacks.

8. Age	1840-1913	
Exact date (if known):		
9. Authenticity	The asset is of multiple significant phases	
10. Architectural and Artis	tic Interest	
Originally built as a two-storey, three-bay building, the house was later extended in the early twentieth century with the addition of a two-storey rear range and single-storey lean-to. A further lean-to extension to the rear range was added in the second half of the twentieth century. The house was further extended in the 2010s, with the construction of a two-storey front elevation and the two single-storey extensions to each side of the original house. The original main elevation had a jettied rendered first floor which has now been demolished or concealed behind the front extension.		
The building was derelict for a number of years following a fire and it has, recently, been extensively extended and refurbished under permitted development rights. It is clear that the original building was of a good quality vernacular design, and its artistic value is still appreciable. However, the extent and significance of the surviving historic fabric is now unknown. Although heavily altered and largely rebuilt, the traditional form of the house and the use of traditional materials, including weatherboarding and clay tiles, contribute to its architectural interest.		
Further information on the house prior to the fire can be found at: https://www.thefriendsofdagnampark2022.org/manor-farm.		

100 million (100 million)			
-			
· · · · · · · · · · · · · · · · · · ·			
	Manor House, c.2011		
11. Historic Interest (Including Social and Communal Interest)			
,	nostly derives from its association with the Neave Family who owned		
the Dagnam Estate between the eight	eenth and the early-twentieth centuries and had a significant role in		
	of Noak Hill. The farmstead was likely built in the 1840s around the		
	hed. As a rural farmhouse it is of historic interest as part of the		
historic agricultural industry of the area	d.		
12. Group Value The house has some group value with the other farmsteads which formed part of the Dagnam Park Estate			
	her designated and non-designated heritage assets such as the Bear		
	as, St Thomas School and Spice Pitts Farm.		
13. Landmark Status / Townscape Value			
N/A			
14. Archaeological Interest			
	House Farmhouse is limited due to the extent of alteration following fire		
damage. The survival of historic fabric	may be imited.		
15. Overall Condition Good			
Notes:			
16. Recommended for inclusion	Yes		
17. Date of assessment	24/11/2023		

# G10: The Deer's Rest Public House (formerly The Bear Public House)

# **Section A: General Information**

1. Name	The Deer's Rest Public House (1	formerly The Bear Public House)
2. UID	G10	
3. Address	Noak Hill Road, Noak Hill	and the second s
4. Postcode	RM3 7LL	AND
5. Grid Ref	TQ53722 93238	
6a.	No	
Conservation		
Area		
6b. If yes, which CA	N/A	
		Image: Additional and the sector of the se
7 Description (Inc	luding Asset Type)	
		rick with end chimney stacks, two-storey with hipped slate
		of the building is identified by the three four-centred ogee
		at ground floor. The pub was extended in the twentieth
		east. There are later and side extensions. Mid-twentieth
		ne original ground floor openings and modern prominent
timber gable porch	n to the main entrance to the east.	. Timber frame multi-pane sash and casement windows.

8. Age	Pre-1840	
Exact date (if known):		
9. Authenticity	A single significant phase with significant alterations and/or extensions	
10. Architectural and Artistic Interest		
Despite many later additions, the original part of the building and features are of architectural interest as the surviving ogee windows and doors are still clearly legible.		
11. Historic Interest (Including Social and Communal Interest)		
	s been in continued use as a public house and inn since the late -seventeenth of the manor of Gooshays. In 1715 the name was changed from 'The Goat	

House' to 'The Brown Bear', (later "The Bear"). This was, anecdotally, because there used to be a caged bear there. Sir Thomas Neave came into possession of 'The Bear' in 1820. At the time of the 1919 auction of the family estate, the pub comprised the "Bar, Bar Parlour, Tap Room, Four Bed Rooms, Box Room, Sitting Room, Kitchen, Scullery and Detached Wash-house, Lock-up, Coach-house and Store Sheds, Stabling for Four Horses with Chaff Room, Horse Standing, Loose Boxes, Open Shed and Lavatory."

As a purpose-built public house since the mid nineteenth century the building has long-standing communal value as a place where the community can socially interact.

12. Group Value

The historic public house has some group value with the other properties which formed part of the Dagnam Park Estate under the Neave Family, as well as other designated and non-designated heritage assets such as the Church of St. Thomas, St Thomas School and Manor Farm.

13. Landmark Status / Townscape Value

N/A

14. Archaeological Interest

The public house is of seventeenth-century origins and is one of the oldest surviving in Havering. The surviving original fabric contributes to its intrinsic archaeological interest.

15. Overall Condition Good

Notes:

110100.	
16. Recommended for inclusion	Yes
17. Date of assessment	24/11/2023

# G11: The Red House

# **Section A: General Information**

2. UID       G11         3. Address       North Hill Drive, Romford         4. Postcode	1. Name	The Red House	
3. Address       North Hill Drive, Romford         4. Postoode			
4. Postcode       TQ53647 92931         6a.       No         Conservation       Area         6b. If yes, which CA       N/A			
5. Grid Ref       TQ53647 92931         6a.       No         Conservation       Area         6b. If yes, which CA       N/A         CA       N/A			
6a. Conservation Area       No         6b. If yes, which CA       N/A         Figure 1       N/A         Image: 1       Image: 1         Image: 1       Image: 1		TO53647 92931	the Little Constant
CA	6a. Conservation Area	No	
		N/A	
North Hill drive, Havering: The Red House, 1975, London Metropolitan           Archives           7. Description (Including Asset Type)	7 Description (Inc		North Hill drive, Havering: The Red House, 1975, London Metropolitan Archives

Late-nineteenth century former farmhouse, previously known as Harold Hill House, set within Noak Hill Recreation Ground. Two-storey, three-bays of red brick construction with brick string course at first floor, hipped slate roof with wide eaves, with two of the original three chimney stacks surviving. The east elevation, facing Noak Hill Drive, was formerly the main façade, with projecting central bay at ground floor. The original entrance has been converted into a round-headed window. The main entrance is now to the north side, with modern porch. There are replacement uPVC sash windows, with two bricked up windows at first floor. Early twentieth-century one-storey flat roof side extension, red brick with tall parapet above the string course, and bricked up oriel window. Modern flat roof dormers were added as part of the conversion of the house into flats.

Section	В –	Assessment

8. Age	1840-1913	
Exact date (if known):	1875	
9. Authenticity	A single significant phase with some alterations and/or extensions	
10. Architectural and Artistic Interest		

The house is a good example of Victorian architecture with influence of a Georgian proportionate composition and simple brick detailing. It is large and well built, of good-quality design and materiality. It is an important surviving historic building in an area largely dominated by inter-war housing development.

11. Historic Interest (Including Social and Communal Interest)

The Red House, formerly known as Harold Hill House, was originally the farmhouse for Paynes Farm, which operated on this land during the 1800s. It later became the farmhouse for Harold Hill Farm. The farmstead was created by the Neave family after their purchase of the manor of Gooshays in 1829, by merging Payne's Farm and other smallholdings. Following the Compulsory Purchase by the London County Council of Harold Hill in 1946, Harold Hill Farm and its farm buildings were demolished, and the area was developed for residential purpose. The Red House was previously in use as a Working Men's Club, before being divided into flats in the 1990s.

12. Group Value

The former farmstead has some group value with the other farms which formed part of the Dagnam Park Estate under the Neave Family, as well as other designated and non-designated heritage assets such as the Bear public house, the Church of St. Thomas, St Thomas School and Manor Farm.

13. Landmark Status / Townscape Value

N/A

14. Archaeological Interest

The former farmhouse has some archaeological value as evidence of nineteenth century building techniques and use of materials.

15. Overall Condition	Good	
Notes:		
16. Recommended for inclusion		Yes
17 Date of assessment		24/11/2023

# Hacton

# H1: Defence Buildings at Hornchurch Country Park

# Section A: General Information

1. Name	Defence Buildings at Hornchurch Cou	Intry Park
2. UID	H1	
3. Address		
	Hornchurch Country Park	
4. Postcode	RM12 6TS	
5. Grid Ref	Bunker:	
	TQ 53720 84967	
	Pill box:	
	TQ 53658 84176	
6a. Conservation	No	
Area		
6b. If yes, which CA		
7. Description (Including	g Asset Type)	
Air defence structures.	Two bricked-up entrances to an underg	round bunker and a concrete bunker, on the

Air defence structures. I wo bricked-up entrances to an underground bunker and a concrete bunker, on the north side of the Ingrebourne Valley Car Park at Hornchurch Country Park. Further south is a concrete pill box, and south of this there are concrete Tett-Turrets.

8. Age	1914-1947	
Exact date (if known):		
9. Authenticity	A single significant phase and which is largely intact	
10. Architectural and Artis	tic Interest	
Typical air defence related structures of some architectural interest in their functional and utilitarian design. The Tett-Turrets are small concrete structures set partially below ground and designed to provide a protected gun position for a single occupant; they date from the Second World War.		
11. Historic Interest (Including Social and Communal Interest)		
The area has been a strategic point for air defence since the First World War. These structures are of significant local historic interest due to their association with RAF Hornchurch and World War II. The airfield operated during both World Wars, defending London and the southeast of England from German bombers during the Battle of Britain. In later years the airfield accommodated the Flying Aircrew Selection Centre.		
12. Group Value		

These structures share strong group value between them. The RAF buildings at Astra Close, Wood Lane and the Good Intent Public House at South End Road are all associated with the RAF base at Hornchurch also form a group.

13. Landmark Status / To	13. Landmark Status / Townscape Value		
N/A			
14. Archaeological Interes	st		
Some archaeological interest in illustrating the construction and design of wartime defence structures.			
15. Overall Condition	Fair		
Notes:			
16. Recommended for inclusion		Yes	
17. Date of assessment		11/01/2024	

# H2: RAF Hornchurch Heritage Centre

# **Section A: General Information**

1. Name	RAF Hornchurch Heritage Centre	9	
2. UID	H2		
3. Address	119 - 121 Suttons Lane,		
	Hornchurch		
4. Postcode	RM12 6RU		
5. Grid Ref	TQ53760 85323		
6a. Conservation	No		
Area			
6b. If yes, which CA			
		**	
		1	
7. Description (Including	g Asset Type)		
Pair of semi-detached	1930s cottages. Two storeys, brick	construction, plain tile game	orel roofs. Gambrel gable
ends to each side of the	e front elevation, end chimney stac	ks and one central stack, ar	nd two flat roofed dormers
in the centre. Casemen	t windows but all replaced with uP'	VC. Modern ramps with han	drails provide access to
front doors.			

8. Age	1914-1947	,	
Exact date (if known):			
9. Authenticity	A single significant phase with some alterations and/or extensions		
10. Architectural and Artis	stic Interest		
the chimneys, corbelled e	aves to the	gambrel roof and prominent gables. Simple detailing including banding to gable ends and ventilation slot in the centre of the gables. Of architectural vs and the addition of access ramps to the front of both cottages.	
11. Historic Interest (Inclu	ding Social	and Communal Interest)	
Dating to the 1930s, the cottages were originally constructed to house workers at Sutton's Institution (later St George's Hospital, located to the north of the cottages and locally listed). Sutton's Institution was built by Essex County Council in 1936-8 as a home for the elderly, however, the cottages were taken over by the Ministry of Defence in 1939 to accommodate airmen from RAF Hornchurch. After the war the cottages were used by the NHS. Their association with the 1930s hospital and RAF Hornchurch is of historic interest, and their current use as the Heritage Centre for RAF Hornchurch is of social and communal interest.			
12. Group Value			
The cottages have group value with the St George's Hospital building to the north, and the surviving structures relating to RAF Hornchurch.			
13. Landmark Status / Townscape Value			
Some townscape value due to their symmetrical composition fronting Suttons Lane.			
14. Archaeological Interest			
Some archaeological interest as evidence of 1930s construction techniques.			
15. Overall Condition	Good		
Notes:	Notes:		
16. Recommended for inc	clusion	Yes	
17. Date of assessment 22/03/2024			

# H3: St George's Hospital

#### **Section A: General Information**

1. Name	St George's Hospital	
2. UID	H3	
3. Address	Suttons Lane, Hornchurch	
4. Postcode	RM12 6RS	
5. Grid Ref	TQ 53853 85506	
6a. Conservation	No	
Area		
6b. If yes, which CA		
7. Description (Includin	ng Asset Type)	

Large red brick building with plain tiled hipped roof behind a low parapet. Two storeys and nine bays, the end bays project forward and have full height canted bay windows. Constructed in the late 1930s as the Sutton Institution to care for the elderly. All buildings except the former Administration Block have been demolished. The surviving building is currently undergoing a major rebuilding as part of its conversion to residential.

8. Age	1914-1947			
Exact date (if known):	1938			
9. Authenticity	A single significant phase with significant alterations and/or extensions			
10. Architectural and Artis	tic Interest			
		gh currently undergoing residential conversion, is of architectural interest in a pared-back Neo-Georgian style with simple detailing.		
11. Historic Interest (Inclu	ding Social a	and Communal Interest)		
The former St George's Hospital was originally established as an assisted living facility for the elderly by Essex County Council, known as the Sutton Institution. The earlier buildings were constructed between 1935 and 1938 to the designs of John Stuart. The RAF commandeered the building during the war to house its personnel stationed at RAF Hornchurch. Following the National Health Service Act 1946 it became part of the NHS as St George's Hospital. Several buildings have been added to the hospital complex since the 1950s, but it is currently undergoing redevelopment with the main building undergoing conversion to residential. Of social interest due to personal attachments and associations with the hospital.				
12. Group Value				
The surviving buildings share strong group value between them as part of the original Sutton Institution complex.				
13. Landmark Status / Townscape Value				
The main block has landmark status due to its prominent symmetrical facade fronting Suttons Lane, despite being obscured by scaffolding at the time of the assessment.				
14. Archaeological Interest				
Some archaeological interest as evidence of late 1930s construction techniques and hospital design.				
15. Overall Condition	Unknown			
Notes:	Currently undergoing extensive refurbishment and residential conversion.			
16. Recommended for inc	16. Recommended for inclusion Yes			
17. Date of assessment		11/01/2024		

# Harold Wood

# HW1: The Church of St Peter

# **Section A: General Information**

1. Name	The Church of St Peter	
2. UID	HW1	
3. Address	Gubbins Lane, Romford	$\mathbf{A}$
4. Postcode	RM3 0QA	<b>A</b>
5. Grid Ref	TQ54844 90331	
6a.	No	
Conservation		50
Area		
6b. If yes, which		
CA		
		i
		and the second second second second second
		in the
		A Mr. Mr. Miles M.
		THE REAL PROPERTY AND A RE
		E MAN IN TRADUCT AND A DATE
7. Description (In	cluding Asset Type)	
		Crafts gothic style. Vellow brick with stone dressings and

Early twentieth century parish church in in an Arts and Crafts gothic style. Yellow brick with stone dressings and tile roof. Seven bays nave with aisles, asymmetrical cross gables to the south and north and one bay chancel. Square bell and clock tower with dentilled parapet and copper roof topped with fleche attached to the south side of the chancel. Later single-storey flat roof entrance porch extended along the main façade and the base of the tower. Side entrance on the south side of the tower. Aisle windows have two or three cusped lights with stone surround. Large three light tracery chancel window. The south side of the church is partially covered by an early 2000s church hall. The tower is of simple design, with clock to the east elevation and bell chamber windows at the upper level are of two cusped lights.

8. Age	1914-1947	
Exact date (if known):	1939	
9. Authenticity	A single significant phase with some alterations and/or extensions	
10. Architectural and Artistic Interest		
The Church is a fine example of inter-war churches designed by P W Crowe in a simplified gothic revival style.		
Defining features of this style as the tower with battlements and buttresses, the use tracery windows, the tower		
topped by a fleche contribute to the architectural interest of the church.		

#### 11. Historic Interest (Including Social and Communal Interest)

The Church of St Peter was built in 1939 by P W Crowe to replace the first 1871 simple iron building in Church Road which served as the Anglican Church mission for the Village of Harold Wood. By 1936, the population of Harold Wood had risen to over 4000 people and it was formed as a conventional district. The construction of the new church was funded solely on donations. St Peter's Church is one of the many churches built between the two world wars to serve an increasing number of town suburbs, and is representative of the growth and development of Harold Wood in the 1930s.

12. Group Value

N/A

13. Landmark Status / Townscape Value

The church occupies a prominent corner position along Gubbins Lane and its bell tower serves as a landmark for the local community.

14. Archaeological Interest

Some archaeological interest in the historic fabric which provides evidence of early twentieth century construction and materials,

15. Overall Condition Good

Notes:

16. Recommended for inclusion17. Date of assessment

Yes 26/01/2024

# HW2: Barn at Great House

#### **Section A: General Information**

1. Name	Barn at Great House	
2. UID	HW2	
3. Address	Hall Lane, Cranham	
4. Postcode	RM14 1TT	
5. Grid Ref	TQ56289 89978	
6a.	No	
Conservation		
Area		
6b. If yes, which		
CA		the second s
		The second s
		The second s

7. Description (Including Asset Type)

The barn is in private property and not completely accessible, therefore the following description is based on information in the previous local list (2014).

Eighteenth century timber-framed barns of five bays. Central gabled wagon entrance to the west side, collar and tie beams roof trusses with raking Queen posts and joggled bolt purlins. Single storey range, possibly former stables. Brick plinth with timber cladding. Tile roof.

8. Age	Pre-1840		
Exact date (if known):	1802		
9. Authenticity	A single sig	nificant phase with some alterations and/or extensions	
10. Architectural and Artis	stic Interest		
industry and the area was	s largely rura	ultural building, surviving from a time when agriculture was the dominant I. Despite the numerous alterations, it is of architectural interest as a large viving historic fabric is of interest	
11. Historic Interest (Inclu	ding Social a	and Communal Interest)	
Greathouse was built on the site of a former manor house which was taken down and replaced in 1802 with the existing building. In 1842 the farmhouse included was 86 aces and included the barns to the East of the site. The farmstead was owned by Thomas Helme, Director of the Romford brewers, Ind, Coope & Company. Since 1902 the farmstead was inhabited by the renowned artist Edna Clark who converted part of a barn as a studio The dilapidated house was then extensively renovated, before being offered for sale in 1986.			
12. Group Value			
The House and Barn share group value as part of the historic farmstead.			
13. Landmark Status / Townscape Value			
14. Archaeological Interes	14. Archaeological Interest		
Any surviving historic fabric contributes to its intrinsic archaeological interest. The extent of surviving historic			
fabric is however unknown.			
15. Overall Condition Good			
Notes:	Notes:		
16. Recommended for inc	clusion	Yes	
17. Date of assessment		26/01/2024	

# HW3: Great House

#### **Section A: General Information**

1. Name	Great House
2. UID	HW3
3. Address	Hall Lane, Cranham
4. Postcode	RM14 1TT
5. Grid Ref	TQ56223 89942
6a.	No No
Conservation	
Area	
6b. If yes, which	
CA	
7. Description (Inc	luding Asset Type)

Eighteenth century house with numerous later additions and extensions. Irregular plan and elevation. The original building appears to have been 'L' shaped, with central door on the longest front giving access to the stair. Red brick construction with replacement hipped tile roof and prominent brick chimney stacks. Existing front door has heavy early eighteenth century hood. Interior much altered, with some imported eighteenth century fittings. Replacement uPVC casement windows.

8. Age	Pre-1840		
Exact date (if known):	1802		
9. Authenticity	The asset is of multiple significant phases		
10. Architectural and Artis	stic Interest		
	Despite the	set back and isolated from the road and neighbouring dwellings within its numerous alterations, it is of architectural interest as a large historic abric is of interest	
11. Historic Interest (Inclu	ding Social a	and Communal Interest)	
existing building. In 1842 The farmstead was owne 1902 the farmstead was i	the farmhou d by Thomas nhabited by	former manor house which was taken down and replaced in 1802 with the se included was 86 aces and included the barns to the East of the site. s Helme, Director of the Romford brewers, Ind, Coope & Company. Since the renowned artist Edna Clark who converted part of a barn as a studio nsively renovated, before being offered for sale in 1986.	
12. Group Value			
The House and Barn sha	re group valu	ue as part of the historic farmstead.	
13. Landmark Status / Townscape Value			
14. Archaeological Interes	st		
Any surviving historic fabric contributes to its intrinsic archaeological interest. There is potential for remaining of			
the eighteenth-century buildings within the site illustrated on the 1777 Map of Essex by Chapman and Andre.			
15. Overall Condition	15. Overall Condition Good		
Notes:			
16. Recommended for inc	clusion	Yes	
17. Date of assessment 26/01/2024			

# HW4: Harold Court

# **Section A: General Information**

1. Name	Harold Court	
2. UID	HW4	
3. Address	Harold Court Road, Harold	
	Wood	
4. Postcode	RM3 0LA	
5. Grid Ref	TQ55965 91106	
6a.	No	
Conservation		
Area		
6b. If yes, which		
CA		
7 Description (Inc	cluding Asset Type)	

# 7. Description (Including Asset Type)

A substantial house built circa 1868 for W R Preston on the site of the former Good House Farm, possibly incorporating part of the earlier building. Three storeys seven bays soft brick construction with brick quoins. Narrow projecting central bay with open pediment. Main entrance flanked by narrow windows at ground floor, three mock sash windows with gauged brick arches and pediment at first floor, triple semi-circular headed window at top floor. Other bays have rectangular sashes with gauged brick at all level. Double pile tile roof with projecting bold brick cornice. Four chimney stacks. The rear elevation is of similar design, but the central bay does not project, and has sash windows with flat heads. Three storey brick extension to the north containing the lavatory tower. Single storey side extension to the south. Extensive outbuildings.

8. Age	1840-1913
Exact date (if known):	1868
9. Authenticity	A single significant phase with some alterations and/or extensions
10. Architectural and Artis	tic Interest
0	antial Victorian house with clear influence of Georgian proportionate composition. The detailing contribute to its architectural interest. The building retains its original original features.
11. Historic Interest (Inclu	ding Social and Communal Interest)
country home for W.R Pre went bankrupt in 1881, the until the construction of St lunatic asylum until 1918	I important roles in the history of the Harold Wood area. Harold Court was built as a eston, however it changed use a number of times over the last decades. After Preston e mansion was turned into a children's home for the Shoreditch Board of Guardians t Leonard's Cottage Homes in Hornchurch in 1889. It was then converted into a when it became the county's tuberculosis sanatorium, and in the 1950s it became to 1963 it housed a branch of Brentwood College of Education before being closed. rted to flats.
12. Group Value	
N/A	
13. Landmark Status / To	wnscape Value
Some landmark status du	e to its scale and prominent façade.
14. Archaeological Interes	st

Any surviving historic fabric contributes to its intrinsic archaeological interest. There is potential for remaining of			
the eighteenth-century bu	the eighteenth-century buildings within the site illustrated on the 1777 Map of Essex by Chapman and Andre.		
15. Overall Condition	Good		
Notes:			
16. Recommended for inclusion Yes		Yes	
17. Date of assessment		26/01/2024	

# HW5: 121 Shepherds Hill

# **Section A: General Information**

1. Name	121 Shepherds Hill	
2. UID	HW5	
3. Address	121 Shepherds Hill, Romford	
4. Postcode	RM3 0NP	
5. Grid Ref	TQ55748 90398	
6a.	No	
Conservation		
Area		
6b. If yes, which		
CA		
7 Deceription (Inc		
7. Description (Inc	luding Asset Type)	

Nineteenth century Victorian cottage of two storeys and three bays. Yellow brick construction with red brick details. Main entrance within prominent modern porch in the central bay. UPVC sash windows at ground and first floor. Hipped tile roof with terracotta ridge tiles and dentilled cornice. The building has been recently refurbished and re-roofed. The external render was removed, original windows replaced and features as the chimney stacks and finials removed.

8. Age	1840-1913			
Exact date (if known):				
9. Authenticity	A single sign	A single significant phase with some alterations and/or extensions		
10. Architectural and Artis	tic Interest			
a generous garden. Desp	ite the recent	ictorian home of simple and vernacular design and materials, set within alterations and the loss of some original features, the cottage is still of tributes to the street scene dominated by post-war suburban		
11. Historic Interest (Inclu				
		m a time when this area was largely rural, populated by dispersed family		
complexes and rural busin	lesses.			
12. Group Value				
N/A				
13. Landmark Status / To	wnscape Valu	Je		
Of townscape value due t				
14. Archaeological Interes	st			
Any surviving historic fabr	ic contributes	to its intrinsic archaeological interest.		
15. Overall Condition Good				
Notes:	l			
16. Recommended for inc	lusion	Yes		
17. Date of assessment 26/01/2024				

# HW6: Ivy Lodge Farm

#### **Section A: General Information**

1. Name	Ivy Lodge Farm	
2. UID	HW6	44
3. Address	Shepherds Hill, Romford	
4. Postcode	RM3 0NR	
5. Grid Ref	TQ56062 90482	
6a.	No	The second secon
Conservation		
Area		
6b. If yes, which		
CA		
		Oberdendie Lijk Lleverien besterden Franz 4075 Levelen Metroneliten
		Shepherd's Hill, Havering: Ivy Lodge Farm, 1975, London Metropolitan
		Archives.

7. Description (Including Asset Type)

No Access, only visible from distance. Information below is extracted from information in the previous local list (2014) and also observation from distance.

Eighteenth century farmhouse, two storeys and three bays in red brick construction. Central door with recessed panelled soffits, hood supported on shaped brackets, flanked by bay windows with simple label mouldings on each side. Brick string course above ground floor windows. Three modern casement windows at first floor. Hipped tile roof behind modern brick parapet, cat slide over the rear extension. Three end brick chimney stacks. The parapet and roof are likely of later construction.

8. Age	Pre-1840		
Exact date (if known):			
9. Authenticity	A single sig	nificant phase with some alterations and/or extensions	
10. Architectural and Artis	stic Interest		
architectural interest deriv	ves by its arcl	cular farmhouse and well built, using good design and materials. Its nitectural form and the simple brick detailing and remains an important gely dominated by inter-war housing development.	
11. Historic Interest (Inclu	ding Social a	nd Communal Interest)	
	2	d in the early eighteenth century along the east side of Gaynes Common ts the rural agrarian history of Upminster in the eighteenth-nineteenth	
12. Group Value			
13. Landmark Status / To	wnscape Val	ue	
	1		
14. Archaeological Interes	st		
Any surviving historic fabr	ic contributes	s to its intrinsic archaeological interest.	
15. Overall Condition	Good		
Notes:	Notes:		
16. Recommended for inc	clusion	Yes	
17. Date of assessment		26/01/2024	

# HW7: 4 and 5 Grays Cottages

# **Section A: General Information**

4. Ma	4 15 0	
1. Name	4 and 5 Grays Cottages	
2. UID	HW7	
3. Address	Tomkyns Lane, Upminster	
4. Postcode	RM14 1TP	and the
5. Grid Ref	TQ56934 89276	A LAND A CARD
6a.	No	
Conservation		
Area	NR DECEMBER OF THE	THE OWNER WITH
6b. If yes, which		
CA		and the second s
		A MARINAN SA
	- Linke	A CONTRACT
		A JE
	The second se	and the set
		A LOW STREET
		and a state
		Same Sale
		THE LEASE
		The second second
		ALC: NO DEPOS
		A BINAN
	State and a second seco	A longer things the
		T 10 41
		NAME AND ADDRESS OF
	'IIII'	
		a second and the second
		A Print Print Party Party
		The states
	4-5 Tomkyns Lane Upminster, Havering: G	iray's Cottages, 1976.
	London Metropolitan Arch	
7. Description (Inc	ncluding Asset Type)	
	eteenth century farmer cottages, single storey, rendered with hipped slate roof	with central brick

Pair of early nineteenth century farmer cottages, single storey, rendered with hipped slate roof with central brick chimney stack. Originally three bays each with central door behind simple timber canopy. Rear extensions to both cottages. No 5 has been extended to the north and a prominent modern porch added. Windows are all modern uPVC replacement.

8. Age	Pre-1840
Exact date (if known):	

9. Authenticity	A single sig	nificant phase with some alterations and/or extensions	
· · · · · · · · · · · · · · · · · · ·	10. Architectural and Artistic Interest		
An unusual pair of rural fa	rmers cottag	e with well proportioned form and vernacular details. Their traditional, e a high historic and aesthetic value.	
11. Historic Interest (Inclu-	ding Social a	nd Communal Interest)	
8		eighteenth century or earlier Emery's Farm. It represents the rural hteenth-nineteenth century.	
12. Group Value			
N/A			
13. Landmark Status / Tor	wnscape Val	ue	
N/A			
14. Archaeological Interes	st		
Any surviving historic fabr	ic contributes	s to its intrinsic archaeological interest.	
15. Overall Condition	Good		
Notes:			
16. Recommended for inc	lusion	Yes	
17. Date of assessment		26/01/2024	

# HW8: Little Tomkyns

#### **Section A: General Information**

2. UID       HW8         3. Address       Tomkyns Lane, Upminster         4. Postcode       RM14 1TP         5. Grid Ref       TQ56785 89478         6a.       No         Conservation       Area         6b. If yes, which CA       Image: Conservation Canadian and the conservation Area         6b. If yes, which CA       Image: Conservation Canadian and the conservation Area         6b. If yes, which CA       Image: Conservation Canadian and the conservation Area         6b. If yes, which CA       Image: Conservation Canadian and the conservation Area         6b. If yes, which CA       Image: Conservation Canadian and the conservation Area         7. Description (Including Asset Type)       Image: Conservation Area	1. Name	Little Tomkyns	
4. Postcode       RM14 1TP         5. Grid Ref       TQ56785 89478         Ga.       No         Conservation       Area         6b. If yes, which CA       Image: Conservation of the second of the seco			
4. Postcode       RM14 1TP         5. Grid Ref       TQ56785 89478         6a.       No         Conservation       Area         6b. If yes, which CA       Image: Conservation of the second of the seco	3. Address	Tomkyns Lane, Upminster	
6a. Conservation Area       No         6b. If yes, which CA       Image: Conservation of the second of the se			And
Conservation Area       Image: Conservation (CA)         6b. If yes, which CA       Image: Conservation (CA)         Image: Conservation (CA)       Image: Conservation (CA)         Image: Conservation (CA) <t< td=""><td>5. Grid Ref</td><td>TQ56785 89478</td><td></td></t<>	5. Grid Ref	TQ56785 89478	
Area       Image: Marcine Schule	6a.	No	
6b. If yes, which CA       Image: CA         6b. If yes, which CA       Image: CA         7. Description (Including Asset Type)	Conservation		
CA			
7. Description (Including Asset Type)			
7. Description (Including Asset Type)	CA		
7. Description (Including Asset Type)			
7. Description (Including Asset Type)			
7. Description (Including Asset Type)			
7. Description (Including Asset Type)			
7. Description (Including Asset Type)			
7. Description (Including Asset Type)			
7. Description (Including Asset Type)			
7. Description (Including Asset Type)			waith Prenace Archive
7. Description (Including Asset Type)			
7. Description (Including Asset Type)			
7. Description (Including Asset Type)			- Part
7. Description (Including Asset Type)			
7. Description (Including Asset Type)			A REAL PROPERTY OF
7. Description (Including Asset Type)			
7. Description (Including Asset Type)			
7. Description (Including Asset Type)			00
7. Description (Including Asset Type)			Tomkyns Lane Upminster, Havering: Little Tomkins, 1976, London
			Metropolitan Archives.
	7 Description (Inc		
Early twentieth century house, one and a half storey, roughcast rendered elevations with gabled tile roof.			roughpact rendered elevations with gabled tile reaf

Early twentieth century house, one and a half storey, roughcast rendered elevations with gabled tile roof. Asymmetrical plan and elevations. Open veranda at ground floor. Horizontal casement windows at ground floor and within the gables. Prominent brick chimney stacks.

8. Age	1840-1913		
Exact date (if known):			
9. Authenticity	A single significant phase with some alterations and/or extensions		
10. Architectural and Artis			
arranged façade and roof	cample of vernacular building with clear Arts and Crafts influence. The asymmetrically scape, the variety of features as the front open veranda, the prominent gables and the bute to its architectural interest.		
11. Historic Interest (Inclu	ding Social and Communal Interest)		
Some historic interest in il	llustrating the early twentieth century development of the area.		
12. Group Value			
13. Landmark Status / To	wnscape Value		

14. Archaeological Interes	st	
Some archaeological inte materials.	rest in its his	toric fabric as evidence of early twentieth century construction and
15. Overall Condition	Good	
Notes:		
16. Recommended for inclusion		Yes
17. Date of assessment		26/01/2024

# HW9: Great Readings Barn

# **Section A: General Information**

1. Name	Great Readings Barn	
2. UID	HW9	and the l
3. Address	Warley Road, Upminster	A Providence of the second sec
4. Postcode	RM14 1TR	
5. Grid Ref	TQ56883 90229	
6a.	No	
Conservation		
Area		
6b. If yes, which		
CA		
		and the second
7 Description (Inc	cluding Asset Type)	

7. Description (Including Asset Type)

No Access, only visible from distance. Information below is extracted from information in the previous local list (2014).

Weatherboarded barn with pantile roof. Main entrance in projecting gable on front elevation. Smaller extension on northern flank with pitched dormer in roof. Shallow pitched single storey extension to rear, weatherboarded.

8. Age	Pre-1840	
Exact date (if known):		
9. Authenticity	A single sig	nificant phase with some alterations and/or extensions
10. Architectural and Artis	stic Interest	
This barn is valuable as a older dwelling or farm on		f simple vernacular construction, and as a building surviving from an
11. Historic Interest (Inclu	ding Social a	and Communal Interest)
_	_	cture of the eighteenth century Great Readings Farmstead, located to the of local historic value, representing the historic local agricultural economy
12. Group Value		
13. Landmark Status / To	wnscape Va	lue
	•	
14. Archaeological Interes	st	
0		surviving historic fabric as evidence of potentially eighteenth century or
15. Overall Condition	Good	
Notes:		
16. Recommended for inc	clusion	Yes
17. Date of assessment	17. Date of assessment 26/01/2024	

# Havering-atte-Bower

# HAB1: Bower Farmhouse and Outbuildings

# **Section A: General Information**

1. Name	Bower Farmhouse and Outbuildings	
2. UID	HAB1	
3. Address	Bower Farm Road,	
J. Address	Havering-atte-Bower	
4. Postcode	RM4 1QR	
5. Grid Ref	TQ50252 93457	
6a.	No	
Conservation		
Area		
6b. If yes, which		South States
CA		
0,11		
		And the second se
		B
	State Barrier	
	and the second se	1 Bas
		A CONTRACTOR OF A CONTRACTOR O
		S- 35 C
7. Description (Inc	ncluding Asset Type)	
	century farmhouse and outbuildings. The main house has a 'T' n	lan with small wings. It is two

Mid nineteenth century farmhouse and outbuildings. The main house has a 'T' plan with small wings. It is two storeys and of brick construction with tiled roof. Ground floor bay windows on each elevation. All windows have cambered heads and gauged brick arches with brick arch in alternated colours red and white. Brick string course above first floor. Single storey wing to the north with similar materials and details.

The farmstead includes an extensive range of outbuildings of similar date and style, comprising three parallel ranges, with stable block along the south side, traditional barn and a small two storey, farmworker's cottage with sash windows, and pitched tiled roofs.

	8. Age	1840-1913
--	--------	-----------

9. Authenticity				
o. / tothoritority	A single significant phase with some alterations and/or extensions			
10. Architectural and Artis	tic Interest			
		e a good example of nineteenth century model farmstead. All buildings		
		nating colours, around windows and over doorways. The farmhouse		
		a particularly attractive feature.		
11. Historic Interest (Inclue	ding Social a	nd Communal Interest)		
	0	ere built in 1850s for David McIntosh of Havering Park and are almost		
		he farmstead buildings are some of the few surviving buildings of the		
		s at Havering Park, and are illustrative of a period of history when		
Havering was home to lar	ge country re	streats and estates.		
12. Group Value				
Bower Farmhouse, outbuildings and farmworker's cottage form an interesting group of buildings which retain				
their isolated character within the surrounding countryside. They also form a wider group with other surviving				
buildings once forming part of Havering Park.				
13. Landmark Status / Townscape Value				
N/A				
14. Archaeological Interest				
Surviving original fabric contributes to its intrinsic archaeological interest.				
15. Overall Condition	Fair			
Notes:	lotes:			
16. Recommended for inclusion Yes				
17. Date of assessment 08/12/2023				

# HAB2: Fairlight

## Section A: General Information

1. Name	Fairlight	
2. UID	HABZ	
3. Address	Bower Farm Road, Havering- atte-Bower	
4. Postcode	RM4 1QR	
5. Grid Ref	TQ51161 93193	A CRASS
6a. Conservation Area	Yes	A HERE
6b. If yes, which CA	Havering-Atte-Bower	
		Dislect Network     Network Net       Network Net Net      Network Net Net       Network Net Net
		Fairlight and Fairlight Cottage, 1935, Freda Rhodes Collection, Havering Libraries
7. Description (Inc	cluding Asset Type)	

Early nineteenth century house. Originally two storeys, three bays with two storey side extension to the south and lean-to to the front. The lean-to has now been replaced with a prominent late twentieth century, two storey addition which obstructs views of Fairlight from Bower Farm Road. Rendered main elevation with central door with modern porch which replaced the original canopy. Replacement uPVC sash windows. Hipped slate roof with wide eaves supported by brackets. Brick end stacks. Adjoining Fairlight Cottage to the east is likely to be of late nineteenth or early twentieth century construction and is thought to have been used as a 'pantry'. It is two storeys and rendered with red tile roof. The front gable has decorative barge board and is fitted with a canopy containing the bell which was rung to call the farm workers. Prominent central chimney stack with tall clay pots.

8. Age	Pre-1840			
Exact date (if known):				
9. Authenticity	. Authenticity A single significant phase with significant alterations and/or extensions			
10. Architectural and Artistic Interest				

The historic core of the house has an attractive symmetrical façade. Many original features have been replaced since the previous assessment, including the roof covering and sash and casement windows, however the house still retains its original character. It forms an interesting composition with the adjoining cottage.

11. Historic Interest (Including Social and Communal Interest)

The current house is nineteenth century in date but it occupies the site of one of the oldest surviving buildings in Havering-atte-Bower. According to local historian Sylvia Bates, it was reputedly constructed for Henry VIII's Farm Bailiff.<sup>7</sup>.

12. Group Value

N/A

13. Landmark Status / Townscape Value

The house occupies a prominent position on Bower Farm Road due to the topography of the site, and visually marks the boundary of the historic core of Havering-atte-Bower when approaching from Bower Farm.

14. Archaeological Interest

The house and cottage have been heavily altered and extended, however due to their age, they are intrinsically of local archaeological interest in permitting an understanding of early nineteenth century construction techniques and use of materials.

15. Overall Condition Good

Notes:

 Notes:

 16. Recommended for inclusion

 Yes

 17. Date of assessment

 08/12/2023

<sup>&</sup>lt;sup>7</sup> Silvia Bates, A Compilation of the History of Havering-atte-Bower

# HAB3: Brickfield Cottage

## **Section A: General Information**

1. Name	Brickfield Cottage	
2. UID	HAB3	
3. Address	Broxhill Road, Havering-atte-	
	Bower	
4. Postcode	RM4 1QJ	
5. Grid Ref	TQ52553 93117	
6a.	No	
Conservation		
Area		
6b. If yes, which	N/A	
CA		



7. Description (Including Asset Type)

Late-eighteenth or early-nineteenth centurycottage, originally a pair. The southern block built in 1980s using identical materials and features. Two-storey, timber-framed with hipped pantile roof with axial stack, and rear extension with cat slide roof. Weatherboarding to upper floor and render to ground floor. The two bay windows at ground floor of the front elevation were removed in 2014 and replaced with traditional sash windows. There are casement windows to the first floor. The bay window to the 1980s extension has been retained. Windows are all later replacements, although they are of a sympathetic design. Main entrance through door at side in the modern extension.

8. Age	Pre-1840			
Exact date (if known):				
9. Authenticity	A single significant phase with some alterations and/or extensions			
10. Architectural and Artis	stic Interest			
Brickfield Cottage is a good example of a nineteenth-century workers cottage which is illustrative of the scale, form and materiality of traditional vernacular cottages. Despite later additions and alterations, the historic character remains legible. The house is a fine example of vernacular architecture which contributes to the rural character of Broxhill Road, particularly on the approach to the Havering-atte-Bower Conservation Area				
11. Historic Interest (Inclu	Iding Social and Communal Interest)			
The cottages were likely b	ouilt for the workers of the local brick fields used for excavating clay to make bricks			
and roof tiles. Its name is also resonant of past industry in the area.				
12. Group Value				
13. Landmark Status / Townscape Value				
N/A	N/A			
14. Archaeological Interest				
Brickfield Cottage has some archaeological interest in its fabric which provides evidence of early nineteenth-				
century building techniques and use of materials.				
15. Overall Condition	Overall Condition Good			
Notes:	Notes:			
16. Recommended for inclusion Yes				
17. Date of assessment	24/11/2023			

# HAB4: Fernside

#### **Section A: General Information**

1. Name	Fernside	
2. UID	HAB4	
3. Address	Broxhill Road, Havering-atte-Bower	
4. Postcode	RM4 1QJ	
5. Grid Ref	TQ51809 93015	
6a.	No	
Conservation		
Area		
6b. If yes,	N/A	
which CA		
		All and a start and a start of the start of
7. Description (I	Including Asset Type)	

This is a High Victorian villa set within a large plot and concealed from direct view from Broxhill Road. It is a two-storey villa constructed of buff brick with red brick dressings and steeply pitched slate roofs with lead flashings and valleys. Open sprocketed eaves with exposed painted rafters and decorative timber bargeboards. It is asymmetrical on plan and in elevation. The existing five tall chimney stacks are also of buff bricks with red brick bandings to match the elevations. The main elevation is dominated by a prominent chimney stack to the front gable with windows at ground and first floor and a timber entrance porch. Timber vertical sliding sash windows with sash horns under segmental or semi-circular heads. The rear elevation has two prominent single-storey bay windows with flat lead roof at ground floor and circular window to the main gable. Modern side and rear one-storey flat roof rendered extension.

Section B – Assessment				
8. Age	1840-1913			
Exact date (if known):				
9. Authenticity	A single sig	nificant phase with some alterations and/or extensions		
10. Architectural and Artis	tic Interest			
Fernside is an important historic building surviving from the nineteenth century. It is a generously sized house of high-quality design and materiality, which is representative of the eclectic high Victorian architectural style, with asymmetrical plan and elevations, the use of polychrome finishes, a variety of textures and gothic details. Although not directly visible from the street scene, the survival of this large and verdant plot enhances the rural, vernacular, and high-quality character of the area.				
11. Historic Interest (Inclu	ding Social a	and Communal Interest)		
Fernside was the home of Havering-atte-Bower' in 1		an Revd. Harold Smith who published 'A History of the Parish of		
12. Group Value				
N/A				
13. Landmark Status / Townscape Value				
N/A				
14. Archaeological Interest				
Fernside has some archaeological interest in its fabric which provides evidence of nineteenth century building techniques and use of materials.				
15. Overall Condition	Good			
Notes:	Notes:			
16. Recommended for inclusion Yes				
17. Date of assessment		24/11/2023		

# HAB5: South Lodge

#### **Section A: General Information**

1. Name	South Lodge	
2. UID	HAB5	
3. Address	Broxhill Road, Havering-atte-	
	Bower	N2+
4. Postcode		
5. Grid Ref	TQ52532 93169	
6a.	No	
Conservation		
Area		and the state of t
6b. If yes, which	N/A	
CA		
Z Deceriation (las	ludie e. As set Trues)	
7. Description (Inc	cluding Asset Type)	

South Lodge is the mid-nineteenth-century lodge cottage to Pyrgo Park. The lodge is T-shape on plan, with gable ends to the south and west elevations overlooking the access to the park and the former main house. One-and-a-half-storey, yellow Stock brick with red brick voussoir over windows. Tiled roof with fish scale red tiles and projecting eaves, ornamental barge boards, finials and pendants. It has two central chimney stacks. The casement windows have original glazing bars and are set within stone reveals. The west gable end has an oriel window at ground floor.

0. Auge       Iote 1510         9. Authenticity       A single significant phase with some alterations and/or extensions         10. Architectural and Artistic Interest       South Lodge is a good example of a nineteenth-century lodge cottage, with distinctive features which are illustrative of the architectural style of the period. The overall form and detailing are of architectural and artistic interest.         11. Historic Interest (Including Social and Communal Interest)       South Lodge was originally the gatehouse for the southern boundary of the Pyrgo Estate. The site of the early Pyrgo House is of medieval origin and in 1541 it became a royal residence for King Henry VIII's daughters, close to the royal palace of Havering in the liberty of Havering-atte-Bower. Pyrgo Palace was demolished around 1814 and in 1852 a new house was built for the new owner, Robert Field. The design of this house and the surrounding landscape is attributed to architects Thomas Allason and Anthony Salvin.         The South and North Lodges were probably built at the same time; however, it is unknown whether the design of North Lodge can also be attributed to Allason and Salvin. The main house was demolished in the late 1930s, leaving just the late-nineteenth century stable-block, north and south lodges and the gardens. South Lodge is therefore of historic interest as an important surviving element of the Pyrgo Estate.         13. Landmark Status / Townscape Value       The south and North Lodges share group value.         14. Archaeological Interest       South Lodge has some archaeological value as evidence of nineteenth century building techniques and use of materials.         15. Overall Condition       Good         Notes: <th>8. Age</th> <th>1840-1913</th> <th></th>	8. Age	1840-1913			
9. Authenticity       A single significant phase with some alterations and/or extensions         10. Architectural and Artistic Interest         South Lodge is a good example of a nineteenth-century lodge cottage, with distinctive features which are illustrative of the architectural style of the period. The overall form and detailing are of architectural and artistic interest.         11. Historic Interest (Including Social and Communal Interest)         South Lodge was originally the gatehouse for the southern boundary of the Pyrgo Estate. The site of the early Pyrgo House is of medieval origin and in 1541 it became a royal residence for King Henry VIII's daughters, close to the royal palace of Havering in the liberty of Havering-atte-Bower. Pyrgo Palace was demolished around 1814 and in 1852 a new house was built for the new owner, Robert Field. The design of this house and the surrounding landscape is attributed to architects Thomas Allason and Anthony Salvin.         The South and North Lodges were probably built at the same time; however, it is unknown whether the design of North Lodge can also be attributed to Allason and Salvin. The main house was demolished in the late 1930s, leaving just the late-nineteenth century stable-block, north and south lodges and the gardens. South Lodge is therefore of historic interest as an important surviving element of the Pyrgo Estate.         12. Group Value         The South and North Lodges share group value.         13. Landmark Status / Townscape Value         The South and North Lodges share group value.         14. Archaeological Interest         South Lodge has some archaeological value as evidence of nineteenth century building techniques and	0				
10. Architectural and Artistic Interest         South Lodge is a good example of a nineteenth-century lodge cottage, with distinctive features which are illustrative of the architectural style of the period. The overall form and detailing are of architectural and artistic interest.         11. Historic Interest (Including Social and Communal Interest)         South Lodge was originally the gatehouse for the southern boundary of the Pyrgo Estate. The site of the early Pyrgo House is of medieval origin and in 1541 it became a royal residence for King Henry VIII's daughters, close to the royal palace of Havering in the liberty of Havering-atte-Bower. Pyrgo Palace was demolished around 1814 and in 1852 a new house was built for the new owner, Robert Field. The design of this house and the surrounding landscape is attributed to architects Thomas Allason and Anthony Salvin.         The South And North Lodges were probably built at the same time; however, it is unknown whether the design of North Lodge can also be attributed to Allason and Salvin. The main house was demolished in the late 1930s, leaving just the late-nineteenth century stable-block, north and south lodges and the gardens. South Lodge is therefore of historic interest as an important surviving element of the Pyrgo Estate.         12. Group Value       The South and North Lodges share group value.         13. Landmark Status / Townscape Value       The building makes a positive contribution to the streetscene.         14. Archaeological Interest       South Lodge has some archaeological value as evidence of nineteenth century building techniques and use of materials.         15. Overall Condition       Good         Notes:       16. Recommended for i		A single significant phase with some alterations and/or extensions			
South Lodge is a good example of a nineteenth-century lodge cottage, with distinctive features which are illustrative of the architectural style of the period. The overall form and detailing are of architectural and artistic interest.         11. Historic Interest (Including Social and Communal Interest)         South Lodge was originally the gatehouse for the southern boundary of the Pyrgo Estate. The site of the early Pyrgo House is of medieval origin and in 1541 it became a royal residence for King Henry VIII's daughters, close to the royal palace of Havering in the liberty of Havering-atte-Bower. Pyrgo Palace was demolished around 1814 and in 1852 a new house was built for the new owner, Robert Field. The design of this house and the surrounding landscape is attributed to architects Thomas Allason and Anthony Salvin.         The South and North Lodges were probably built at the same time; however, it is unknown whether the design of North Lodge can also be attributed to Allason and Salvin. The main house was demolished in the late 1930s, leaving just the late-nineteenth century stable-block, north and south lodges and the gardens. South Lodge is therefore of historic interest as an important surviving element of the Pyrgo Estate.         12. Group Value       The South and North Lodges share group value.         13. Landmark Status / Townscape Value       The building makes a positive contribution to the streetscene.         14. Archaeological Interest       South Lodge has some archaeological value as evidence of nineteenth century building techniques and use of materials.         15. Overall Condition       Good         Notes:       Yes		0 0			
illustrative of the architectural style of the period. The overall form and detailing are of architectural and artistic interest.         11. Historic Interest (Including Social and Communal Interest)         South Lodge was originally the gatehouse for the southern boundary of the Pyrgo Estate. The site of the early Pyrgo House is of medieval origin and in 1541 it became a royal residence for King Henry VIII's daughters, close to the royal palace of Havering in the liberty of Havering-atte-Bower. Pyrgo Palace was demolished around 1814 and in 1852 a new house was built for the new owner, Robert Field. The design of this house and the surrounding landscape is attributed to architects Thomas Allason and Anthony Salvin.         The South and North Lodges were probably built at the same time; however, it is unknown whether the design of North Lodge can also be attributed to Allason and Salvin. The main house was demolished in the late 1930s, leaving just the late-nineteenth century stable-block, north and south lodges and the gardens. South Lodge is therefore of historic interest as an important surviving element of the Pyrgo Estate.         12. Group Value			ineteenth-century lodge cottage, with distinctive features which are		
interest.         11. Historic Interest (Including Social and Communal Interest)         South Lodge was originally the gatehouse for the southern boundary of the Pyrgo Estate. The site of the early Pyrgo House is of medieval origin and in 1541 it became a royal residence for King Henry VIII's daughters, close to the royal palace of Havering in the liberty of Havering-atte-Bower. Pyrgo Palace was demolished around 1814 and in 1852 a new house was built for the new owner, Robert Field. The design of this house and the surrounding landscape is attributed to architects Thomas Allason and Anthony Salvin. The South and North Lodges were probably built at the same time; however, it is unknown whether the design of North Lodge can also be attributed to Allason and Salvin. The main house was demolished in the late 1930s, leaving just the late-nineteenth century stable-block, north and south lodges and the gardens. South Lodge is therefore of historic interest as an important surviving element of the Pyrgo Estate.         12. Group Value         The South and North Lodges share group value.         13. Landmark Status / Townscape Value         The building makes a positive contribution to the streetscene.         14. Archaeological Interest         South Lodge has some archaeological value as evidence of nineteenth century building techniques and use of materials.         15. Overall Condition       Good         Notes:       1         16. Recommended for inclusion       Yes	0 0				
11. Historic Interest (Including Social and Communal Interest)         South Lodge was originally the gatehouse for the southern boundary of the Pyrgo Estate. The site of the early         Pyrgo House is of medieval origin and in 1541 it became a royal residence for King Henry VIII's daughters,         close to the royal palace of Havering in the liberty of Havering-atte-Bower. Pyrgo Palace was demolished         around 1814 and in 1852 a new house was built for the new owner, Robert Field. The design of this house and         the surrounding landscape is attributed to architects Thomas Allason and Anthony Salvin.         The South and North Lodges were probably built at the same time; however, it is unknown whether the design         of North Lodge can also be attributed to Allason and Salvin. The main house was demolished in the late 1930s,         leaving just the late-nineteenth century stable-block, north and south lodges and the gardens. South Lodge is         therefore of historic interest as an important surviving element of the Pyrgo Estate.         12. Group Value         The South and North Lodges share group value.         13. Landmark Status / Townscape Value         The building makes a positive contribution to the streetscene.         14. Archaeological Interest         South Lodge has some archaeological value as evidence of nineteenth century building techniques and use of materials.         15. Overall Condition       Good         Notes:       16. Recommended for inclusion		and otyle of	the period. The events form and detailing are of aformeetalar and article		
South Lodge was originally the gatehouse for the southern boundary of the Pyrgo Estate. The site of the early         Pyrgo House is of medieval origin and in 1541 it became a royal residence for King Henry VIII's daughters,         close to the royal palace of Havering in the liberty of Havering-atte-Bower. Pyrgo Palace was demolished         around 1814 and in 1852 a new house was built for the new owner, Robert Field. The design of this house and         the surrounding landscape is attributed to architects Thomas Allason and Anthony Salvin.         The South and North Lodges were probably built at the same time; however, it is unknown whether the design         of North Lodge can also be attributed to Allason and Salvin. The main house was demolished in the late 1930s,         leaving just the late-nineteenth century stable-block, north and south lodges and the gardens. South Lodge is         therefore of historic interest as an important surviving element of the Pyrgo Estate.         12. Group Value         The South and North Lodges share group value.         13. Landmark Status / Townscape Value         The building makes a positive contribution to the streetscene.         14. Archaeological Interest         South Lodge has some archaeological value as evidence of nineteenth century building techniques and use of materials.         15. Overall Condition       Good         Notes:       16. Recommended for inclusion		iding Social a	and Communal Interest)		
The South and North Lodges share group value.         13. Landmark Status / Townscape Value         The building makes a positive contribution to the streetscene.         14. Archaeological Interest         South Lodge has some archaeological value as evidence of nineteenth century building techniques and use of materials.         15. Overall Condition       Good         Notes:       16. Recommended for inclusion	Pyrgo House is of medieval origin and in 1541 it became a royal residence for King Henry VIII's daughters, close to the royal palace of Havering in the liberty of Havering-atte-Bower. Pyrgo Palace was demolished around 1814 and in 1852 a new house was built for the new owner, Robert Field. The design of this house and the surrounding landscape is attributed to architects Thomas Allason and Anthony Salvin. The South and North Lodges were probably built at the same time; however, it is unknown whether the design of North Lodge can also be attributed to Allason and Salvin. The main house was demolished in the late 1930s, leaving just the late-nineteenth century stable-block, north and south lodges and the gardens. South Lodge is				
13. Landmark Status / Townscape Value         The building makes a positive contribution to the streetscene.         14. Archaeological Interest         South Lodge has some archaeological value as evidence of nineteenth century building techniques and use of materials.         15. Overall Condition       Good         Notes:       16. Recommended for inclusion					
The building makes a positive contribution to the streetscene.         14. Archaeological Interest         South Lodge has some archaeological value as evidence of nineteenth century building techniques and use of materials.         15. Overall Condition       Good         Notes:       16. Recommended for inclusion					
14. Archaeological Interest         South Lodge has some archaeological value as evidence of nineteenth century building techniques and use of materials.         15. Overall Condition       Good         Notes:       16. Recommended for inclusion         Yes					
South Lodge has some archaeological value as evidence of nineteenth century building techniques and use of materials.         15. Overall Condition       Good         Notes:       16. Recommended for inclusion         Yes					
materials.       15. Overall Condition     Good       Notes:     16. Recommended for inclusion   Yes					
15. Overall Condition     Good       Notes:					
Notes:     Yes					
16. Recommended for inclusion Yes		GOOQ			
17. Date of assessment 24/11/2023					
	17. Date of assessment	24/11/2023			

# HAB6: The Hall

#### Section A: General Information

1. Name	The Hall	
2. UID	HAB6	
3. Address	Broxhill Road, Havering-atte- Bower	
4. Postcode	RM4 1QH	
5. Grid Ref 6a. Conservation Area	TQ51302 93137 Yes	
6b. If yes, which CA	Havering-Atte-Bower	
7 Description (In	ocluding Asset Type)	

#### 7. Description (Including Asset Type)

Large three storey double-fronted house, in use as a hospice since the 1970s. Yellow stock brick construction with stone quoins, hipped slate roof and wide bracketed cornice. Four end stacks with bracketed cornices continuing the profile of the eaves cornice. Symmetrical façade with main central entrance with projecting stone surround, pair of narrow round arched windows with stone surrounds at first and second floor. Ground and first floor have rendered canted bays at each side, with balconies supported on brackets and wrought iron railings. Three round arched windows above each bay. The two storey side extension to the east is also mid-nineteenth century. Modern extensions and outbuildings to the west and rear.

8. Age       1840-1913         Exact date (if known):       1858         9. Authenticity       A single significant phase with significant alterations and/or extensions         10. Architectural and Artistic Interest       A good example of substantial Victorian house with clear influence of neo-Classical proportionate composition. The moulded window and oor architraves, wide bracketed cornices, stucco details, wrought iron railings and substantial brick chimneystacks are of interest.         11. Historic Interest (Including Social and Communal Interest)       The Hall was built by W. Pemberton Barnes in 1858, to replace the earlier eighteenth century house. It is a significant building in Havering-atte-Bower and illustrates a stage in the village's history when the gentry class was a strong presence.         12. Group Value       N/A         13. Landmark Status / Townscape Value       Townscape value as a large, detached building.         14. Archaeological Interest       The building is historic fabric provides evidence of nineteenth century construction techniques and use of materials. Potential for evidence of the earlier eighteenth century house it replaces.         15. Overall Condition       Good         Notes:       16. Recommended for inclusion       Yes         16. Recommended for inclusion       Yes         17. Date of assessment       08/12/2023					
9. Authenticity       A single significant phase with significant alterations and/or extensions         10. Architectural and Artistic Interest         A good example of substantial Victorian house with clear influence of neo-Classical proportionate composition. The moulded window and door architraves, wide bracketed cornices, stucco details, wrought iron railings and substantial brick chimneystacks are of interest.         11. Historic Interest (Including Social and Communal Interest)         The Hall was built by W. Pemberton Barnes in 1858, to replace the earlier eighteenth century house. It is a significant building in Havering-atte-Bower and illustrates a stage in the village's history when the gentry class was a strong presence.         12. Group Value         N/A         13. Landmark Status / Townscape Value         Townscape value as a large, detached building.         14. Archaeological Interest         The building's historic fabric provides evidence of nineteenth century construction techniques and use of materials. Potential for evidence of the earlier eighteenth century house it replaces.         15. Overall Condition       Good         Notes:       16. Recommended for inclusion       Yes	8. Age	1840-1913			
10. Architectural and Artistic Interest         A good example of substantial Victorian house with clear influence of neo-Classical proportionate composition.         The moulded window and door architraves, wide bracketed cornices, stucco details, wrought iron railings and substantial brick chimneystacks are of interest.         11. Historic Interest (Including Social and Communal Interest)         The Hall was built by W. Pemberton Barnes in 1858, to replace the earlier eighteenth century house. It is a significant building in Havering-atte-Bower and illustrates a stage in the village's history when the gentry class was a strong presence.         12. Group Value         N/A         13. Landmark Status / Townscape Value         Townscape value as a large, detached building.         14. Archaeological Interest         The building's historic fabric provides evidence of nineteenth century nouse it replaces.         15. Overall Condition       Good         Notes:       16. Recommended for inclusion       Yes	Exact date (if known):	1858			
A good example of substantial Victorian house with clear influence of neo-Classical proportionate composition. The moulded window and door architraves, wide bracketed cornices, stucco details, wrought iron railings and substantial brick chimneystacks are of interest. 11. Historic Interest (Including Social and Communal Interest) The Hall was built by W. Pemberton Barnes in 1858, to replace the earlier eighteenth century house. It is a significant building in Havering-atte-Bower and illustrates a stage in the village's history when the gentry class was a strong presence. 12. Group Value N/A 13. Landmark Status / Townscape Value Townscape value as a large, detached building. 14. Archaeological Interest The building's historic fabric provides evidence of nineteenth century construction techniques and use of materials. Potential for evidence of the earlier eighteenth century house it replaces. 15. Overall Condition Good Notes: 16. Recommended for inclusion Yes	9. Authenticity	A single sig	nificant phase with significant alterations and/or extensions		
The moulded window and door architraves, wide bracketed cornices, stucco details, wrought iron railings and substantial brick chimneystacks are of interest.         11. Historic Interest (Including Social and Communal Interest)         The Hall was built by W. Pemberton Barnes in 1858, to replace the earlier eighteenth century house. It is a significant building in Havering-atte-Bower and illustrates a stage in the village's history when the gentry class was a strong presence.         12. Group Value         N/A         13. Landmark Status / Townscape Value         Townscape value as a large, detached building.         14. Archaeological Interest         The building's historic fabric provides evidence of nineteenth century construction techniques and use of materials. Potential for evidence of the earlier eighteenth century house it replaces.         15. Overall Condition       Good         Notes:       16. Recommended for inclusion	10. Architectural and Artis	stic Interest			
substantial brick chimneystacks are of interest.         11. Historic Interest (Including Social and Communal Interest)         The Hall was built by W. Pemberton Barnes in 1858, to replace the earlier eighteenth century house. It is a significant building in Havering-atte-Bower and illustrates a stage in the village's history when the gentry class was a strong presence.         12. Group Value         N/A         13. Landmark Status / Townscape Value         Townscape value as a large, detached building.         14. Archaeological Interest         The building's historic fabric provides evidence of nineteenth century construction techniques and use of materials. Potential for evidence of the earlier eighteenth century house it replaces.         15. Overall Condition       Good         Notes:       16. Recommended for inclusion					
11. Historic Interest (Including Social and Communal Interest)         The Hall was built by W. Pemberton Barnes in 1858, to replace the earlier eighteenth century house. It is a significant building in Havering-atte-Bower and illustrates a stage in the village's history when the gentry class was a strong presence.         12. Group Value         N/A         13. Landmark Status / Townscape Value         Townscape value as a large, detached building.         14. Archaeological Interest         The building's historic fabric provides evidence of nineteenth century construction techniques and use of materials. Potential for evidence of the earlier eighteenth century house it replaces.         15. Overall Condition       Good         Notes:       16. Recommended for inclusion					
The Hall was built by W. Pemberton Barnes in 1858, to replace the earlier eighteenth century house. It is a significant building in Havering-atte-Bower and illustrates a stage in the village's history when the gentry class was a strong presence.         12. Group Value         N/A         13. Landmark Status / Townscape Value         Townscape value as a large, detached building.         14. Archaeological Interest         The building's historic fabric provides evidence of nineteenth century construction techniques and use of materials. Potential for evidence of the earlier eighteenth century house it replaces.         15. Overall Condition       Good         Notes:       16. Recommended for inclusion	substantial brick chimneys	stacks are of	interest.		
significant building in Havering-atte-Bower and illustrates a stage in the village's history when the gentry class was a strong presence. 12. Group Value N/A 13. Landmark Status / Townscape Value Townscape value as a large, detached building. 14. Archaeological Interest The building's historic fabric provides evidence of nineteenth century construction techniques and use of materials. Potential for evidence of the earlier eighteenth century house it replaces. 15. Overall Condition Notes: 16. Recommended for inclusion Yes	11. Historic Interest (Inclu	ding Social a	and Communal Interest)		
was a strong presence.         12. Group Value         N/A         13. Landmark Status / Townscape Value         Townscape value as a large, detached building.         14. Archaeological Interest         The building's historic fabric provides evidence of nineteenth century construction techniques and use of materials. Potential for evidence of the earlier eighteenth century house it replaces.         15. Overall Condition       Good         Notes:       Yes					
12. Group Value         N/A         13. Landmark Status / Townscape Value         Townscape value as a large, detached building.         14. Archaeological Interest         The building's historic fabric provides evidence of nineteenth century construction techniques and use of materials. Potential for evidence of the earlier eighteenth century house it replaces.         15. Overall Condition       Good         Notes:       16. Recommended for inclusion	significant building in Hav	ering-atte-Bo	ower and illustrates a stage in the village's history when the gentry class		
N/A         13. Landmark Status / Townscape Value         Townscape value as a large, detached building.         14. Archaeological Interest         The building's historic fabric provides evidence of nineteenth century construction techniques and use of materials. Potential for evidence of the earlier eighteenth century house it replaces.         15. Overall Condition       Good         Notes:       16. Recommended for inclusion         Yes	was a strong presence.				
13. Landmark Status / Townscape Value         Townscape value as a large, detached building.         14. Archaeological Interest         The building's historic fabric provides evidence of nineteenth century construction techniques and use of materials. Potential for evidence of the earlier eighteenth century house it replaces.         15. Overall Condition       Good         Notes:       16. Recommended for inclusion         Yes	12. Group Value				
Townscape value as a large, detached building.         14. Archaeological Interest         The building's historic fabric provides evidence of nineteenth century construction techniques and use of materials. Potential for evidence of the earlier eighteenth century house it replaces.         15. Overall Condition       Good         Notes:       16. Recommended for inclusion	N/A				
14. Archaeological Interest         The building's historic fabric provides evidence of nineteenth century construction techniques and use of materials. Potential for evidence of the earlier eighteenth century house it replaces.         15. Overall Condition       Good         Notes:       16. Recommended for inclusion         Yes	13. Landmark Status / Townscape Value				
The building's historic fabric provides evidence of nineteenth century construction techniques and use of materials. Potential for evidence of the earlier eighteenth century house it replaces.         15. Overall Condition       Good         Notes:       16. Recommended for inclusion    Yes	Townscape value as a large, detached building.				
materials. Potential for evidence of the earlier eighteenth century house it replaces.         15. Overall Condition       Good         Notes:       16. Recommended for inclusion       Yes	14. Archaeological Interest				
15. Overall Condition     Good       Notes:     16. Recommended for inclusion   Yes	The building's historic fabric provides evidence of nineteenth century construction techniques and use of				
Notes:     Yes	materials. Potential for evidence of the earlier eighteenth century house it replaces.				
16. Recommended for inclusion Yes	15. Overall Condition	tion Good			
	Notes:	Notes:			
17. Date of assessment 08/12/2023	16. Recommended for inclusion Yes				
	17. Date of assessment	08/12/2023			

# HAB7: The Walled Garden at Bedfords

## **Section A: General Information**

1. Name	The W	alled Garde	n at Bedford	ls	
2. UID	HAB7				
3. Address Broxhill Road, Havering-atte-			vering-atte-		
	Bower				
4. Postcode	RM4 1QH				
5. Grid Ref	TQ520	92368			
6a.	No				
Conservation					
Area					
6b. If yes, which	N/A				
CA					
7. Description (Inc	luding A	Asset Type)			
Access to the Wal	lled Gar	den is limited	d. Therefore	, the following description is based on information in the	
previous local list	(2014)				
Four-sided garder	n with re	d brick walls	and stone	copings. Main entrance through western side, with smaller	
				s. Buttressing to eastern wall. Several modern poly tunnels	
, ,				dations known as the pineapple house and the fern house.	
				ndertaken with a Lottery grant which ended in 2018. The	
		on the west	ern wall, rep	lacing the 70m lean-to glasshouses and constructing two	
large poly tunnels.					
Section B – Asses	sment				
8. Age		Pre-1840			
Exact date (if know	wn):	1771			
9. Authenticity A single significant pha			gnificant pha	se with some alterations and/or extensions	
10. Architectural and Artistic Interest					
The walled garden is a good example of horticultural innovation in its heyday in the 1770s. It appears that the					
garden and its structures were positioned according to the best practice of the day for gardens in the warmer					
south of England and orientated on a slightly rotated axis in order to allow for the warmest walls to receive the					
maximum amount of afternoon sun. The garden, as showed in the 1871 OS Map 1 <sup>st</sup> Edition, was traditionally					
		-		visible today. Heated glasshouses were traditionally arranged	
				west quarter, where they would receive maximum sun.	
11. Historic Interes					
				ownership can be traced back to a William d'Aubigny, 3rd Earl	
				The most recent house on the estate (demolished in 1959)	
				garden was built as a kitchen garden sometime after this	
				en in Heaton's time, but the Bedfords Estate is marked on the	
	1777 Chapman and Andre Map of Essex. The property was sold several times after 1854 until it came into the				
				was used until 2005 by Bedfords Nursery who grew plants for	
the Borough's parks and open spaces.					
12. Group Value					
Some group value with other surviving estate buildings including the stables.					
13. Landmark Status / Townscape Value					
N/A					
14. Archaeologica					
Bedfords Park Wa	Bedfords Park Walled Garden, together with the stables, is one of the few surviving eighteenth century features				
of the Bedfords Park Estate.					
15. Overall Condit	15. Overall Condition Good				
Notes:					
16. Recommended for inclusion Yes		Yes			
17. Date of assess	sment		24/11/202	3	

# HAB8: The Water Tower

#### **Section A: General Information**

1. Name	The Water Tower	
2. UID	HAB8	
3. Address	Broxhill Road, Havering-atte-	
	Bower	
4. Postcode	RM4 1QH	
5. Grid Ref	TQ51711 93132	
6a.	Yes	
Conservation		· · · · · · · · · · · · · · · · · · ·
Area		, F
6b. If yes, which	Havering-Atte-Bower	Lik of an all
CA	_	ALC VILLE
		Martin and a
7 Description (Inc	luding Asset Type)	



7. Description (Including Asset Type)

The Tower is a reinforced concrete structure designed in 1934 by L.G. Mouchel & Partners for South Essex Waterworks Company. The 11.5m diameter cylindrical tank at the top is supported by a cylindrical shaft. Dentilled cornices run at the bottom of the tank and around the parapet at the top. Diamond leaded arched windows are set into the shaft, along the internal spiral staircase. Arched main entrance. The tower is crowned by an octagonal outhouse with a conical plain tile roof and weather vane atop.

Section B – Assessment			
8. Age	1914-1947		
Exact date (if known):	1934		
9. Authenticity	A single significant phase and which is largely intact		
10. Architectural and Artis	stic Interest		
The architectural interest	of the Water	Tower derives from its unusual design intended to be	
		tower is designed to look like a Norman tower, with few narrow arched	
windows within solid walls	and battlem	nents to effect a 'historic' appearance.	
11. Historic Interest (Inclu	ding Social a	and Communal Interest)	
The tower was built by the	e South Esse	ex Waterworks Company in 1934 to help maintain water pressure to the	
town of Romford, as part	of the extens	sive works carried out to supply water to the area of Brentwood, Romford,	
Ilford and Barking.			
12. Group Value			
N/A			
13. Landmark Status / Townscape Value			
The Water Tower stands as a prominent landmark within the village, beside Broxhill Road, and with its			
distinctive and unusual profile, marks the easternmost boundary of the Havering-atte-Bower Conservation			
Area. On a clear day, the 24m high tower can be seen from the Kent side of the Thames. It is frequently used			
by pilots as a navigational aid.			
14. Archaeological Interest			
The tower was designed by L.G. Mouchel & Partners who introduced a new technique of reinforcing concrete			
using iron bars from France in the first half of the twentieth century. It is therefore representative of the use of			
reinforced concrete in the early twentieth century			
15. Overall Condition	15. Overall Condition Good		
Notes:			
16. Recommended for inc	16. Recommended for inclusion Yes		
17. Date of assessment 24/11/2023			

# HAB9: The Church of the Ascension

## **Section A: General Information**

1. Name	The Church of the Ascension	and the second
2. UID	HAB9	The second se
3. Address	Collier Row Road, Collier Row	were state aller
4. Postcode	RM5 2BA	
5. Grid Ref	TQ49706 91098	
6a.	No	
Conservation		
Area		PER A A A
6b. If yes, which		
CA		
7. Description (Inc	cluding Asset Type)	
Late nineteenth ce	entury, Gothic revival style red brick c	hurch with stone dressings and brick buttresses. Nave

Late nineteenth century, Gothic revival style red brick church with stone dressings and brick buttresses. Nave and chancel with vestries and galleries to the west end. Entrance porch along the south elevation, brick with tiled roof. Lean-to one storey brick extension to north elevation. Four pairs of four centred arched windows on each side of the nave. Three windows to the south side of the chancel. Large stained glass window with stone dressing to the chancel on the east elevation, the lower lights have been filled in to allow the installation of a reredos internally. One storey brick chapel to the north side of the chancel. Plain clay tiled roof with small tiled spire above the junction between the nave and the chancel.

8. Age	1840-1913		
Exact date (if known):	1886		
9. Authenticity	A single significant phase and which is largely intact		
10. Architectural and Artis	10. Architectural and Artistic Interest		
A good example of Victorian church in a Gothic revival style. The overall form and proportions contribute to its architectural interest, along with the Gothic revival detailing including stone dressings.			
11. Historic Interest (Inclu	ding Social and Communal Interest)		
The Church of the Ascension is an Anglican church and was built in 1886 to provide for the increasing number of inhabitants of Collier Row at the end of the nineteenth century whilst it was still part of the parish of Romford. The church was designed by architect Ernest Claude Lee and its construction was partly funded by a large			

donation from the Crown. The parish of Collier Row was formed in 1927, and the church was consecrated in 1928 as the Parish Church.



12. Group Value			
N/A			
13. Landmark Status / To	wnscape Val	ue	
The Church has both land	The Church has both landmark status and townscape value as a deliberately large and prominent building		
providing a space for Ang	providing a space for Anglican worship in the village.		
14. Archaeological Interest			
Some archaeological value inherent in the building's fabric providing evidence of late nineteenth century			
construction techniques and use of materials.			
15. Overall Condition	Good		
Notes:			
16. Recommended for inc	16. Recommended for inclusion Yes		
17. Date of assessment 08/12/2023			

# HAB10: Park Farm

#### **Section A: General Information**

1. Name	Park Farm
2. UID	HAB10
3. Address	Lodge Lane, Collier Row, Havering- atte-Bower
4. Postcode	RM4 1QR
5. Grid Ref	TQ49316 93179
6a. Conservation Area	No
6b. If yes, which CA	



## 7. Description (Including Asset Type)

Large nineteenth century model farm. The farmstead comprises a number of buildings grouped around a central yard with main entrance on the eastern side. The farmhouse is located in the south west corner. The farmhouse is two storeys, five bays, and of stock brick construction with tiled roof, partially rendered at ground floor. The central bay has the main entrance flanked by two sash windows. Four windows at first floor. Prominent end chimney stacks. The east side of the farmstead includes several large barns of stock brick with red and white brick dressings and tiled roofs. Main large arched access with round gable window. The west side of the farmyard is occupied by a range of miscellaneous buildings including two storey farmworkers cottages also of stock brick, with small sashes and brick stacks. To the north of the main ranges, there is the original engine house, yellow brick with red and white dressings, large arched entrance with round gable window and tiled roof with central lantern.

8. Age	1840-1913			
Exact date (if known):	1869			
9. Authenticity	A single significant phase and which is largely intact			
10. Architectural and Artis	stic Interest			
Park Farm is an almost unchanged large mid-nineteenth century model farm, which was designed to optimise the agricultural process by making use of the latest technology, including steam engines, increasing profits for landlords. The entire complex is homogenous in terms of materials, architectural style and construction techniques. The buildings are constructed of high-quality materials and detailing. The workers cottages are built with a simple but good decorative standard which contributes to their architectural interest.				
11. Historic Interest (Inclu				
	The model farm was built in 1869 by David McIntosh of Havering Park, who also owned Bower Farm. The farm was originally used for milk production for Havering Park to serve the London market in the 1840s.			
12. Group Value				
The surviving historic farm buildings share strong group value between them, and there is value as a group with the other surviving nineteenth century buildings of Havering Park including Bower Farm.				
13. Landmark Status / Townscape Value				
The buildings have some prominence as a group within the agrarian landscape but limited landmark status and townscape value.				
14. Archaeological Interest				
Surviving original fabric contributes to the intrinsic archaeological interest of the farm buildings and enhances understanding of the nineteenth century technological changes in agriculture.				
15. Overall Condition	15. Overall Condition Good			
Notes:	Notes:			
16. Recommended for inc	16. Recommended for inclusion Yes			
17. Date of assessment08/12/2023				

# HAB11: 1-4 Havering Green Cottages

# **Section A: General Information**

1 Nomo	1.4 Hovering Croop Cottogoo	
1. Name	1-4 Havering Green Cottages	
2. UID	HAB11	
3. Address	The Green, North Road,	
	Havering-atte-Bower	
4. Postcode	RM4 1PL	
5. Grid Ref	TQ51212 93019	
6a.	Yes	
Conservation		
Area		
6b. If yes, which	Havering-atte-Bower	
CA	<u> </u>	
		A CONTRACTOR OF THE OWNER OF THE
		and the second second second second second second
		and the second
		London Picture Archive
		Curvine Prohibited
		A Contraction of the second seco
		and the second
		1-4 The Green Havering-atte-Bower, Havering: front
		elevations, 1975, London Metropolitan Archives
7 Description (Inc	cluding Asset Type)	
		entral cottages at nos. 2 and 3 being the original core.
		burse above first floor windows, slate roof with fretted
		orming a veranda supported by timber brackets,
-	-	ide gable and bays overlooking the Green. The front

barge boards. The roof extends over the central bays forming a veranda supported by timber brackets, originally with pillars. Four brick chimney stacks and wide gable end bays overlooking the Green. The front elevations of nos. 3 and 4 has been rendered in the late twentieth century. Replacement casement windows to both ground floor and first floor, in different styles. Ground floor windows at each side of the central bay originally had label mouldings, and these survive at no 2. The entrance doors originally shared the central bay.

8. Age	Pre-1840		
Exact date (if known):			
9. Authenticity	A single significant phase with some alterations and/or extensions		
10. Architectural and Artistic Interest			
This is a highly attractive grouping of cottages set at the edge of Havering-atte-Bower's historic Green, and making a positive contribution to the character and appearance of the Conservation Area. Despite alterations,			

the original symmetry of the main façade is still legible and historic architectural features contribute to their intrest.

11. Historic Interest (Including Social and Communal Interest)

Some historic interest as part of the nineteenth century development within Havering-atte-Bower.

12. Group Value

The two cottages have group value with other nineteenth century buildings overlooking the Green.

13. Landmark Status / Townscape Value

The cottages occupy a prominent position at the south corner of the Green and form a pleasant and distinctive backdrop to the Green with the adjoining Parish Hall and Church.

14. Archaeological Interest

The historic fabric of the cottages permit an appreciation of nineteenth century construction techniques and materials.

15. Overall Condition	Good	
Notes:		
16. Recommended for inclusion		Yes
17. Date of assessment		08/12/2023

# HAB12: 5 and 6 The Green

#### **Section A: General Information**

1. Name	5 and 6 The Green	
2. UID	HAB12	
3. Address	5 and 6 Wellingtonia	
	Avenue, Havering-atte-	
	Bower	
4. Postcode	RM4 1PL	AND A REFERENCE
5. Grid Ref	TQ51200 93136	
6а.	Yes	
Conservation		
Area		
6b. If yes, which	Havering-Atte-Bower	
CA		
		T.
7. Description (Inc	cluding Asset Type)	

Mid nineteenth century pair of cottages. Two storeys, yellow stock brick with red and white brick dressings. Steeply pitched slate roof with prominent brick stacks. Irregular plan and elevations with prominent gable end overlooking the Green. Casement windows of varying sizes and styles, first floor windows generally have segmental arches. Two large round arched windows and bay window with slate roof at ground floor.

111

8. Age	1840-1913			
Exact date (if known):				
9. Authenticity	A single significant phase with some alterations and/or extensions			
10. Architectural and Artis	tic Interest			
A pair of attractive traditio contribute to the building's		on the edge of the village green. Quality brickwork and detailing		
11. Historic Interest (Inclu	ding Social a	and Communal Interest)		
Historic interest as part of to Havering Park.	Historic interest as part of the nineteenth century development of Havering-atte-Bower and as estate cottages			
12. Group Value				
The cottages are contemporary with the adjacent stables, now a riding school, and built in a similar style and material. They form an interesting group marking the north west corner of The Green and one of the historic access routes to Havering Park.				
13. Landmark Status / Townscape Value				
Some townscape value in their position fronting The Green.				
14. Archaeological Interest				
Surviving original fabric contributes to its intrinsic archaeological interest.				
15. Overall Condition				
Notes:				
16. Recommended for inc	lusion	Yes		
17. Date of assessment 08/12/2023				

# HAB13: Dame Tipping's C of E School

# **Section A: General Information**

1. Name	Dame Tipping's C of E School	
2. UID	HAB13	
3. Address	North Road, Havering-atte-	
	Bower	
4. Postcode	RM4 1PS	
5. Grid Ref	TQ51162 93432	200
6a.	Yes	
Conservation		
Area		
6b. If yes, which	Havering-Atte-Bower	
CA		
		1970 - Harris
		1.841
		SHE
		the 1
		× ·
		2
		1
		STREET PROPERTY
		VANUEL
		1.4.
		-
		Contraction of the
		Contraction of the



Dame Tipping School, North Road, 1969, London Metropolitan Archives

7. Description (Including Asset Type)

The existing building is a late nineteenth century school and school house, rebuilt in 1891 on the site of the former school building. The school building is located to the south of the school house. It is a single storey, stock brick building with slate roof. A prominent gable fronts the road, with one large mullion and transom window and mock timber framing in gable. There are three stone plaques set in the front elevation, on each side and underneath the main window, with the following inscriptions:

" Anno Dom 1724 This school for y perpetual education of twenty poor children (Boys & Girls) was erected and endowed at the soul charge of Dame Anne Tipping Daughter & Heiress of Colonel Thomas Cheek of Pyrgo Govenor of the Tower of London in the Reign of King Charles II.


Rebuilt and enlarged by voluntary contributions & United to the National Society AD 1837. Anno Dom 1891 This school was rebuilt & further enlarged for the education of one hundred & twenty six children. The Revd. Fredc. Tugwell: Vicar."

The school house is a two storey, two bay, stock brick building with raised brick course above ground floor, the south bay has a shallow projection. The roof is hipped over the south bay, it was originally slated and is now covered with modern tiles. The original nineteenth century casement windows with pointed lights under segmental arches have been replaced with modern uPVC casement windows. Heavy label mouldings to all windows. Only one of the original end stacks survives too the south side. Main entrance on the north side.

8. Age	1840-1913		
Exact date (if known):	1891		
9. Authenticity	A single significant phase with some alterations and/or extensions		
10. Architectural and Artis	stic Interest		
The architectural and article build quality.	stic interest c	of the building derives from its high-quality nineteenth century design and	
11. Historic Interest (Inclu	iding Social a	and Communal Interest)	
Cheeke, who inherited Py school is of historic intere is also illustrative of Have The site has been continu	rgo Park. It v st being repr ring-atte-Bov uously used a	endowed in 1724 by Dame Anne Tipping, daughter of Sir Thomas was rebuilt and extended in 1818 and again in 1837 and 1891. The esentative of the importance of educational reform in the Victorian era. It wer's past as a small rural village patronised by the local gentry. as a school for over 300 years and is considered of social and communal any generations of local children.	
12. Group Value			
The school traditionally has an historic and functional association with the Grade II listed Parish Church of St.			
John the Evangelist.			
13. Landmark Status / Townscape Value			
The school has townscape value, marking the north boundary of the Havering-atte-Bower Conservation Area, and makes a significant contribution to the street scene.			
14. Archaeological Interest			
Surviving original fabric contributes to its intrinsic archaeological interest.			
15. Overall Condition			
Notes:			
16. Recommended for inc	clusion	Yes	
17. Date of assessment	17. Date of assessment 08/12/2023		

# HAB14: North Lodge

## **Section A: General Information**



Mid-nineteenth century gate house to Pyrgo Park. Two storeys and rendered with mock-Tudor timbering. Two wings with pitched tiled roofs and jettied gables over the first floor, one terminating in a half hip. Jettied first floor over the main entrance, supported by four timber pillars. Pargetting with coat of arms under the first floor window over the main entrance. Two rendered chimney stacks. Rear and side extensions. The grey brick boundary walls flanking the entrance are likely to follow the historic boundary and entrance to Pyrgo Park. Rendered brick piers at each side of the entrance gate with stone ball finials and coats of arms engraved.

8. Age	1840-1913	
Exact date (if known):		
9. Authenticity	A single significant phase with some alterations and/or extensions	
10. Architectural and Artis	tic Interest	
0 0	ample of a nineteenth-century lodge cottage, with distinctive features which are	
	ural style of the period. The overall form and detailing are of architectural and artistic	
interest. The mock-Tudor	timbering and the timber pillars are of architectural and aesthetic value.	
11. Historic Interest (Inclu	ding Social and Communal Interest)	
North Lodge was originally the gatehouse for the northern boundary of the Pyrgo Estate. The site of the early Pyrgo House is of medieval origin and in 1541 it became a royal residence for King Henry VIII's daughters, close to the royal palace of Havering in the liberty of Havering-atte-Bower. Pyrgo Palace was demolished around 1814 and in 1852 a new house was built for the new owner, Robert Field. The design of this house and the surrounding landscape is attributed to architects Thomas Allason and Anthony Salvin. The North and South Lodges were probably built at the same time; however, it is unknown whether their design can also be attributed to Allason and Salvin. The main house was demolished in the late 1930s, leaving just the latenine tenth century stable-block, North and South Lodges and the gardens. North Lodge is therefore of historic interest as an important surviving element of the Pyrgo Estate.		
12. Group Value		
The South and North Lodges share group value with the other surviving features of the historic Pyrgo Estate.		
13. Landmark Status / Townscape Value		
Townscape value in its deliberate position on a corner demarking the historic entrance to Pyrgo Park.		
14. Archaeological Interes	st	

The building's historic fabric allows some appreciation of nineteenth century construction techniques and materials.		
15. Overall Condition	Good	
Notes:		
16. Recommended for inclusion Yes		
17. Date of assessment 08/12/2023		

# HAB15: The Vicarage

# **Section A: General Information**

1. Name	The Vicarage	
2. UID	HAB15	
3. Address	North Road, Havering-	
4. Desteeds	atte-Bower	
4. Postcode	RM4 1QH	
5. Grid Ref	TQ51272 93165 Yes	
6a. Conservation	res	
Area		
6b. If yes,	Havering-Atte-Bower	
which CA		
		THE REAL DAY
		1 / Letter D
		Londen Protire Archive
		The Andrews and the second sec
		The Green Havering-atte-Bower, Havering: The Vicarage, 1969,
7		London Metropolitan Archives
	ncluding Asset Type)	
		the site of a former late seventeenth century building, with
		eteenth century. It is a two storey, four bay red and stock brick

The Old Vicarage was likely built in 1786 on the site of a former late seventeenth century building, with extensive alterations and additions in the nineteenth century. It is a two storey, four bay red and stock brick building. The house is a double pile with shallow pitched front roof hidden behind the parapet. The rear pile has a tiled gabled roof. Projecting bay window at ground floor, rendered with tiled roof. All sash windows of varying sizes. Tall brick chimney stacks to the north ends of both ranges.

8. Age	Pre-1840			
Exact date (if known):	1786	1786		
9. Authenticity	A single si	A single significant phase with significant alterations and/or extensions		
10. Architectural and Art	stic Interest			
The building represents	a good qualit	y Victorian building of a high build quality, materials and workmanship.		
different time. The three	northern bay	ith different detailing, suggesting it might have been added or altered at a s originally had raised brick flat segmental arches and string course over etails have now been replicated across the whole elevation and the string		
11. Historic Interest (Incl	uding Social	and Communal Interest)		
The existing building was built on the site of the former vicarage, at the edge of the Green and forms part of the historic core of Havering-atte-Bower. The location of the building overlooking the Green and its historic use associated with St John's Church, contributes to our understanding of the development of Havering-atte-Bower around the historic core.				
12. Group Value				
The Old Vicarage is hist Evangelist.	prically and fu	unctionally associated with Grade II Listed Church of St John the		
13. Landmark Status / T	ownscape Va	alue		
back within its extensive	front garden	inent position at the north east corner of the green, and despite being set , provides a visual boundary to the Green. This building forms one of the ally a medieval Essex village.		
14. Archaeological Intere				
	ding still surv	of Essex shows the building. There is potential that remains of the former rive. The building also provides evidence of eighteenth and nineteenth		
15. Overall Condition				
Notes:				
16. Recommended for ir	clusion	Yes		
17. Date of assessment 08/12/2023				

# HAB16: The Orange Tree Public House

## **Section A: General Information**

1. Name	The Orange Tree Public House	
2. UID	HAB16	
3. Address	Orange Tree Hill, Havering- atte-Bower	
4. Postcode	RM4 1PJ	
5. Grid Ref	TQ51102 92740	
6a. Conservation Area	Yes	Orange Tree
6b. If yes, which CA	Havering-atte-Bower	
		Free Public House, Havering, 1920s, Havering
		Libraries Local Studies
	cluding Asset Type)	
and scored with si	imple pargetting motif. Hipped tile	o storeys and five bays, constructed in brick, now rendered ed roof with sprocketed eaves, extended in 1960s into a

Early twentieth century or earlier public house. Two storeys and five bays, constructed in brick, now rendered and scored with simple pargetting motif. Hipped tiled roof with sprocketed eaves, extended in 1960s into a wider cornice projecting over the four elevations. Three chimney stacks. The three northern bays are likely to be of earlier construction, with later extensions to the south and to the rear. The original portion of the building has two bay windows flanking a central entrance approached by a small flight of steps and covered by a modern flat entrance porch, replacing the original hipped roof. Secondary entrance with pediment within the southern extension. All first floor windows and bay windows have shallow arches. All windows are replacement timber six-over-six sashes. Early twentieth century one storey lean-to extension to the north side. Mid-twentieth century single storey rear extension with tiled hipped roof and sash windows.

Section	В-	Assessment	

8. Age	1840-1913	
Exact date (if known):		
9. Authenticity	A single significant phase with some alterations and/or extensions	
10. Architectural and Artistic Interest		
An attractive early twentieth century purpose-built public house which retains its original form and features, including windows and prominent chimneys, all of which contribute to its architectural interest.		
11. Historic Interest (Including Social and Communal Interest)		

While the current building is a more recent construction, the site has been recorded as an Inn and a public house for at least two centuries and is of local historic interest. The site held one of the three Alehouse Licenses for Havering-atte-Bower in 1772, and was known as the Olive Tree, licensed as the Orange Tree in 1785. It is this building which gave its name to the road on which it lies, Orange Tree Hill. 12. Group Value

Some group value with other historic former ins and public houses in Havering atte Bower.

13. Landmark Status / Townscape Value

This is a building of townscape value and a notable feature on the approach to the main village from the south. 14. Archaeological Interest

Although altered, the building permits some appreciation of early twentieth century construction techniques and materials.

15. Overall Condition	Good	
Notes:		
16. Recommended for inc	lusion	Yes
17. Date of assessment		08/12/2023

# HAB17: White Lodge

## **Section A: General Information**

1. Name	White Lodge	
2. UID	HAB17	
3. Address	Orange Tree Hill, Havering-	
	atte-Bower	
4. Postcode	RM4 1PJ	
5. Grid Ref	TQ51156 93005	
6a.	Yes	
Conservation		
Area		
6b. If yes, which	Havering-atte-Bower	
CA	_	
		Landon P. Carriers
		Orange Tree Hill, Havering: White Lodge, 1976, London
		Metropolitan Archives
7. Description (Inc	luding Asset Type)	I

Nineteenth century Italianate lodge to Havering Park, with gate piers. Stuccoed elevations with stone quoins and window surrounds. Slate roof with projecting eaves supported by corbels. Mullioned windows with stone surrounds within the gable ends. Casement windows to the ground floor and dormers. All windows are unsympathetic uPVC replacements. Of the existing building, only the west gable is part of the original lodge. The building has been much altered and extended in the late twentieth century with the construction of the symmetrical east gable and the addition of the one and half storey central block with dormers. The side elevation was originally the main façade overlooking the entrance access to Havering Park, with a central arched door with fanlight between symmetrical bay windows. These have now been infilled to form the one storey side extension and the main entrance moved to the new central block.

8. Age	1840-1913	
Exact date (if known):	1870s	
9. Authenticity	A single significant phase with significant alterations and/or extensions	
10. Architectural and Artistic Interest		
The Lodge has been much altered in character and layout, however the original core of the building is a good example of an Italianate style lodge associated with a large nineteenth century estate.		
11. Historic Interest (Including Social and Communal Interest)		

The Lodge is one of the few surviving structures of Havering Park and was one of the estate cottages. The two surviving piers and railings mark the boundary and the entrance to the historic estate through the main entrance drive, now Elmer Avenue, which lead to the house and stables (now Havering Riding School). 12. Group Value

The Lodge has value as part of the group of surviving buildings associated with Havering Park, including the former stables, boundary walls and estate cottages.

13. Landmark Status / Townscape Value

Townscape value in its deliberate position on a corner demarking the historic entrance to Havering Park.

14. Archaeological Interest Although heavily altered, the building permits some appreciation of nineteenth century construction techniques and materials.

15. Overall Condition	Good	
Notes:		
16. Recommended for inc	lusion	Yes
17. Date of assessment		08/12/2023

# HAB18: Havering Park Riding School

# Section A: General Information

1. Name	Havering Park Riding School	
2. UID	HAB18	
3. Address	Wellingtonia Avenue,	The set of the set
	Havering-atte-Bower	
4. Postcode	RM4 1QR	
5. Grid Ref	TQ51171 93127	The second
6a.	Yes	
Conservation		
Area		
6b. If yes, which	Havering-Atte-Bower	
CA	Ŭ	
		S. Jan
		Stant the way
		A Statistical
		and the second sec
		1 1-
7. Description (Inc		

The nineteenth century stable block is arranged around three sides of a courtyard and includes the main building, paddock and stables. The central block is a one and a half storeys and five bays, constructed in white brick with red and white brick dressings. Hipped slate roof with clock tower with lead roof and weathervane over the central bay. Timber sash windows with cambered heads at ground floor, and a semi-circular headed door within the central bay. Three dormer windows over the first, third and fifth bay with pediments. The central block is flanked by single storey ranges with stable doors. A prominent brick retaining wall with stone coping and bold piers at each side of the wrought iron gates encloses the courtyard.

8. Age	1840-1913			
Exact date (if known):				
9. Authenticity	A single significant phase and which is largely intact			
10. Architectural and Artis	stic Interest			
The building is a good exa	ample of a tr	aditional nineteenth century stable yard associated with a wealthy estate,		
which evident in its scale,	the courtya	d layout and the central clocktower over the main entrance. It mostly		
		all of which contribute to its architectural interest.		
11. Historic Interest (Inclu				
	0	stable block for Havering Park. The main house (now demolished) and		
5		0s by David McIntosh on the site of the historic royal residence of		
		s constructed at the same time as the main house and is one of the few		
		e, together with White Lodge and the walls of the walled gardens.		
12. Group Value				
The stable block is contemporary with the adjacent cottages and built in similar style and material. They form				
an interesting group marking the north west corner of The Green and one of the historic access to Havering				
Park.				
13. Landmark Status / Townscape Value				
The building occupies a prominent position marking the edge of the village core and, with its clock tower,				
dominates the informal track leading to the historic Havering Park and positively contributes to the local				
townscape.				
14. Archaeological Interest				
Surviving original fabric contributes to its intrinsic archaeological interest.				
15. Overall Condition Fair				
Notes:				
	alucion	Yes		
17. Date of assessment08/12/2023				

# HAB19: Walls to Havering Park

## **Section A: General Information**

1. Name	Walls to Havering Park	
2. UID	HAB19	SAA DOO MAA ADD DAA AA
3. Address	Wellingtonia Avenue, Havering-atte-Bower	
4. Postcode	RM4 1QP	
5. Grid Ref	TQ51014 93043	
6a. Conservation Area	Yes	
6b. If yes, which CA	Havering-atte-Bower	
7. Description (Inc	cluding Asset Type)	
Extensive range of	of nineteenth century brick gar	den walls with moulded capping.

0 1 2 2	4040 4040		
8. Age	1840-1913		
Exact date (if known):	1850s		
9. Authenticity	A single sig	gnificant phase with some alterations and/or extensions	
10. Architectural and Artis	stic Interest		
Some architectural interest	st in their rec	brick construction as large estate boundary walls.	
11. Historic Interest (Inclu	ding Social a	and Communal Interest)	
The garden walls on Well	ingtonia Ave	nue are surviving features of the Havering Park estate from the mid-	
nineteenth century.	-		
12. Group Value			
The walls have group value with the other surviving Havering Park estate buildings within Havering-atte-Bower.			
13. Landmark Status / Townscape Value			
N/A	•		
14. Archaeological Interest			
Surviving original fabric contributes to its intrinsic archaeological interest.			
15. Overall Condition			
Notes:			
16. Recommended for inc	clusion	Yes	
17. Date of assessment 08/12/2023			

# Hylands & Harrow Lodge

# HL1: 213 Hornchurch Road

# **Section A: General Information**

1. Name	213 Hornchurch Road	
2. UID	HL1	
3. Address	213 Hornchurch Road,	
	Hornchurch	
4. Postcode	RM12 4TF	
5. Grid Ref	TQ 52354 87401	
6a. Conservation	No	
Area		
6b. If yes, which		
CA		
7 Description (Includ	ling Asset Type)	

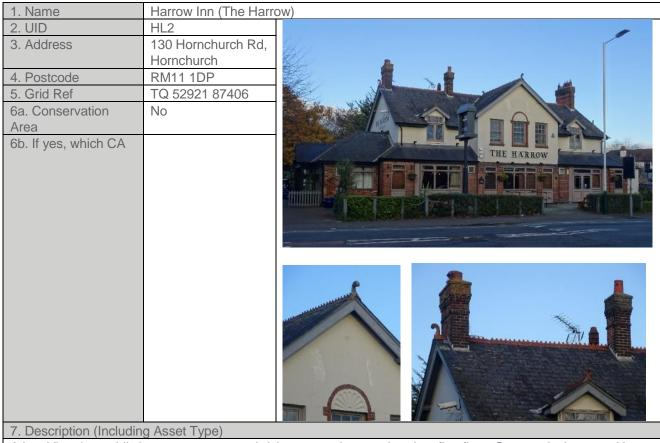
7. Description (Including Asset Type)

A large Victorian double fronted house, yellow stock brick construction. Second floor extension, second floor windows do not correspond with the ground and first floor windows, high pitched slate roof with two chimney stacks at the ridge. The historic windows and front door have segmental arch and hood moulds. Large porch with a four panelled door. Two-storey and single-storey extensions to the sides and small lean-to extension to the rear.

8. Age	1840-1913				
Exact date (if known):					
9. Authenticity	A single sig	A single significant phase with significant alterations and/or extensions			
10. Architectural and Artis	tic Interest				
		hat represents high quality design, materiality and workmanship. The e architectural composition of the building.			
11. Historic Interest (Inclue	ding Social a	Ind Communal Interest)			
An early building in the area that comprises predominantly post-war developments.					
12. Group Value					
N/A					
13. Landmark Status / Townscape Value					
N/A					
14. Archaeological Interest					
The buildings have some archaeological interest as a source of primary evidence for building techniques and					
how materials were used during the mid-nineteenth century.					
15. Overall Condition					
Notes:					
16. Recommended for inc	lusion	Yes			
17. Date of assessment 11/12/2023					

# HL2: Harrow Inn (The Harrow)

# **Section A: General Information**



A late Victorian public house, two-storeys, brick construction, rendered on first floor. Symmetrical composition with projecting central gable bay featuring three sash windows, central one with semi-circular tympanum, red brick dressing and sills, plain barge boards and terracotta finials. Side ranges with brick chimney stacks at either end, gabled wall dormers to the front, casements with top lights. Single-storey extensions to the front and side, various late twentieth century unsympathetic additions to the rear.

8. Age	1840-1913	
Exact date (if known):	1894	
9. Authenticity	A single significant phase with some alterations and/or extensions	
10. Architectural and Artis	tic Interest	
A good example of late-Victorian public house with symmetry and proportion. Despite many late additions the original form and features remain, which are of architectural interests. The roofscape is particularly attractive owing to the well-proportioned gables, frilled chimney stacks, decorative ridge tiles and terracotta finials. The shell moulding in the tympanum of the central front window is of interest.		
11. Historic Interest (Inclu	ding Social and Communal Interest)	
The Harrow was constructed on the site of an eighteenth-century inn that was rebuilt in the late nineteenth century by Ind Coope and Co, as seen in a <i>c</i> 1920s photograph. Ind, Coope & Co.'s brewery was established in 1799 and became Romford's main industry by the nineteenth century.		

The MARROW, HORNCHURCK ROAD         T2. Group Value				
N/A				
13. Landmark Status / Tow		lue I townscape value derived from its prominent location representing an		
attractive façade and roofso		townsoupe value derived normas prominent location representing an		
14. Archaeological Interest				
	tributes to	its intrinsic archaeological interest.		
	Good			
Notes:				
	16. Recommended for inclusion Yes			
17. Date of assessment		11/12/2023		

# HL3: Harrow Lodge

## Section A: General Information

1. Name	Harrow Lodge	
2. UID	HL3	
3. Address	Harrow Lodge, Hornchurch Rd, Hornchurch	
4. Postcode	RM11 1JU	
5. Grid Ref	TQ 53081 87040	
6a. Conservation Area	No	
6b. If yes, which CA		
7. Description (Including	Asset Type)	

Large two-storey white rendered building, shallow roof with infilled crown roof. Right side of the front elevation has a symmetrical arrangement of two two-storey semicircular bays with conical slated roof either side of an entrance bay accommodating projecting flat roof open porch on semicircular arch. Semicircular arched window on the first-floor central. The left side has a larger façade and a separate entrance, side entrance from east, various later additions.

8. Age	Pre-1840			
Exact date (if known):	1787	1787		
9. Authenticity	A single significant phase with some alterations and/or extensions			
10. Architectural and Artis	stic Interest			
		arge bow bays with conical roofs are of architectural interest. Both semi- Ilds on brackets which have been lost.		
11. Historic Interest (Inclu	ding Social a	and Communal Interest)		
building was a public libra	ry from 1936	Fighteenth century derivation. It was damaged by fire in 1858. The 5 to 1967, and suffered bomb damaged in 1944. The building has a in the life of Hornchurch and is one of a few pre-nineteenth century		
12. Group Value				
N/A				
13. Landmark Status / To	wnscape Va	lue		
0		e as a standalone large historic building within Harrow Lodge Park. The ar bays contribute to its landmark quality.		
14. Archaeological Interes	st			
There is potential for archaeological value from the remaining late-eighteenth century fabric within the building. Considering the various fire damage and change of use over the centuries, surviving features and planforms are of archaeological interest.				
15. Overall Condition Good				
Notes:				
16. Recommended for inc	clusion	Yes		
17. Date of assessment 11/12/2023				

# HL4: The Crown, Roneo Corner

## **Section A: General Information**



A large two-storey public house, symmetrical composition with two pronounced gables in gambrel form and double-height bays, small end gables with apex stacks and two smaller ridge stacks, all rendered. Central section has three ground floor bays and flanking doors under a simple entablature with fascia to the front, three flat dormers aligned with the ground floor bays. Timber casements and hopers. Originally a large catslide roof to the rear which has been replaced with various additions.

8. Age	1914-1947		
Exact date (if known):	1930		
9. Authenticity	A single significant phase with some alterations and/or extensions		
10. Architectural and Artis	tic Interest		
5	nd well-proportioned façade articulated with the gambrel shaped gables and series of ex stacks are also of interest.		
11. Historic Interest (Inclu	ding Social and Communal Interest)		
The existing building was constructed on the site of an earlier public house form early eighteenth century called The Crown Inn. The public house has some communal value as an important social space for the surrounding community to meet and interact.			
12. Group Value			

## N/A

# 13. Landmark Status / Townscape Value

It is a substantial building that fronts onto a busy intersection in Romford. The large façade and attractive composition provides considerable landmark quality.

# 14. Archaeological Interest

Limited archaeological interest as evidence of 1930s construction and materials.

15. Overall Condition	Good	
Notes:		
16. Recommended for inclusion		Yes
17. Date of assessment		11/12/2023

# Marshalls & Rise Park

# MRP1: 75 Main Road

#### **Section A: General Information**

1. Name	75 Main Road	
2. UID	MRP1	
3. Address	75 Main Road, Romford	
4. Postcode	RM2 5EL	
5. Grid Ref	TQ 52487 89828	
6a. Conservation Area	Yes	
6b. If yes, which CA	Gidea Park Conservation	
	Area	
7. Description (Including	Asset Type)	

Two-storey house of brick construction, T-shaped planform with a cross gabled tiled roof and sprocketed eaves. Ground floor main range with red brick ground floor, which appear to be a later insertion, cross wing of yellow stock bricks. First floor rendered with applied timbers, panels of coarse decorative plasterwork, cross wing on the left side has herringbone brick nogging between timbers and oriel window on first floor. Large brick chimney stack to the west elevation. Ground floor is much altered, large two storey flat roof extension to the rear.

Section D - Assessment					
8. Age	1840-1913				
Exact date (if known):	1910				
9. Authenticity	A single sig	nificant phase with some alterations and/or extensions			
10. Architectural and Artistic Interest					
Traditional Old English style building with some attractive decoration and detailing. Despite many alterations the overall form and architectural character is preserved.					
11. Historic Interest (Inclu	11. Historic Interest (Including Social and Communal Interest)				
The building was originally designed and built for the 1910 White City Japan-British Exhibition and re-erected at					
Gidea Park in the same year as part of a competition and exhibition of houses in the Gidea Park Garden					
Suburb.					
12. Group Value					
The building shares group value with the 1910 Gidea Park Exhibition houses and also with the historic					
buildings on Main Road.					
13. Landmark Status / Townscape Value					
The house has a prominent presence in the streetscene due to its attractive detailing and roofscape. It adds to					
the variety of buildings along the Main Road.					
14. Archaeological Interest					
Some archaeological interest as evidence of early twentieth century advances in construction techniques.					
15. Overall Condition	Good				
Notes:					
16. Recommended for inc	clusion	Yes			
17. Date of assessment		26/01/2024			

# **MRP2: Harefield Manor Hotel**

#### **Section A: General Information**

1. Name	Harefield Manor Hotel	
2. UID	MRP2	
3. Address	Main Road, Romford	
4. Postcode	RM1 3DL	
5. Grid Ref	TQ51754 89390	
6a.	No	
Conservation		
Area		
6b. If yes, which		PARENTE PARENT
CA		
7. Description (Inc	luding Asset Type)	KAN DE KAN

Prominent Victorian red brick building at the corner between Pettits Lane and Main Road. Main elevation on Pettits Lane with central projecting cross gable with mock Tudor applied timber framing. Pair of ogee fourcentred arches at ground floor with the main entrance to the hotel and large oriel window at first floor. The three bays at the left side of the central gable have sash windows of simple design at ground and first floor, one dormer of traditional design. Projecting bay window on the right side. The façade on Main Road is now almost completely concealed by an early 21<sup>st</sup> century flat roof extension. Two projecting gables with mock Tudor timber framing facing Main Road. Projecting double height bay on the right side. String course above ground floor windows and along the extension parapet have decorated brick tiles. Tile roof with crested ridge tiles. Three substantial chimney stacks. All windows are later replacement.

8. Age	1840-1913		
Exact date (if known):	1881		
9. Authenticity	A single significant phase with some alterations and/or extensions		
10. Architectural and Artistic Interest			
A prestigious house on the corner of Main Road and Pettits Lane, this building has a unique and attractive architectural design. Details such as the gauged brickwork and mouldings in the door surround, the flower detailing and the stained glass are all retained from the original design and add greatly to the architectural value of the building. The chimneys, ridge tiles and dormer windows also add to the character and significance.			
11. Historic Interest (Including Social and Communal Interest)			
12. Group Value			
13. Landmark Status / Townscape Value			
The building occupies a prominent position at the corner of Main Road and Pettits Lane and is of townscape			
merit.			
14. Archaeological Interest			

Some archaeological value from the surviving original fabric.		
15. Overall Condition	Good	
Notes:		
16. Recommended for inclusion		Yes
17. Date of assessment		19/01/2024

## MRP3: Raphael's Park

#### **Section A: General Information**

1. Name	Raphael's Park		
2. UID	MRP3		
3. Address	Romford		
4. Postcode	RM2 5EB		
5. Grid Ref	TQ 51954 89799		
6a. Conservation Area	Yes		
6b. If yes, which CA	Gidea Park Conservation Area		
7. Description (Includin	7. Description (Including Asset Type)		
		nd parkland of former mansion of Gidea Hall. Named after Sir ea Hall Estate in 1897 and donated the park to Romford Urban	

#### Section B – Assessment

District Council in 1904.

8 4 3 9	Dro 1940
8. Age	Pre-1840
Exact date (if known):	
9. Authenticity	A single significant phase with significant alterations and/or extensions
10. Architectural and Artis	
pond was created as part its length and the circular of the pond was laid align	north end of the park is of architectural interest. Named after its distinct shape, the c of the formal garden designed by John Eyles. Currently tennis courts laid out along basin at the north end accommodates a children's playground. The straight channel ning the north-south axis of the former house. Inding Social and Communal Interest)
~	Hall was rebuilt in 1720 by Sir John Eyles, who commissioned the lake and the former
grounds of the Hall was la 1802 by the Benyon fami Areas. Richard Benyon e to a serpentine form (177 design the bridge now kn purchased in 1897 by Sir 15 acres of land (includin public park on the west si Council later bought the S 18th century park, includi	andscaped including the 'Spoon Pond'. The estate was owned between 1745 and ly, who are historically associated with Cranham and North Ockendon Conservation nlarged the park in the 1770s, creating a less formal layout and the lake was widened 7 map by Chapman & André shows the new form). He commissioned James Wyatt to own as Black's Bridge (Grade II listed). The Gidea Hall estate north of Main Road was Herbert Raphael; he had founded Romford Golf Club in 1894 and, in 1902, donated g Black's Canal, and now Raphael Park) to Romford Urban District Council for a de of the estate. It was the first public park to be opened in the Borough in 1904. The Spoon Pond and another 16 acres, and Raphael Park retains other features of the ng the Pleasure Grounds and the site of the former vineyards.
12. Group Value	
Strong group value with t listed Black's Bridge.	he remaining features of former Gidea Hall, James Wyatt, Black's Canal and Grade II

13. Landmark Status / Townscape Value

Makes an important contribution to the character and appearance of Gidea Park Conservation Area. It is closely related to the townscape at Parkway. The open space and surviving historic features of Raphael Park make it a distinctive space.			
14. Archaeological Interest			
Not known			
15. Overall Condition	Good		
Notes:	Considerable local historic interest, social and communal value, and important contribution to the local townscape and sub-urban character.		
16. Recommended for inclusion		Yes	
17. Date of assessment		12/02/2024	

## MRP4: 1 Meadway, Romford

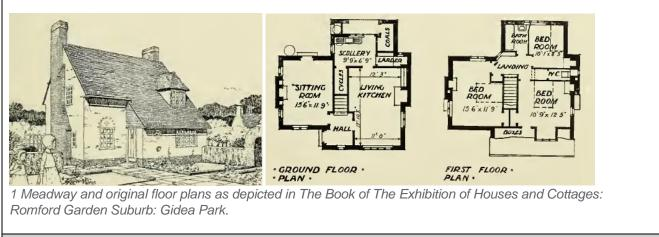
#### **Section A: General Information**

1. Name	1 Meadway, Romford		
2. UID	MRP4		
3. Address	1 Meadway, Romford		
4. Postcode	RM2 5NU		
5. Grid Ref	TQ 52011 90215		
6a. Conservation Area	Yes		
6b. If yes, which CA	Gidea Park		
	Conservation Area		
	7. Description (Including Asset Type)		
	1911 Gidea Park Estate Exhibition House. Small two-storey cottage, brick construction, lime washed except the large axial chimney stacks with broad bases. Two two-storey rear projections, deeper one being a later addition		
with a hipped end and dormers to the rear and side. Prominent catslide roof to the front covering projecting			

#### Section B – Assessment

single-storey element with hipped dormer above.

0.4.55	Observe or item	
8. Age	Choose an item.	
Exact date (if known):		
9. Authenticity	Choose an item.	
10. Architectural and Artis	tic Interest	
Architectural interest as a simple Arts & Crafts style cottage, with stock brick cavity walls. The tall red brick chimney stacks, prominent catslide roof and single front dormer are attractive elements providing a cottage-like character. Timber gates and hedges to the front further complements its character. The later two-storey extension to the rear has diluted its original design concept as a small cottage, but this remains legible in the front elevation.		
11. Historic Interest (Inclu	ding Social and Communal Interest)	
McCurdy and Tudor Walte and cottages as the nucle	M.P. bought the Gidea Hall estate. In 1910 he joined with two other M.P.s, Charles ers, to form Gidea Park Ltd. In 1911 Gidea Park Ltd. opened an exhibition of houses us of the 'Romford Garden Suburb. By 1912 159 houses and cottages had been built ally designed by more than 100 architects, mostly in a vernacular style and some with luence.	
The building was constructed as one of the Class II cottages in the 1911 competition and exhibition (catalogue no. 291) in the Gidea Park Garden Suburb. It won the second prize in the Class II cottage design category. It was designed by architect Herbert Arthur Welch and built by W.Moss & Sons. Herbert Arthur Welch designed a number of houses on Wandsworth Walk and Coleridge Walk and other streets in the Hampstead Garden Suburb.		
The properties on Meadway are generally small and of an architecturally distinguished cottage style fronting onto broad verges and lawn. The houses on Meadway retain the best impression of how the streets would originally have appeared in the estate. Therefore, they make an important contribution to the special interest of Gidea Park Conservation Area.		



## 12. Group Value

The building shares strong group value with the 1911 Exhibition properties on Meadway and within Gidea Park Estate.

#### 13. Landmark Status / Townscape Value

The building is of considerable townscape merit and contributes positively to the character and appearance of the Gidea Park Conservation Area.

14. Archaeological Interest			
Some archaeological inte	Some archaeological interest in its original fabric		
15. Overall Condition	Good		
Notes:			
16. Recommended for inclusion		Yes	
17. Date of assessment		28/03/2024	

## MRP5: 36 Meadway, Romford

#### **Section A: General Information**

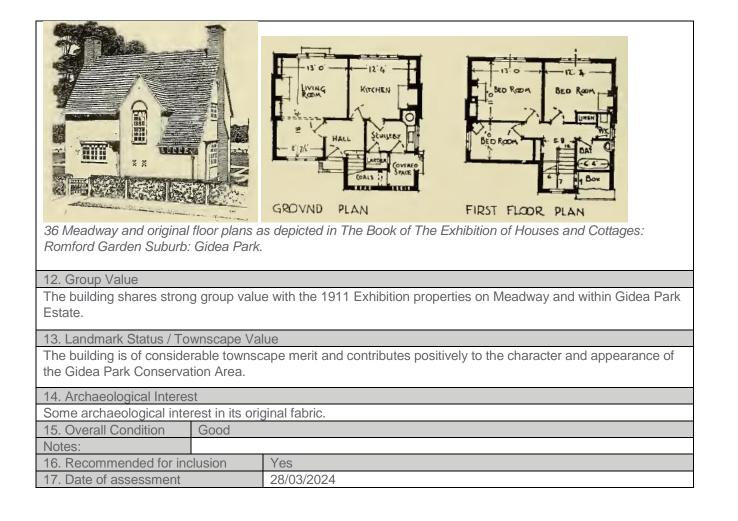
1. Name	36 Meadway, Romford	d	
2. UID	MRP5		
3. Address	36 Meadway, Romford		
4. Postcode	RM2 5NU		
5. Grid Ref	TQ 52187 90305		
6a. Conservation Area	Yes		
6b. If yes, which CA	Gidea Park Conservation Area		
7. Description (Including	7. Description (Including Asset Type)		
1911 Gidea Park Estate Exhibition House. Small two-storey cottage constructed of stock bricks, roughcast			

1911 Gidea Park Estate Exhibition House. Small two-storey cottage constructed of stock bricks, roughcast rendered exterior except the axial chimney breasts and stacks. Tall pitched roof, catslide roof to the front next to a one-an-a-half storey gable projection containing the staircase. Unsympathetic flat roof garage to the front.

## Section B – Assessment

8. Age	1840-1913			
Exact date (if known):	1911			
9. Authenticity				
10. Architectural and Artis				
	s & Crafts style cottage that retains its original form and character. The tall red brick			
	le including a semi-circular arched window and the front catslide contribute to its			
	rage to the front detracts from its architectural interest.			
	ding Social and Communal Interest)			
In 1897 Herbert Raphael M.P. bought the Gidea Hall estate. In 1910 he joined with two other M.P.s, Charles				
2	McCurdy and Tudor Walters, to form Gidea Park Ltd. In 1911 Gidea Park Ltd. opened an exhibition of houses			
and cottages as the nucleus of the 'Romford Garden Suburb. By 1912 159 houses and cottages had been built				
for the exhibition, individually designed by more than 100 architects, mostly in a vernacular style and some with				
a clear Arts and Crafts inf	luence.			
1 Meadway was constructed as one of the Class II cottages in the 1911 competition and exhibition (catalogue				
no. 273) in the Gidea Park Garden Suburb. It won the first prize in the Class II cottage design category. It was				
designed by architect C.	M. Crickmer and built by H. Hurst. Crickmer was involved in the contemporary Garden			
Suburb projects and also	designed a number of houses in Hampstead Garden Suburb, Letchworth Garden City			
and Welwyn Garden City.				
, , ,				

The properties on Meadway are generally small and of an architecturally distinguished cottage style fronting onto broad verges and lawn. The houses on Meadway retain the best impression of how the streets would originally have appeared in the estate. Therefore, they make an important contribution to the special interest of Gidea Park Conservation Area.



## MRP6: 40 Parkway

#### **Section A: General Information**

1. Name	40 Parkway		
2. UID	MRP6		
3. Address	40 Parkway,	a is ii	
	Romford		
4. Postcode	RM2 5NT		
5. Grid Ref	TQ 52018 90144		
6a. Conservation	No		
Area			
6b. If yes, which CA			
	7. Description (Including Asset Type)		
		ighcast rendered exterior. Two two-storey projecting ranges either	

Two-storey house of brick construction, roughcast rendered exterior. Two two-storey projecting ranges either side of a large catslide roof over the central entrance porch, a dormer above and a tall octagonal central chimneystack. Left side range is wider with a catslide gable whilst the right-hand side has a hipped roof with sprocketed eaves. Brick mullion windows with steel casements. Two tall end stacks. Modern single-storey rear extension.

### Section B – Assessment

9. Authenticity       A         10. Architectural and Artistic         A unique building of the 1911         Crafts influence. The overall interest. The red brick mullior         11. Historic Interest (Including 40 Park Road was one of the	A single significant phase and which is largely intact C Interest 1 Gidea Park Estate Exhibition with a high quality built, detailing and clear Arts and I form, roofscape, asymmetry and tall chimney stacks contribute to its architectural on windows and the portico are of interest and contribute to its aesthetic value. Ing Social and Communal Interest) De Class 1 houses of the 1911 competition and exhibition (catalogue no. 201) in the . It was designed by architects Forbes & Tate and the builders King & Sons.
10. Architectural and Artistic A unique building of the 1911 Crafts influence. The overall interest. The red brick mullior 11. Historic Interest (Including 40 Park Road was one of the	c Interest 1 Gidea Park Estate Exhibition with a high quality built, detailing and clear Arts and I form, roofscape, asymmetry and tall chimney stacks contribute to its architectural on windows and the portico are of interest and contribute to its aesthetic value. Ing Social and Communal Interest) The Class 1 houses of the 1911 competition and exhibition (catalogue no. 201) in the
A unique building of the 1911 Crafts influence. The overall interest. The red brick mullior 11. Historic Interest (Including 40 Park Road was one of the	1 Gidea Park Estate Exhibition with a high quality built, detailing and clear Arts and I form, roofscape, asymmetry and tall chimney stacks contribute to its architectural on windows and the portico are of interest and contribute to its aesthetic value. Ing Social and Communal Interest) De Class 1 houses of the 1911 competition and exhibition (catalogue no. 201) in the
Crafts influence. The overall interest. The red brick mullion 11. Historic Interest (Including 40 Park Road was one of the	I form, roofscape, asymmetry and tall chimney stacks contribute to its architectural on windows and the portico are of interest and contribute to its aesthetic value. ng Social and Communal Interest) ne Class 1 houses of the 1911 competition and exhibition (catalogue no. 201) in the
interest. The red brick mullior 11. Historic Interest (Including 40 Park Road was one of the	on windows and the portico are of interest and contribute to its aesthetic value. ng Social and Communal Interest) ne Class 1 houses of the 1911 competition and exhibition (catalogue no. 201) in the
11. Historic Interest (Including 40 Park Road was one of the	ng Social and Communal Interest) The Class 1 houses of the 1911 competition and exhibition (catalogue no. 201) in the
40 Park Road was one of the	e Class 1 houses of the 1911 competition and exhibition (catalogue no. 201) in the
Gidea Park Garden Suburb.	. It was designed by architects Forbes & Tate and the builders King & Sons.

40 Park Road and original floor plan in The Book of The Exhibition of Houses and Cottages Romford Garden Suburb Gidea Park.

The properties on Parkway are architecturally distinguished and designed with a rural charm due to their position fronting onto Raphael Park. In 1897 Herbert Raphael M.P. bought the Gidea Hall estate. In 1910 he joined with two other M.P.'s, Charles McCurdy and Tudor Walters, to form Gidea Park Ltd. In 1911 Gidea Park Ltd. opened an exhibition of houses and cottages as the nucleus of the 'Romford Garden Suburb. By 1912 159 houses and cottages had been built for the exhibition, individually designed by more than 100 architects, mostly in a vernacular style and some show clear Arts and Crafts influence.

## 12. Group Value

The building shares strong group value with the 1911 Exhibition Houses on Parkway and within Gidea Park Estate.

13. Landmark Status / Townscape Value

The building is of considerable townscape merit and contribute positively to the character and appearance of the Conservation Area.

14. Archaeological Interest

Some archaeological interest as evidence of early twentieth century advances in construction techniques.			
15. Overall Condition Good			
Notes:			
16. Recommended for inclusion		Yes	
17 Date of assessment		26/01/2024	

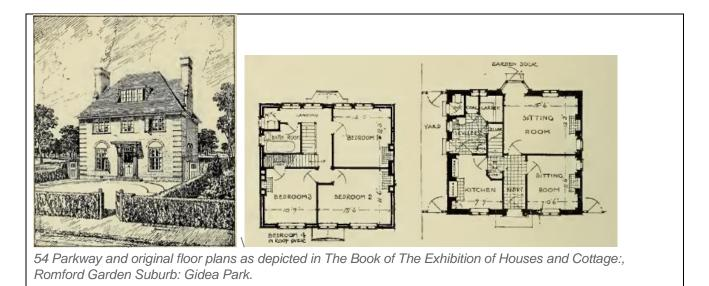
# MRP7: 54 Parkway, Romford

#### **Section A: General Information**

1. Name	54 Parkway, Romford		
2. UID	MRP7		
3. Address	54 Parkway, Romford		
4. Postcode	RM2 5PA		
5. Grid Ref	TQ 51952 90222		
6a. Conservation Area	Yes		
6b. If yes, which CA	Gidea Park Conservation Area		
7. Description (Including Asset Type)			
1911 Gidea Park Estate Exhibition House, two storeys plus attic, brown brick in Flemish bond. Tiled hipped roof			

1911 Gidea Park Estate Exhibition House, two storeys plus attic, brown brick in Flemish bond. Tiled hipped roof with a large front dormer, tall and wide flanking chimney stacks. Three-bay façade with central doorway, original semi-circular red brick arch and rendered tympanum to the left and central door with flat canopy. Square bay window to the right is a later addition.

8. Age	1840-1913	
Exact date (if known):	1911	
9. Authenticity	A single significant phase with some alterations and/or extensions	
10. Architectural and Artis	stic Interest	
Part of the 1911 Gidea Park Estate Exhibition and a good example of vernacular style architecture with an Arts and Crafts influence. The tall roofscape is framed with two tall brick chimney stacks and a well-proportioned dormer to the front. The red brick semi-circular window heads both to the front and sides are of interest. <i>The Book of The Exhibition of Houses and Cottages: Romford Garden Suburb: Gidea Park</i> describes it as 'symmetrical and simple character'. Unfortunately, the original square plan and symmetrical façade has been undermined by the bay window to the right, a two-storey rear extension and a single storey extension.		
	ding Social and Communal Interest)	
In 1897 Herbert Raphael M.P. bought the Gidea Hall estate. In 1910 he joined with two other M.P.s, Charles McCurdy and Tudor Walters, to form Gidea Park Ltd. In 1911 Gidea Park Ltd. opened an exhibition of houses and cottages as the nucleus of the 'Romford Garden Suburb. By 1912 159 houses and cottages had been built for the exhibition, individually designed by more than 100 architects, mostly in a vernacular style and some with a clear Arts and Crafts influence.		
The building was constructed as one of the Class 1 houses of the 1911 competition and exhibition (catalogue no. 208) in the Gidea Park Garden Suburb. It was designed by architect Geoffrey Lucas and built by W.Moss & Sons. It won the first prize in the Class 1 (lager houses) category.		
The properties on Parkway are architecturally distinguished and of rural charm as the houses front onto Raphael Park.		



#### 12. Group Value

The building shares strong group value with the 1911 Exhibition Houses on Parkway and within Gidea Park Estate.

#### 13. Landmark Status / Townscape Value

The building is of considerable townscape merit and contributes positively to the character and appearance of the Gidea Park Conservation Area.

14. Archaeological Interest			
Some archaeological interest in its original fabric			
15. Overall Condition	Good		
Notes:			
16. Recommended for inclusion		Yes	
17. Date of assessment		28/03/2024	

## MRP8: Marshalls Park Lower School

#### **Section A: General Information**

1. Name	Marshalls Park Lower School		
2. UID	MRP8	Will Still	
3. Address	Marshalls Park School,	STATISTICS NOT AND STREET	
	Pettits Ln, Romford		
4. Postcode	RM1 4EH	Aspents V 1	
5. Grid Ref	TQ 51383 90138		
6a. Conservation Area	No		
6b. If yes, which CA			
7. Description (Including Asset Type)			

Two-storey school comprising brick ranges with hipped roof, U-shaped planform around a quad, various modern additions to the rear. The main range fronting on to Petits Lane has a wide symmetrical elevation comprising a three-bay central section and three bays on each side. The central section is articulated by full-height pilasters with stone capitals and a stone string course; the central bay contains a glazed entrance bay surmounted with semi-circular key-stoned arch. Brick panelling and parapet along entire elevation with stone capping. Side wings have entrances towards the front with stone surrounds. Square plan house with hipped roof and symmetrical frontage to front of school site, possibly an old school master's house. Several large modern buildings to the north of the main school buildings.

0	1011101		
8. Age	1914-1947		
Exact date (if known):	1936		
9. Authenticity	A single significant phase with some alterations and/or extensions		
10. Architectural and Artis	stic Interest		
The original buildings are good examples of inter-war, large scale school buildings of an austere design. The layout of the buildings, regular bay formation and fenestration are important to its overall character. The stone-topped pediment and string course on the central bay give the building a strong horizontal emphasis. The brick detailing along the length of the building a particularly strong feature and makes a significant contribution to the building's architectural and aesthetic interest. Also, the brick and stone pilasters at each end of the frontage and flanking the main entrance contribute to its interest. All windows are modern.			
11. Historic Interest (Inclu	ding Social a	and Communal Interest)	
Local Historic and social interest. Marshalls Park School was opened in 1936 and was known as Pettits Senior Council. In 1973, it merged with the Romford County Technical School on and became Marshalls Park Comprehensive. The school was spread over two sites on Pettits Lane and Havering Drive for a time; however, in 1999 it was consolidated to the site on Pettits Lane.			
12. Group Value			
The school buildings and	the School F	louse share strong group value between them.	
13. Landmark Status / Townscape Value			
The school has considerable local landmark qualities owing to its scale and symmetry. The school and school house make a strong positive contribution to the street scene along Pettits Lane.			
14. Archaeological Interest			
Some archaeological interest in the original fabric illustrating 1930s construction techniques.			
15. Overall Condition	ndition Good		
Notes:			
16. Recommended for inc	clusion	Yes	
17. Date of assessment		26/01/2024	

## **MRP9: Victoria Centre**

#### **Section A: General Information**

1. Name       Victoria Centre         2. UID       MRP9         3. Address       Pettits Lane, Romford         4. Postcode       RM1 4HP         5. Grid Ref       TQ51681 89486         6a.       No         Conservation       Area         6b. If yes, which CA       If yes, which CA
3. Address       Pettits Lane, Romford         4. Postcode       RM1 4HP         5. Grid Ref       TQ51681 89486         6a.       No         Conservation Area       No         6b. If yes, which CA       If yes, which CA
4. Postcode       RM1 4HP         5. Grid Ref       TQ51681 89486         6a.       No         Conservation       Area         6b. If yes, which CA       If yes, which CA
5. Grid Ref       TQ51681 89486         6a.       No         Conservation       Area         6b. If yes, which       CA
6a.       No         Conservation       Area         6b. If yes, which CA       Image: CA
Conservation Area       Conservation Area       Conservation Area       Conservation Area         6b. If yes, which CA       CA       CA       CA
Area       6b. If yes, which CA
6b. If yes, which CA
7 Description (Including Asset Type)
7. Description (Including Asset Type)
The Hospital includes the original 1888 Victorian building and the later 1930s addition to the north of the site.
The Victorian element is a one and a half storey symmetrical brick building with a three bays central block and cross gables ends fronting the road. The central block has a central entrance flanked by timber frame sash

The Victorian element is a one and a half storey symmetrical brick building with a three bays central block and cross gables ends fronting the road. The central block has a central entrance flanked by timber frame sash windows under a porch with timber pilasters. Three dormers in roof of front elevation, with timber detailing on all gables. The two gabled wings also have decorative timber framing and large timber frame sash windows with decorated timber awning box. Plain tiled pitched roof with two chimney stacks. The 1939 extension is a three storey red brick construction with prominent stone horizontal bands, with a flat roof. Narrow front elevation fronting the road, with main entrance covered by a cantilevered canopy and a twisted vertical stone feature above which is likely to have originally held a flag pole.

8. Age	1840-1913		
Exact date (if known):	1888 and 1939		
9. Authenticity	The asset is of multiple significant phases		
10. Architectural and Artis	10. Architectural and Artistic Interest		
The building is considered to be of local heritage interest for both its architectural and townscape value. The site is a good example of both small scale Victorian architecture and modernist art deco detailing and styling. The original Victorian element is easily distinguishable, enabling the observer to read the different stages in the development of the site. The Art Deco extension is of strong modernist style and is dominated by the horizontality of the red brick and stone courses and the strong vertical emphasis created by the elegant narrow, yet tall front elevation. Detailing			

on the building is in keeping with the Art Deco style; the cantilevered canopy and entrance is typical of art deco buildings, as is the twisted stone feature above.

11. Historic Interest (Including Social and Communal Interest)

The Victoria Centre was opened in 1888 as a cottage hospital on a site donated by William Mashiter, the head of a prominent Romford family in commemoration of Queen Victoria's Jubilee. It served the towns of Romford, Hornchurch, Havering, Upminster and Dagenham, as well as their adjoining districts. It was extended numerous times over the year, including with the construction of the three storey extension to the north of the site in 1939. It has been in use as hospital until the 1980s and it is still in use as health centre.

12. Group Value

The complex of buildings around Victoria Cottage Hospital share group value between each other and with the Romford Community Health Centre on Main Road which was built as an annex to the hospital.

13. Landmark Status / Townscape Value

The bulk, size and massing of the building, as well as the strong architectural style means that the building has strong presence within the street scene; the road is largely residential with interwar suburban housing, and is flanked by the one and half storey Victorian 'Cottage Hospital' meaning that it contrasts its setting in both scale, style.

14. Archaeological Interest

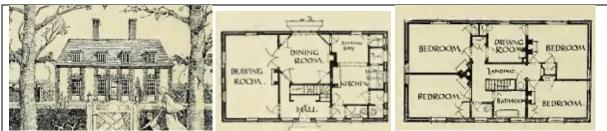
14. Archaeological Interest			
Some archaeological value from the surviving original fabric.			
15. Overall Condition	Poor		
Notes:			
16. Recommended for inclusion		Yes	
17. Date of assessment		19/01/2024	

# MRP10: Reed Pond House, 23 Reed Pond Walk

### **Section A: General Information**

1. Name	Reed Pond House, 23 Reed Pon	d Walk
2. UID	MRP10	
3. Address	23 Reed Pond Walk, Romford	
4. Postcode	RM2 5PB	
	TQ 51984 90417	
5. Grid Ref		
6a. Conservation Area	Yes	
	Gidea Park Conservation Area	
6b. If yes, which CA	Gidea Park Conservation Area	
7. Departmention (Includin		
7. Description (Including		round floor with the second storey contained within
the pantile mansard roo windows to ground floo details over the ground	of. Flat top Georgian style dormers r. The elevations feature red brick	round floor with the second storey contained within with 6-over-6 sash windows, and 9-over-9 sash detailing forming recessed panels with keystone (bullseye) windows between outer ground floor

8. Age	1840-1913		
Exact date (if known):	1911		
9. Authenticity	A single significant phase with some alterations and/or extensions		
10. Architectural and Artis	tic Interest		
shows influence of Reger horizontal emphasis. The architectural and aesthetic de boeuf windows are als	911 Gidea Park Estate Exhibition that does not represent the vernacular tradition but acy Revival architecture. The flat mansard roof and wider elevation creates a strong tiled mansard roof and Classically proportioned fenestration contribute to its c interest. The yellow and red brick detailing, key-stoned window arches and the <i>Oeil</i> o of interest. <i>The Book of The Exhibition of Houses and Cottages Romford Garden</i> ghts the high ratio between the floor area and length of the elevations. The loss of the s is regrettable.		
11. Historic Interest (Inclu	ding Social and Communal Interest)		
23 Reed Pond Walk was one of the Class 1 houses of the 1911 competition and exhibition (catalogue no. 244) in the Gidea Park Garden Suburb. It was designed by architect Clough William-Ellis and the builder was Ellen Bros.			



23 Reed Pond Walk and original floor plan in The Book of The Exhibition of Houses and Cottages Romford Garden Suburb Gidea Park.

Reed Pond Walk is one of the roads which is most architecturally distinguished in the Conservation Area. In 1897 Herbert Raphael M.P. bought the Gidea Hall estate. In 1910 he joined with two other M.P.'s, Charles McCurdy and Tudor Walters, to form Gidea Park Ltd. In 1911 Gidea Park Ltd. opened an exhibition of houses and cottages as the nucleus of the 'Romford Garden Suburb. By 1912 159 houses and cottages had been built for the exhibition, individually designed by more than 100 architects, mostly in a vernacular style and some show clear Arts and Crafts influence.

#### 12. Group Value

The building shares strong group value with the 1911 Exhibition Houses within Gidea Park Estate and particularly those original houses in Reed Pond Walk.

13. Landmark Status / Townscape Value

The building is of considerable townscape merit and contribute positively to the character and appearance of the Conservation Area.

|--|

Some archaeological interest as evidence of early twentieth century advances in construction techniques.			
15. Overall Condition	Good		
Notes:			
16. Recommended for inclusion		Yes	
17. Date of assessment		26/01/2024	

# MRP11: 29 Reed Pond Walk

#### **Section A: General Information**

1. Name	20 Road Road Walk		
	29 Reed Pond Walk		
2. UID	MRP11		
3. Address	29 Reed Pond Walk,		
	Romford		
4. Postcode	RM2 5PH		
5. Grid Ref	TQ 52023 90426		
6a. Conservation Area	Yes		
6b. If yes, which CA	Gidea Park		
	Conservation Area		
Description (Including A	sset Type)		
		k with colour washed exterior. Tall hiped roof and a substantial	
		himney to the rear, three small hipped dormers to the west and	

one to the east. Entrance in the west side elevation through a brick doorcase in Georgian style. Casement

Section B – Assessment

windows, air bricks blow the eaves.

8. Age	1840-1913		
Exact date (if known):	1911		
9. Authenticity	A single significant phase and which is largely intact		
10. Architectural and Artis	stic Interest		
The building represents o	ne of the unique buildings of the 1911 Gidea Park Estate Exhibition and a fine		
example of vernacular for	m and detailing with clear Arts and Crafts influence. The tall roofscape featuring a		
bold chimney stack to the	front and small dormers to the side contributes to its architectural and aesthetic		
value. The Book of The E	Exhibition of Houses and Cottages Romford Garden Suburb Gidea Park described it as		
a high-quality sub-urban h	nouse with an economical square plan.		
11. Historic Interest (Inclu	ding Social and Communal Interest)		
29 Reed Pond Walk was	one of the Class 1 houses of the 1911 competition and exhibition (catalogue no. 241)		
in the Gidea Park Garden	Suburb. It was designed by architect Edwin Gunn and the builder was F.W. Jarvis.		
29 Reed Pond Walk an	nd original floor plan in The Book of The Exhibition of Houses and Cottages Romford Garden Suburb Gidea Park.		

Reed Pond Walk is one of the roads which is most architecturally distinguished in the Conservation Area. In 1897 Herbert Raphael M.P. bought the Gidea Hall estate. In 1910 he joined with two other M.P.'s, Charles McCurdy and Tudor Walters, to form Gidea Park Ltd. In 1911 Gidea Park Ltd. opened an exhibition of houses and cottages as the nucleus of the 'Romford Garden Suburb. By 1912 159 houses and cottages had been built for the exhibition, individually designed by more than 100 architects, mostly in a vernacular style and some show clear Arts and Crafts influence.

12. Group Value

The building shares strong group value with the 1911 Exhibition Houses within Gidea Park Estate and particularly those original houses in Reed Pond Walk.

13. Landmark Status / Townscape Value

The building is of considerable townscape merit and contribute positively to the character and appearance of the Conservation Area. The tall roof and bold chimney stack dominate the roofscape of this part of Reed Pond Walk.

14. Archaeological Interest			
Some archaeological interest as evidence of early twentieth century advances in construction techniques.			
15. Overall Condition	Good		
Notes:			
16. Recommended for inclusion Yes		Yes	
17. Date of assessment		26/01/2024	

## MRP12: 31 Reed Pond Walk, Romford

#### **Section A: General Information**

1. Name	31 Reed Pond Walk	
2. UID	MRP12	
3. Address	31 Reed Pond Walk,	
	Romford	
4. Postcode	RM2 5PH	
5. Grid Ref	TQ 52038 90418	
6a. Conservation	Yes	
Area		
6b. If yes, which CA	Gidea Park	
	Conservation Area	
		a share a strain share a second share a
7. Description (Includin	g Asset Type)	
1911 Gidea Park Estat	e Exhibition House. Two	storev house, red brick construction with dark headers, L-shape

1911 Gidea Park Estate Exhibition House. Two storey house, red brick construction with dark headers. L-shape planform with large gables to front and side with four-light casements, a substantial chimneystack with multiple tiled shoulders, and a chimney stack in the main ridge. Two storey extension to the rear, two small dormers added to the attic.

8. Age	1840-1913			
Exact date (if known):	1911			
9. Authenticity	A single significant phase with some alterations and/or extensions			
10. Architectural and Artis	stic Interest			
The house is an attractive	e Arts & Crafts style house. The quality of the brickwork with dark headers is of			
architectural interest. The	overall form of the building and layout is designed to fit its position at the corner of			
Reed Pond Walk, and the	e large gable windows take advantage of the long views available. The Book of The			
Exhibition of Houses and	Cottages: Romford Garden Suburb: Gidea Park noted that 'every endeavour has			
been made to take advan	tage of these points in the massing of the salient features of the exterior to give an			
old-world charm, and to s	uit the house to its ideal situation.' The large chimney stack and partially jettied gable			
to the front are of interest	to the front are of interest. The late two-storey extension to the rear has diluted its authenticity to some extent.			
11. Historic Interest (Inclu	iding Social and Communal Interest)			
In 1897 Herbert Raphael M.P. bought the Gidea Hall estate. In 1910 he joined with two other M.P.s, Charles				
McCurdy and Tudor Walt	McCurdy and Tudor Walters, to form Gidea Park Ltd. In 1911 Gidea Park Ltd. opened an exhibition of houses			
and cottages as the nucleus of the 'Romford Garden Suburb. By 1912 159 houses and cottages had been built				
for the exhibition, individually designed by more than 100 architects, mostly in a vernacular style and some with				
a clear Arts and Crafts influence.				
31 Reed Pond Walk was one of the Class 1 houses of the 1911 competition and exhibition (catalogue no. 240)				
in the Gidea Park Garden Suburb. It was designed by architect Reginald T. Longden, who also designed 34				
Parkway, and the builder	was W. Moss & Sons. Longden won the second prize for larger properties in the			
exhibition and it is likely because of 31 Reed Pond Walk. Reed Pond Walk is one of the roads which is most				
architecturally distinguished in the Conservation Area.				

Image: Strong group value with the 1911 Exhibition Houses within Gidea Park Estate and particularly those original houses in Reed Pond Walk.				
13. Landmark Status / Townscape Value The building is of considerable townscape merit and contributes positively to the character and appearance of				
the Gidea Park Conservation Area. Owing to its location on a prominent plot and its large gables and bold				
chimney stack, it is a building of townscape value. 14. Archaeological Interest				
Some archaeological interest in its original fabric.				
15. Overall Condition Good				
Notes:	Notes:			
16. Recommended for inclusion	16. Recommended for inclusion Yes			
17. Date of assessment	17. Date of assessment28/03/2024			

# MRP13: 33 Reed Pond Walk

#### **Section A: General Information**

1. Name	33 Reed Pond Walk	
2. UID	MRP13	
3. Address	33 Reed Pond Walk,	en "Í
	Romford	
4. Postcode	RM2 5PD	
5. Grid Ref	TQ 52048 90420	
6a. Conservation Area	Yes	
6b. If yes, which CA	Gidea Park	
	Conservation Area	
7. Description (Including	g Asset Type)	
Two-storey house of bri	ck construction, roughca	st rendered exterior, tiled hipped roof. Symmetrical front
		and the second

I wo-storey house of brick construction, roughcast rendered exterior, tiled hipped roof. Symmetrical front elevation articulated with two full-height bays, two rows of small square windows in the central bay, single square window at ground floor level on either side of the bays. Lower eaves line to the flank elevations Entrance from side in a rounded recess, small two-storey range to the rear, modern single-storey extension.

8. Age	1840-1913		
Exact date (if known):	1911		
9. Authenticity	A single significant phase and which is largely intact		
10. Architectural and Artis	tic Interest		
The building represents one of the unique buildings of the 1911 Gidea Park Estate Exhibition and a fine example of vernacular form and detailing with clear Arts and Crafts influence. The symmetrically arranged elevation, articulated with two double-height canted bays with thick stone mullions, and the hipped roof with sprocketed eaves all contribute to its architectural interest. <i>The Book of The Exhibition of Houses and Cottages Romford Garden Suburb Gidea Park</i> describes it as a high-quality construction. The design intent for a smaller frontage was to provide a pleasant outlook and sunny aspect.			
	ding Social and Communal Interest)		
in the Gidea Park Garden builder was H. Hurst.	Suburb. It was designed by architects Barry Parker and Raymond Unwin, and the		
33 Reed Pond Walk an	33 Reed Pond Walk and original floor plan in The Book of The Exhibition of Houses and Cottages Romford Garden Suburb Gidea Park.		

Reed Pond Walk is one of the roads which is most architecturally distinguished in the Conservation Area. In 1897 Herbert Raphael M.P. bought the Gidea Hall estate. In 1910 he joined with two other M.P.'s, Charles McCurdy and Tudor Walters, to form Gidea Park Ltd. In 1911 Gidea Park Ltd. opened an exhibition of houses and cottages as the nucleus of the 'Romford Garden Suburb. By 1912 159 houses and cottages had been built for the exhibition, individually designed by more than 100 architects, mostly in a vernacular style and some show clear Arts and Crafts influence.

12. Group Value

The building shares strong group value with the 1911 Exhibition Houses within Gidea Park Estate and particularly those original houses in Reed Pond Walk.

13. Landmark Status / Townscape Value

The building is of considerable townscape merit and contribute positively to the character and appearance of the Conservation Area.

14. Archaeological Interest

Some archaeological interest as evidence of early twentieth century advances in construction techniques.			
15. Overall Condition Good			
Notes:			
16. Recommended for inclusion		Yes	
17 Date of assessment		26/01/2024	

# MRP14: 37 Reed Pond Walk

#### **Section A: General Information**

4 . 5.1		
1. Name	37 Reed Pond Walk	
2. UID	MRP14	
3. Address	37 Reed Pond Walk,	
	Romford	
4. Postcode	RM2 5PD	
5. Grid Ref	TQ 52073 90433	
6a. Conservation Area	Yes	
6b. If yes, which CA	Gidea Park	
	Conservation Area	
		A REAL PROPERTY AND A REAL
		Ref - Local Andrew Andrew Andrew Andrew
		All and a state of the state of
7. Description (Including	Asset Type)	
		dered and colour washed exterior. Symmetrical on plan with a

I wo-storey house of brick construction with rendered and colour washed exterior. Symmetrical on plan with a central projecting gabled bay to the front, and three gable ranges to the rear. Tiled roof, one central and two tall axial chimney stacks with rendered shafts and brick top. Front door in the projecting central gable but off-centre under a flat canopy. Multi-pane casement windows, original shutters removed.

8. Age	1840-1913		
Exact date (if known):	1911		
9. Authenticity	A single significant phase and which is largely intact		
10. Architectural and Artis	stic Interest		
example of vernacular for Houses and Cottages Ro designed to collect rainwa bicycles under the half lar stock bricks, plinths, and	The building represents one of the unique buildings of the 1911 Gidea Park Estate Exhibition and a fine example of vernacular form and detailing with clear Arts and Crafts influence. <i>The Book of The Exhibition of Houses and Cottages Romford Garden Suburb Gidea Park</i> describes various features of the property. It was designed to collect rainwater in iron tanks which connected to the scullery sink. There was space for prams and bicycles under the half landing in the Hall. Keyed Fletton bricks were used inside and outside with hand-made stock bricks, plinths, and chimney caps.		

37 Reed Pond Walk was one of the Class 1 houses of the 1911 competition and exhibition (catalogue no. 237) in the Gidea Park Garden Suburb. It was designed by architect A. Randall Wells and built by W. Moss & Sons.



37 Reed Pond Walk and original floor plan in The Book of The Exhibition of Houses and Cottages Romford Garden Suburb Gidea Park.

Reed Pond Walk is one of the roads which is most architecturally distinguished in the Conservation Area. In 1897 Herbert Raphael M.P. bought the Gidea Hall estate. In 1910 he joined with two other M.P.'s, Charles McCurdy and Tudor Walters, to form Gidea Park Ltd. In 1911 Gidea Park Ltd. opened an exhibition of houses and cottages as the nucleus of the 'Romford Garden Suburb. By 1912 159 houses and cottages had been built for the exhibition, individually designed by more than 100 architects, mostly in a vernacular style and some show clear Arts and Crafts influence.

#### 12. Group Value

The building shares strong group value with the 1911 Exhibition Houses within Gidea Park Estate and particularly those original houses in Reed Pond Walk.

#### 13. Landmark Status / Townscape Value

The building is of considerable townscape merit and contributes positively to the character and appearance of the Conservation Area.

14. Archaeological Interest

Some archaeological interest as evidence of early twentieth century advances in construction techniques.			
15. Overall Condition	Good		
Notes:			
16. Recommended for inclusion Yes			
17. Date of assessment		26/01/2024	

# Mawneys

## M1: The Church of the Good Shepherd

#### **Section A: General Information**

1. Name	The Church of the Good She	pherd
2. UID	M1	
3. Address	Redriff Rd, Collier Row	
4. Postcode	RM7 8HD	
5. Grid Ref	TQ50190 90114	
6a.	No	
Conservation		
Area		
6b. If yes, which		
CA		
		🛲 ( ) S. ( ) ( ) S. ( ) ( ) ( ) ( ) ( ) ( ) ( ) ( ) ( ) (
		- Alton
7 Description (Inc	luding Asset Type)	

7. Description (Including Asset Type)

Early twentieth century parish church in Gothic revival style, foundation stone dated 1934. Gault brick with stone dressings and pantile roof. Four bay nave with buttressed aisles, transcept and two bay chancel. Square buttressed bell and clock tower with dentilled parapet over the north transcept. Single-storey hipped-roofed porch and vestry attached to the base of the tower. Two bay chapel to the south side of the chancel. Aisle windows have five cusped lights under a flat brick arch, clerestory windows have two-light panel tracery. Five light tracery east window, flanked by buttresses. The seven light west window is partially covered by a modern church hall. The entrance porch to the west end of the north aisle has a pitched roof behind a parapet with pediment, and windows with stone mullions, entrance is set back under four-centred brick arch. The tower is of simple design, with clock faces to the east, north and west elevations and louvred bell chamber windows are of two cusped lights.

8. Age	1914-1947			
Exact date (if known):	1934			
9. Authenticity	A single significant phase and which is largely intact			
10. Architectural and Artis	tic Interest			
perpendicular manner wh features of this style are the	nple of inter-war churches designed by J. E. Newberry and C. W. Fowler in a simple ich was considered uncontroversial and well-suited to newly built suburbs. Defining ne tower with crenelations and buttresses, the elaborate tracery windows and the use contribute to the architectural interest of the church.			
	11. Historic Interest (Including Social and Communal Interest)			
The Church of the Good Shepherd was built in 1934-5 as a mission of The Church of the Ascension, creating a new parish in the north of Romford. The Church was one of the many built between the two World Wars to serve an increasing population within the town suburbs, and it is indicative of the historic development of this area. The Church also derives historic interest from its association with the architects J. E. Newberry and C. W. Fowler.				
12. Group Value				
N/A	N/A			
13. Landmark Status / To	wnscape Value			

The church occupies a prominent corner position along Collier Row Road and its bell tower serves as a			
ty.			
st			
ric provides a	an insight into early twentieth century church architecture, construction		
and craftsmanship.			
5. Overall Condition Good			
Notes:			
16. Recommended for inclusion Yes			
17. Date of assessment 19/01/2024			
	ty. st ric provides Good		

## M2: Gobions Farm

#### **Section A: General Information**

4 51		
1. Name	Gobions Farm	
2. UID	M2	
3. Address	Collier Row Road, Collier Row	ati ti
4. Postcode	RM5 2BH	
5. Grid Ref	TQ49135 90908	
6a. Conservation Area	No	
6b. If yes, which CA		
7. Description (Inc	luding Asset Type)	

Late nineteenth century farmhouse built by the Crown estate on the site of the historic Manor of Gobions. Two storey, yellow brick construction with red brick dressings, asymmetrical plan. Hipped roof covered in modern slate. Replacement uPVC sash windows. Timber porch with slate roof to the main entrance. Tall brick chimney stacks. 1899 plaque to the main elevation.

8. Age	1840-1913		
Exact date (if known):	1899		
9. Authenticity	A single significant phase with some alterations and/or extensions		
10. Architectural and Artis	tic Interest		
The building is a substant it makes a positive contrib		of traditional style and materials. Despite some unsympathetic alterations, appearance of the area.	
11. Historic Interest (Inclu	ding Social a	and Communal Interest)	
The farmhouse at Gobions Farm was built by the Crown in 1899 on land historically belonging to the Manor of Gobions, which dates back to the fourteenth century. This is one of the few surviving manor houses of the area before the extensive development of Collier Row between the end of nineteenth century and the early twentieth century. Although a later rebuild, the farmhouse is indicative of the history of large domestic buildings and land holdings in Havering and represents the presence of Crown land in the area.			
12. Group Value			
	The farmhouse shares some group value with nineteenth century Gobions Cottage along Collier Row Road which was also part of the manor of Gobions.		
13. Landmark Status / Townscape Value			
Some townscape value due to its scale and prominent chimneys.			
14. Archaeological Interest			
Some archaeological value inherent in the building's fabric providing evidence of late nineteenth century construction techniques and use of materials.			
15. Overall Condition Good			
Notes:	Notes:		
16. Recommended for inclusion Yes			
17. Date of assessment	17. Date of assessment 08/12/2023		

## M3: The Bell and Gate

#### **Section A: General Information**

1. Name	The Bell and Gate		
2. UID	M3		
3. Address	The Bell and Gate, 248 Collier Row Lane, Romford		
4. Postcode	RM5 3JB		
5. Grid Ref	TQ50011 90804		
6a. Conservation Area	No		
6b. If yes, which CA			
7. Description (Includin			
		-pile roof form perpendicular to the road. Two prominent gables	
0		low eaves to flank elevations. Lower gable-ended range to north,	
set back from front elev	vation. Three prominer	t red brick chimney stacks and small cupola to lower range. Faux	

fronting road with plain tile catslide roofs and low eaves to flank elevations. Lower gable-ended range to north, set back from front elevation. Three prominent red brick chimney stacks and small cupola to lower range. Faux timber framing and render to first floors with three four-light casement windows to front elevation. Red brick ground floor with canted bay windows with leaded lights. Central ground floor decorative window with leaded lights. Doors flanking bay windows with main entrance door to the north.

8. Age	1914-1947		
Exact date (if known):	1925		
9. Authenticity	A single significant phase and which is largely intact		
10. Architectural and Artis	tic Interest		
timber framing, timber win	good example of a 1920s public house in an Arts and Crafts style featuring faux dows with decorative leaded lights and prominent catslide roofs. Some artistic dows and stained glass. Largely unaltered front elevation.		
11. Historic Interest (Inclu	ding Social and Communal Interest)		
Historic interest as a 1920s public house rebuilt to serve the large-scale residential development of the area in the same period. Replaced an earlier public house which had been on the site since at least the late eighteenth century (known as The Bell). The pub was built in 1925 and set back from the road; historic OS maps from the late nineteenth century show the earlier building was positioned at the roadside.			
12. Group Value			
Some group value with the housing along Collier Row which was laid out during the 1920s.			
13. Landmark Status / To	wnscape Value		
Of townscape value as a large building of visual interest. Some landmark status owing to its prominent position, its scale and its visually prominent faux timbered gables.			

14. Archaeological Interes	st		
Some archaeological interest in illustrating 1920s construction techniques and craftsmanship.			
15. Overall Condition	Good		
Notes:			
16. Recommended for inclusion Yes			
17. Date of assessment		22/03/2024	

# Rainham & Wennington

## **RW1: Berwick Pond Farm**

## **Section A: General Information**

1. Name	Berwick Pond Farm	
2. UID	RW1	
3. Address	Berwick Pond Farm,	
	Berwick Pond Rd,	
	Rainham	
4. Postcode	RM13 9EJ	
5. Grid Ref	TQ 54334 83684	
6a.	No	
Conservation		
Area		
6b. If yes,	N/A	
which CA		
7. Description (I	ncluding Asset Type)	

Nineteenth century farmhouse, slated roof, yellow stock brick. Three storey central section with pitched roof, dentilled cornice, diminishing window sizes to the upper stories, central bay blind window, and large chimney stack to the east. Two-storey hipped range to the west, central projecting brick bays in all elevations, metal tierod runs n-s with 'S' wall tie pattress plate. Two-storey extension to the east, rendered, projecting two-storey bay with flat roof, terrace at roof level. Sash windows on upper floors, casements at ground level, all windows have flat arch, gauged brick lintels. Small cellar beneath the central block. Late nineteenth century single-storey service range to the rear with segmental arch windows.

8. Age	1840-1913			
0				
Exact date (if known):	N/A			
9. Authenticity	A single significant phase with some alterations and/or extensions			
10. Architectural and Ar	tistic Interest			
The building is a large r	nineteenth century farmhouse of good quality design and materiality. The overall form			
and architectural detailing	ng are of interest and aesthetic value. The extensions to the building present legible			
	and distinctive features and are illustrative of the architectural style applied to domestic			
	e periods. This contributes to its architectural interest.			
	luding Social and Communal Interest)			
As a functional farmhou	se with associated farmland and farmstead buildings, it represents the rural agrarian			
	history of Rainham. The location and orientation of the farmhouse permit an understanding of its relationship			
with the historic farm bu				
12. Group Value				
N/A				
12 Londmark Status / 7				
13. Landmark Status / 1	Townscape value			
N/A				
14. Archaeological Inter	rest			

The 1777 Chapman and Andre Map of Essex shows a group of building named as 'Berwick Ponds Farm' existed in the location of the existing building and the site may have potential to reveal information about preexisting buildings. An archaeological evaluation on the land at Berwick Ponds Farm (centred on NGR: TQ 5550 8385) in 2001 revealed multi-period archaeological features across the site. These relate to agricultural and domestic occupation of the site for middle Iron Age, pre-Roman Iron Age and the Roman period. [Crank, N. A. and Hounsell, D. (2001). Berwick Ponds Farm, Rainham, Essex: an archaeological evaluation. Hertfordshire Archaeological Trust, <u>https://doi.org/10.5284/1027265</u>]

There is also archaeological interest in the building's fabric which permits an understanding of nineteenth century construction techniques and use of materials.

15. Overall Condition	Good	
Notes:		
16. Recommended for i	nclusion	Yes
17. Date of assessment		06/12/2023

## RW2: 12 Broadway, Rainham

#### **Section A: General Information**

1. Name	12 Broadway	
2. UID	RW2	
3. Address	12 Broadway Rainham	
4. Postcode	RM13 9YL	
5. Grid Ref	TQ 52082 82240	
6a. Conservation Area	Yes	
6b. If yes, which CA	Rainham Conservation Area	SON & CO. D. SHIP CAFE AND INCOMES

7. Description (Including Asset Type)

The property forms part of the continuous frontages of eighteenth and nineteenth century shops and houses on Broadway and Upminster Road South. Dating to the late eighteenth century. Two storeys, originally brick but now rendered exterior, two sash windows on first floor with a blind window in the centre, tiled roof, a tall freestanding brick chimney stack to the right, historic shopfront possibly nineteenth century. Two unsympathetic front rooflights, alarm box at first floor and a telephone exchange cupboard in front of facade are detracting elements. Landmark quality, makes a positive contribution to the Rainham Conservation Area.

	<b>D</b> (0.10		
8. Age	Pre-1840		
Exact date (if known):	N/A		
9. Authenticity	A single significant phase and which is largely intact		
10. Architectural and Artis	stic Interest		
and well-proportioned Ge	orgian chara	ry house with nineteenth century timber shopfront. It presents a simple cter. Despite some detracting elements (front rooflights, alarm box) its ill legible and are of architectural interest. The traditional timber shopfront	
11. Historic Interest (Inclu	iding Social a	and Communal Interest)	
The building represents an eighteenth-century house in the village core that has been modified to accommodate commercial activities in the nineteenth century. The legible historic alterations and features contributes to its interest. It is one of the few early houses in the village.			
12. Group Value			
		ighteenth and nineteenth century houses and shops at the historic core listed Church of St Helen and St Giles.	
13. Landmark Status / Townscape Value			
The building contributes positively to the local townscape and streetscene.			
14. Archaeological Intere	st		
The 1777 Chapman and Andre Map of Essex shows the building. There is potential for archaeologically important details within its core, evidence of original planform and early carpentry details in the roof.			
15. Overall Condition	Good		
Notes:			
16. Recommended for inclusion Ye		Yes	
17. Date of assessment 06/12/2023		06/12/2023	

# RW3: Outbuilding to the north of The Vicarage

#### **Section A: General Information**

1. Name	Outbuilding to the north of The	Vicarage
2. UID	RW3	
3. Address	27A Broadway, Rainham	
4. Postcode	RM13 9YW	
5. Grid Ref	TQ 52036 82242	
6a.	Yes	
Conservation		
Area		BROADWAT CARS
6b. If yes, which	Rainham Conservation Area	BROADWAY
CA		
7. Description (Inc	cluding Asset Type)	
A lata aighteanth	or oorly twontieth contury buildir	a formarly a Tall Hausa and accepted with the Vicerage

A late eighteenth or early twentieth century building, formerly a Toll House and associated with the Vicarage. Now Broadway Cars. Timber framed, with brick façade on to street, tall gable with single pot chimney at apex, hipped roof to the rear, pantile roof. The façade is restored, and has various repairs. Curtilage listed to the Grade II listed Vicarage.

8. Age	Pre-1840	
Exact date (if known):	N/A	
9. Authenticity	A single significant phase and which is largely intact	
10. Architectural and Artis	stic Interest	
form. The timber frame ar a positive feature within the	nd brick faça ne streetscap	mall traditional building with a strong character and unique architectural de are of architectural interest and the chimney positioned at the apex is be. The traditional appearance of the shopfront is sympathetic.
11. Historic Interest (Inclu	ding Social a	and Communal Interest)
A historic toll house and a	ssociated wi	th the Grade II listed Vicarage.
12. Group Value		
The building is part of a group of earlier buildings in the core of Rainham including the Vicarage and Redberry both Grade II listed.		
13. Landmark Status / To	wnscape Va	lue
The building has a strong presence in the streetscene and contributes to the local townscape.		
14. Archaeological Interes	st	
Surviving original fabric contributes to its intrinsic archaeological interest which permits an understanding of timber-framing and use of traditional materials.		
15. Overall Condition	Good	
Notes:		
16. Recommended for inclusion		Yes
17. Date of assessment 06/12/2023		06/12/2023

## **RW4: The Angel Public House**

#### **Section A: General Information**

	The Areas Dublic Lie	
1. Name	The Angel Public Ho	use
2. UID	RW4	
3. Address	Broadway,	
	Rainham	
4. Postcode	RM13 9YW	
5. Grid Ref	TQ 52018 82260	
6a. Conservation	Yes	
Area		
6b. If yes, which CA	Rainham	
	Conservation Area	THE NEW ANGELINN
		and the second s
7. Description (Includi		
Constructed in 1906, I	red brick ground level v	with rendered first floor, rendered painted plinth. Near symmetrical

Constructed in 1906, red brick ground level with rendered first floor, rendered painted plinth. Near symmetrical façade on to Broadway, with two jettied gabled cross wings, west side is wider with a large venetian window at first floor, first floor central windows with gables at eaves level, central brick chimney between the two central windows. Two brick chimney stacks with projecting chimney breasts articulating the north elevation, with date plaque.

8. Age	1840-1913		
Exact date (if known):	1906		
9. Authenticity	A single significant phase and which is largely intact		
10. Architectural and Artis	tic Interest		
An attractive early twentieth century public house with strong Edwardian character and detailing. It retains its original form and features, including windows, all of which contribute to its architectural interest.			
11. Historic Interest (Including Social and Communal Interest) There are no known historic associations of interest. However, as a surviving example of an early twentieth- century public house at the northern entrance to the village is of local historic interest. As a historic public house serving the local community, it is of some communal interest. The date plaque on the north elevation reads: <i>The Angel Inn; Rebuilt 1906.</i>			
12. Group Value			

The building is attached to the Grade II listed Redberry, an early nineteenth century building. The Angel shares group value with the listed building as part of a historic and architecturally attractive streetscene. It also forms a group with The Bell; the pair of public houses either side of the northern entrance to Rainham act as the gateway to the historic centre of the village.

#### 13. Landmark Status / Townscape Value

Landmark quality due its position at the northern entrance to the village centre. The pair of red brick chimneys in the north elevation and the gables fronting the road contribute to its prominence. Its architectural interest makes a positive contribution to the local townscape.

#### 14. Archaeological Interest

Due to its age the public house is intrinsically of local archaeological interest in permitting an understanding of early twentieth century construction techniques and use of materials.

15. Overall Condition	Good	
Notes:		
16. Recommended for inclusion		Yes
17. Date of assessment		06/12/2023

## **RW5: The Bell Public House**

#### **Section A: General Information**

1. Name	The Bell Public House	9
2. UID	RW5	A Contraction of the second seco
3. Address	Broadway Rainham	
4. Postcode	RM13 9YW	
5. Grid Ref	TQ 52023 82284	
6a. Conservation Area	Yes	
6b. If yes, which CA	Rainham Conservation Area	
7. Description (Including Asset Type)		

Late-nineteenth century public house, red brick with a large two-storey timber framed porch with exposed timber framing to projecting gable. Southwest facing elevation has a large brick gable with first floor wide windows within brick surrounds, three large ground floor windows with semi-elliptical rubbed brick arches, projecting sills, and a flat arched door with decorative semi-circular canopy. West elevation three smaller and a wide window on ground floor, unsympathetic modern casements on first floor. Roofscape with tall chimneystacks. Two-storey porch has brick plinth and wooden turned balustrades supporting the first floor. Vacant at time of survey.

8. Age	1840-1913		
Exact date (if known):	N/A		
9. Authenticity	A single significant phase and which is largely intact		
10. Architectural and Artis	10. Architectural and Artistic Interest		
An attractive and elaborately composed late nineteenth century purpose built public house which has retained many of its original architectural features. It has a strong late Victorian Arts and Crafts character which contributes to its architectural and artistic interest. The highly decorative two-storey timber porch, oversailing roof and turned balustrades at ground level are of interest. The brick detailing on the southwest elevation and the semi-circular canopy are also of interest.			
11. Historic Interest (Including Social and Communal Interest)			
There are no known historic associations of interest. However, as a surviving example of a late-Victorian public house at the northern entrance to the village is of local historic interest. There is some communal value as a place where the community would have met and interacted prior to its closure.			
12. Group Value			
Forms a group with The Angel public house across the street as the gateway to the northern entrance of the historic village centre.			
13. Landmark Status / Townscape Value			
A key landmark building in a prominent location at the entrance to the village centre. High townscape value, although its current vacant state is affecting its contribution to the streetscene.			
14. Archaeological Interest			

Some archaeological value as evidence of late nineteenth century construction techniques and use of materials.

15. Overall Condition	Good	
Notes:	Currently vacant. Unsympathetic modern windows at first floor.	
16. Recommended for inclusion		Yes
17. Date of assessment		06/12/2023

# **RW6: Moor Hall**

#### **Section A: General Information**

1. Name	Moor Hall	
2. UID	RW6	
3. Address	Romford Road,	
	Aveley, South	
	Ockendon	
4. Postcode	RM15 4UU	
5. Grid Ref	TQ 55653 81296	
6a. Conservation Area	No	
6b. If yes, which CA		
7. Description (Including	Asset Type)	
No Access, telephone no	o. on the gate not in use.	Therefore, the following description is based on information in

No Access, telephone no. on the gate not in use. Therefore, the following description is based on information in the previous local list (2014)

Rendered, with hipped slate tile roof and two chimney stacks. Three bays wide, with sash and case windows above and five modern glazed doors below covered by veranda-style porch. Modern single storey extensions to side and rear with rendered walls and hipped slate tile roof.

8. Age	Pre-1840		
Exact date (if known):			
9. Authenticity	A single significant phase with some alterations and/or extensions		
10. Architectural and Artis	stic Interest		
It is a large building with a	a simple des	ign similar to other big farmhouses in the area.	
11. Historic Interest (Inclu	iding Social	and Communal Interest)	
Moor Hall belonged in 13	14 to the Kn	ights Hospitallers. The current farm house is an early nineteenth century	
		ed by open agricultural land. Moor Hall would have been associated with	
	all Farm and	is testament to the agricultural history of the area.	
12. Group Value			
N/A			
13. Landmark Status / To	wnscape Va	alue	
N/A			
14. Archaeological Interest			
There is potential for archaeological value from the remaining early-nineteenth century fabric within the building.			
15. Overall Condition	Good		
Notes:	Notes:		
16. Recommended for inc	clusion	Yes	
17. Date of assessment		11/12/2023	

# RW7: 9 to 27 Upminster Road South

## **Section A: General Information**

1. Name	9 to 27 Upminster Road Sou	uth
2. UID	RW7	
3. Address	9 to 27 Upminster Road	
	South, Rainham	
4. Postcode	RM13 9YS	
5. Grid Ref	TQ 52123 82233	
6a. Conservation	Yes	
Area		Gr HUSE OF JUN
6b. If yes, which CA	Rainham Conservation Area	
7. Description (Inclu	ding Asset Type)	
A nineteenth century	y terrace of cottages with sho	ofronts to the ground floor, rendered first floor with single

A nineteenth century terrace of cottages with shopfronts to the ground floor, rendered first floor with single glazed double hung timber sash windows, slate roofs, series of stock brick chimneys with clay pots, dentilled brick cornice.

8. Age	Pre-1840			
Exact date (if known):	N/A			
9. Authenticity	A single significant phase with some alterations and/or extensions			
10. Architectural and Artis	tic Interest			
	roofscape co	n century terrace of cottages with shopfronts on the street. The uniformity intribute to its architectural interest. The traditional timber shopfronts, signage, are of interest.		
11. Historic Interest (Inclu				
No known historic associa commercial activities in th		errace of cottages with ground floor shops represents the early mixed-		
12. Group Value				
Forms a group with other Rainham.	Forms a group with other early nineteenth and late eighteenth-century buildings at the historic centre of Rainham.			
13. Landmark Status / To	wnscape Va	lue		
The original character and the consistency of the terrace is it still legible which makes an important contribution to the local townscape value.				
14. Archaeological Interest				
Some limited archaeological value inherent in the building's fabric providing evidence of early nineteenth century construction techniques and use of materials.				
15. Overall Condition	Good			
Notes:	Unsympathetic alterations to the shopfronts and paraphernalia detract from its architectural interest.			
16. Recommended for inclusion Yes				
17. Date of assessment06/12/2023				

# **RW8: Rainham Village Primary School and Nursery**

## **Section A: General Information**

1. Name	Rainham Village Prim	ary School and Nursery
2. UID	RW8	
3. Address	119 Upminster Rd South Rainham	
4. Postcode	RM13 9AA	
5. Grid Ref	TQ 52435 82351	t
6a. Conservation Area	No	
6b. If yes, which CA		Building B
7. Description (Including	Asset Type)	

Group of possibly 2 buildings, including the later school (Building B), aligned parallel to the road and an earlier school building (Building A) at 90 degrees to the road.

Building A, brick-built with stone dressings, slate roof, southern gable fronting the street with prominent brick bellcote at the apex. Railings and brick piers to the west, inscribed with 'Boys' 'Girls' and 'Infants'.

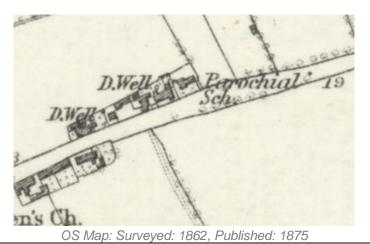
Building B brick built, single-storey, shallow roof. A three window bay wing at both west and east ends. Central part of 9 bays.

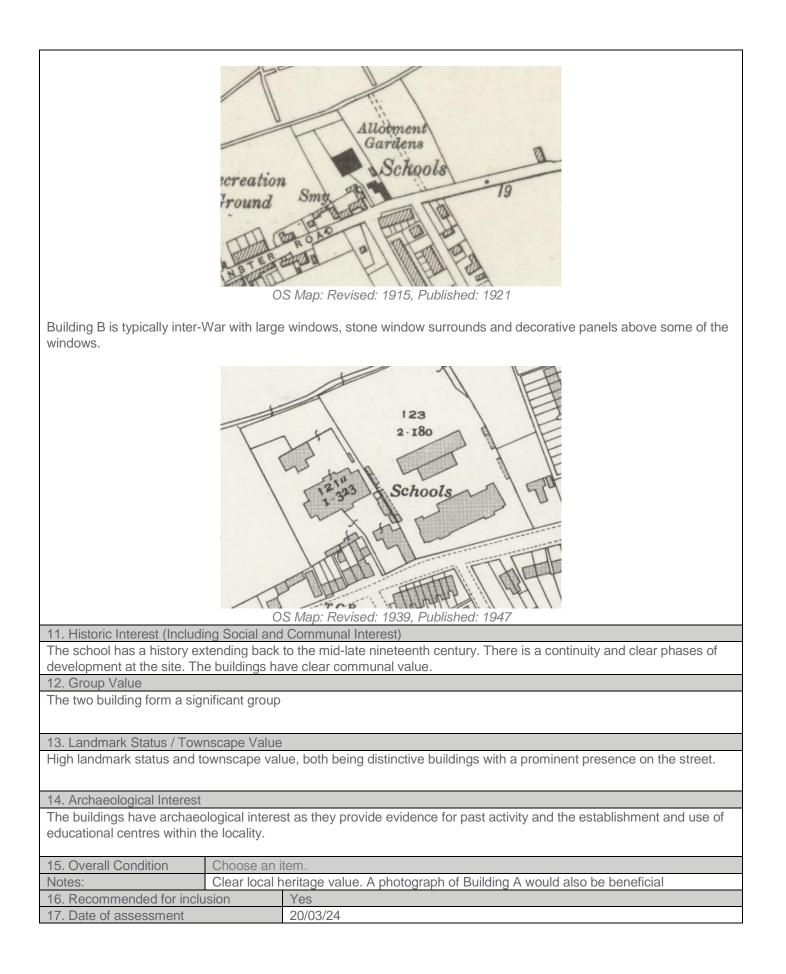
## Section B – Assessment

8. Age	Choose an item.	
Exact date (if known):	Building A - possibly as early as c 1862. Building B c 1930s	
9. Authenticity	Choose an item.	
10. Architectural and Artistic Interest		

The two buildings both have architectural interest.

Building A is 'L' shaped in plan and visibly earlier of the two, in a late Victorian architectural style with restrained gothic embellishments, such as an ocular window below the bellcote, moulded stones at the eves, decorative brick banding, buttresses and solid chimney stacks. The earliest part of the building may be that to the rear and is probably shown on OS mapping of the 1860s.





# **RW9: South Hall Farm Cottage**

## **Section A: General Information**

1. Name	South Hall Farm Cottage	
2. UID	RW9	
3. Address	219 Wennington Road, Rainham	
4. Postcode	RM13 9TH	
5. Grid Ref	TQ 53170 81517	
6a. Conservation Area	No	
6b. If yes, which CA	N/A	
7. Description (Including	g Asset Type)	
been lost. Two-storey w	vith single storey addition to the side,	nal a pair of cottages of which the eastern cottage has lower rear range and a single-storey lean-to extension to o the east, pattress plates visible in the east elevation.

Unsympathetic UPVC windows.

8. Age	1840-1913		
Exact date (if known):	N/A		
9. Authenticity	A single significant phase with some alterations and/or extensions		
10. Architectural and Artistic	Interest		
-	ters cottage illustrative of the scale, form and materiality of traditional farm cottages. Whilst ve been made, the historic character remains legible.		
11. Historic Interest (Includi	ng Social and Communal Interest)		
The building is of local histo economy in the nineteenth	ric value due to its association with South Hall Farm, representing the local agricultural century.		
12. Group Value			
functional relationship and t	The cottage is associated with Grade II listed South Hall Farmhouse and South Hall Farm Barns. These have a historic functional relationship and together they represent the agricultural history of Wennington. The group value has been diluted by the recent residential conversion of the associated barns.		
	13. Landmark Status / Townscape Value		
N/A			
14. Archaeological Interest			
The 1777 Chapman and Andre Map of Essex shows a number of buildings comprising South Hall Farm. Evidence of an earlier building may exist beneath the footprint. The building itself provides evidence of nineteenth century construction techniques and use of materials.			
15. Overall Condition	Good		
Notes:	Unsympathetic uPVC replacement windows.		
16. Recommended for inclu	sion Yes		
17. Date of assessment 06/12/2023			

# Rush Green & Crowlands

door. Cast iron railings and brick piers to the front boundary.

# **RGC1: Crowlands Infants School**

# **Section A: General Information**

1. Name	Crowlands Infants School		
2. UID	RGC1		
3. Address	London Road, Romford		
4. Postcode	RM7 9EJ		
5. Grid Ref	TQ 50105 88318		
6a. Conservation Area	No		
6b. If yes, which CA			
. Description (Including As	set Type)		
A large school building co	mprising several parallel no	orth-south running ranges, mostly single-storey plus attic, some	
narte are two-storey Cons	structed of vollow stock brid	ks with red tile detailing blue engineering brick plinth. Tiled roof	

A large school building comprising several parallel north-south running ranges, mostly single-storey plus attic, some parts are two-storey. Constructed of yellow stock bricks with red tile detailing, blue engineering brick plinth. Tiled roof with a timber bellcote with finial, a tapering octagonal cupola in the rear range also with finial. Brick gables have slit windows, projecting timber pediment at ridge. Entrance lobby with hexagonal bell shape roof, semi-circular hood over

8. Age	1840-1913			
Exact date (if known):	1908			
9. Authenticity	A single sigr	nificant phase with some alterations and/or extensions		
10. Architectural and Artistic	c Interest			
		g by Cecil Sharpe and A.S.R Ley. It represents a functional school building in features, high quality material and workmanship.		
11. Historic Interest (Includi	ng Social and	I Communal Interest)		
The building is of local histor value as a place of education		an early twentieth century school. The school is of social and communal enerations of local children.		
12. Group Value	12. Group Value			
The 1908 infants building a	The 1908 infants building and the junior section to rear of 1912 shares strong group value.			
13. Landmark Status / Townscape Value				
N/A				
14. Archaeological Interest				
The building has some archaeological interest from its surviving original fabric.				
15. Overall Condition	Good			
Notes:	Notes:			
16. Recommended for inclu	ision	Yes		
17. Date of assessment 20/12/2023				

# **RGC2: The Crown Public House**

#### **Section A: General Information**



the side bays. Plastered strips articulate the chamfered corner bay. Ionic pilasters on ground level up to fascia that runs across both elevations. Former extensions on either side demolished and the public house was converted to residential use with large block of flats added to the side and rear.

## Section B – Assessment

8. Age	Pre-1840		
Exact date (if known):	c.1829		
9. Authenticity	A single significant phase with significant alterations and/or extensions		
10. Architectural and Artisti	c Interest		
The former public house is a characterful and attractive building that features a bold entrance porch supported on lonic columns. Originally the porch carried a three-storey projecting bay as seen on a 1967 photo of the building. Both facades of the principal building are symmetrical on the upper floors and represents influence of true Georgian proportion. The lonic columns and pilasters, moulded cornice and stringcourses, gauged brick lintels and many other decorative detailing contribute to its architectural interest. Many of its original architectural features and detailing have been lost.			
11. Historic Interest (Including Social and Communal Interest)			

The former public house is an important historic building of the area. It was constructed in 1829 and thought to have obtained its name from the fact that it was built on Crown Land. It was also associated with Ind Coope Brewery, the largest brewery and industry of Romford in the nineteenth century. Its history as public house provides its communal value.



The Crown Public House, 1967 (Photographer J Linklett, Havering Libraries-Local Studies

Ref:-IL/PHG/COLL/4/8, https://www.layersoflondon.org/map/records/the-crown-public-house-london-road-romford) 12. Group Value

N/A

13. Landmark Status / Townscape Value

The building is of considerable landmark value derived from its large characterful facades and location on a prominent corner plot on a main road to Romford.

#### 14. Archaeological Interest

The building has archaeological significance from its surviving historic fabric and as a source of primary evidence for building techniques and how materials were used during the nineteenth century

15. Overall Condition	Good		
Notes:			
16. Recommended for inclusion		Yes	
17. Date of assessment		20/12/2023	

# RGC3: Matlock House, 89 Mawney Road

#### **Section A: General Information**



Late Nineteenth century, detached house, yellow stock bricks. Symmetrical façade, two full-height canted bays flanking the semi-circular arched storm porch and semi-circular arched window on first floor. Sash windows and replacement front door. Slate hipped roof, original chimneys removed. 'Matlock House' inscribed in arch over door, and date stone '1895' in centre above door.

8. Age	1840-1913	3		
Exact date (if known):	1895			
9. Authenticity	A single significant phase with some alterations and/or extensions			
10. Architectural and A	rtistic Intere	st		
canted bays with decor	A well-proportioned late nineteenth century building with good architectural detailing and materiality. The full height canted bays with decorative capitals and cross detail below first floor windows, semi-circular arched openings with decorative capitals and keystone motifs are of interest. Unusual as a double-fronted, detached house. Chimney removed			
11. Historic Interest (Ind	cluding Soci	al and Communal Interest)		
	No known historic association. Generally, as part of the development of Mawney Road, the property represents the outward expansion of Romford in the late nineteenth century. Date stone reads '1895' and the building is called 'Matlock House'.			
12. Group Value				
N/A				
13. Landmark Status / Townscape Value				
The property makes a positive contribution to the streetscene and the local townscape.				
14. Archaeological Inte	14. Archaeological Interest			
Some archaeological interest in its surviving original fabric, illustrating nineteenth century construction techniques and use of materials.				
15. Overall Condition	5. Overall Condition Good			
Notes:	Notes:			
16. Recommended for	16. Recommended for inclusion Yes			
17. Date of assessment28/03/20224				

# RGC4: Triumphant Chapel (formerly Church of St John)

# **Section A: General Information**

1. Name	Triumphant Chapel (fe	ormerly Church of St John)	
2. UID	RGC4		
3. Address	Mawney Road and		
	Pretoria Road,	AND - AND	
	Romford		
4. Postcode	RM7 7BH		
5. Grid Ref	TQ 50163 89094		
6a. Conservation Area	No		
6b. If yes, which CA			
7. Description (Including Asset Type)			
Originally constructed as the Church of St John in the late 1920s and early 1930s, it has recently become the			
Triumphant Chapel following the closure of the church in 2010. Byzantine style, large red brick church. Symmetrical			

# Section B – Assessment

planform.

8. Age	1914-1947		
Exact date (if known):	1927		
9. Authenticity	A single significant phase and which is largely intact		
10. Architectural and Artistic	c Interest		
		al merit deriving from its distinctive Byzantine style. The round-headed arched square brick tower with pyramidal roof are all of particular interest.	
11. Historic Interest (Includi	ng Social and	I Communal Interest)	
Historic interest as the former parish Church of St John. Designed by W.D. Caroe but by 1927 only the sanctuary was built. The church was completed in 1932 by Herbert Passmore with a west wall by Laurence King in 1979. As local parish church for many years the building has social and communal value, and its use as a place of worship continues.			
12. Group Value	12. Group Value		
N/A			
13. Landmark Status / Townscape Value			
Considerable landmark quality deriving from its prominent position, distinctive character and scale. It has a notable presence in the streetscene and makes a positive contribution to the local townscape.			
14. Archaeological Interest			
Some archaeological interest in its original fabric.			
15. Overall Condition	5. Overall Condition Good		
Notes:	Notes:		
16. Recommended for inclu	ision	Yes	
17. Date of assessment28/03/2024			

# RGC5: Victorian Buildings, Oldchurch Hospital

## **Section A: General Information**



A single-storey building on the east side of the junction of Crown Drive and Oldchurch Road and a two-storey larger building further northeast. The single-storey building was formerly the Gatehouse, constructed of yellow stock brick, with a hipped roof and two tall brick chimney stacks. Rendered band below eave and timber eave brackets. A hexagonal bay at the south-west corner next to open porch on two Tuscan columns on plinths.

The large two-storey block was the Hospital Treasury, currently residential, brown stock bricks, slated hipped roof, two chimney stacks either end of the central bay. Central bay projected to the front and rear. Three window side bays, first floor central windows are blind to both front and rear elevations.

8. Age	1840-1913		
Exact date (if known):			
9. Authenticity	A single significant phase with some alterations and/or extensions		
10. Architectural and Artis	tic Interest		
o . o	1 2	torian buildings of high build quality, materials and workmanship. The two- the workhouse and represent the original design by Francis Edwards.	
11. Historic Interest (Inclu	ding Social and	d Communal Interest)	
The buildings are of considerable historic interest as their association with the Romford Union Workhouse which was abolished in 1929 when the buildings were converted to establish Oldchurch Hospital. As a local hospital for nearly a century the buildings have played a significant part in the social history of the area and have communal interest.			
12. Group Value			
These buildings share str	ong group valu	e between them and the other surviving buildings of the former Oldchurch	
Hospital.			
13. Landmark Status / Townscape Value			
N/A			
14. Archaeological Interes	st		
There may be some archaeological value from the remaining early nineteenth century fabric within the two-storey			
There may be some arch	aeological valu		
There may be some arch block.	aeological valu		
,	Good		
block.	<u> </u>		
block. 15. Overall Condition	Good	Yes	

# **RGC6: The Coopers Arms Public House**

#### **Section A: General Information**

1. Name	The Coopers Arms Public House		
2. UID	RGC6		
3. Address	148 Rush Green Road, Romford		
4. Postcode	RM7 0QA		
5. Grid Ref	TQ 51012 87459		
6a. Conservation Area	No		
6b. If yes, which CA			
7. Description (Including Asset Type)			
Two-storey brick construction, rough-cast render to the side on first-floor, painted brick on ground floor. Two first-floor			

Two-storey brick construction, rough-cast render to the side on first-floor, painted brick on ground floor. Two first-floor bays and balcony to the main façade on to Rush Green Road. Tall tiled hipped roof with flared overhanging eaves. Two tall free-standing chimney stacks above the side elevation, and two in the rear hip, all rendered.

8. Age	1914-1947		
Exact date (if known):			
9. Authenticity	A single significant phase with some alterations and/or extensions		
10. Architectural and Artistic	c Interest		
		ctive well-proportioned domestic style inter-war period public house. The is the main aesthetically valuable feature.	
11. Historic Interest (Includi	ng Social and	I Communal Interest)	
N/A			
12. Group Value			
N/A			
13. Landmark Status / Townscape Value			
The building has local landmark qualities deriving from its attractive form and design at a prominent location on the main road.			
14. Archaeological Interest			
N/A			
15. Overall Condition	Good		
Notes:			
16. Recommended for inclusion			
17. Date of assessment		20/12/2023	

# **RGC7: Doctors and Nurses Blocks**

## **Section A: General Information**



A large two-storey yellow stock brick building with slated hipped roof and two chimney stacks. 12 window range, sixover-six sashes. Horizontal stucco band at ground floor and below eave, timber eave brackets.

8. Age	1840-1913		
Exact date (if known):			
9. Authenticity	A single significant phase with some alterations and/or extensions		
10. Architectural and Artistic	c Interest		
The buildings represent good quality Victorian buildings of high build quality, materials and workmanship.			
11. Historic Interest (Including Social and Communal Interest)			
The buildings are of considerable historic interest as their association with the Romford Union Workhouse which was abolished in 1929 when the buildings were converted to establish Oldchurch Hospital. This building provided residential accommodation for doctors and nurses. As a local hospital for nearly a century the buildings have played a significant part in the social history of the area and have communal interest.			
12. Group Value			

These building shares strong group value with the other surviving buildings of the former Oldchurch Hospital.			
13. Landmark Status / Tow	nscape Value		
N/A			
14. Archaeological Interest			
There may be some archae	There may be some archaeological value from the remaining mid-nineteenth century fabric.		
15. Overall Condition	Good		
Notes:	lotes:		
16. Recommended for inclusion		Yes	
17. Date of assessment		20/12/2023	

# **Squirrels Heath**

# SH1: The Drill Hotel

# **Section A: General Information**

1. Name	The Drill Hotel	
2. UID	SH1	
3. Address	400 Brentwood	
	Road, Hornchurch	
4. Postcode	RM2 5TD	
5. Grid Ref	TQ 53095 88860	
6a. Conservation Area	No	
6b. If yes, which CA		
7. Description (Including		angee fronting onto Prontwood Dood and Clowing Long. Tell his roof
		anges fronting onto Brentwood Road and Slewins Lane. Tall hip roof,

plain tiles, three stacks in the front pitch onto Brentwood Road, two ridge stacks on to Slewins Road. Chamfered corner bay onto junction with a double-height bay.

# Section B – Assessment

8. Age	1914-1947		
Exact date (if known):			
9. Authenticity	A single significant phase with some alterations and/or extensions		
10. Architectural and Artistic	c Interest		
The building represents a distinctive fusion of Vernacular and Art Deco style, with high build quality and materials. Both facades of the building are symmetrical and well-articulated regular bay projections. The gauged brick lintels with key- stone motifs, stucco door surroundings are of interest. Unsympathetic modern replacement UPVC windows. 11. Historic Interest (Including Social and Communal Interest) It is a very popular community public house, therefore considered of significant communal value.			
12. Group Value			
N/A			
13. Landmark Status / Townscape Value			

 The building is of considerable landmark quality. With a distinctive design, expansive facades and roofscape the building has a dominating presence on an important six-way junction roundabout.

 14. Archaeological Interest

 N/A

 15. Overall Condition
 Good

 Notes:
 16. Recommended for inclusion
 Yes

 17. Date of assessment
 20/12/2023

# SH2: 1-6 and 7-12 Hare Hall Lane, Romford

## **Section A: General Information**

1. Name	1-6 and 7-12 Hare Hall L	Lane			
2. UID	SH2				
3. Address	1-6 and 7-12 Hare Hall				
	Lane				
4. Postcode	RM2 6BD				
5. Grid Ref	TQ 52704 89422				
6a. Conservation Area	Yes				
6b. If yes, which CA	Gidea Park				
	Conservation Area				
		Contraction of the second s			
7 Departmention (Including A					
	7. Description (Including Asset Type)				
End sections of an incomplete terrace of shops with residential flats above. West end is three storeys plus attic, red and brown bricks in Queen Ann Revival style with brick quoins, two-storey semi-circular oriel on large brick corbel to the					
front, decorative plasterwork including the date '1912'. Series of semi-circular red brick arch fanlight windows to the					
around floar and flot areb windows on first and accord floar, two large Oail do beauf (bulleave) windows to the					

ground floor and flat arch windows on first and second floor, two large Oeil-de-boeuf (bullseye) windows at second floor, modern box dormers. Flats above the shopfronts in both east and west end are within the slated gambrel roof with front dormers, ground floor shops are projecting with terrace on first floor. Two larger tripartite dormers in the east end brick chimney stack. Unsympathetic shopfronts and UPVC windows.

8. Age	1840-1913
Exact date (if known):	1912
9. Authenticity	A single significant phase with significant alterations and/or extensions
10. Architectural and Artistic	c Interest
workmanship. Incomplete w Distinctive design within the	strong Quen Ann Revival style with some attractive detailing and high-quality materials and vith and unsympathetic alterations between the east and west ends of the 1912 building. e area with decorative plasterwork and fenestration design. The original arcade replaced . Despite being incomplete and altered, the building retains its architectural interest and

#### 11. Historic Interest (Including Social and Communal Interest)

Designed by Charles Robert Ashbee who, with Gripper & Stevenson, also designed the Neo-Georgian houses on Squirrels Heath Avenue. The building was designed as part of the plan to provide a high-quality shopping arcade surrounding and open area market at Balgores Square. Historic association with Ashbee, who was renowned in the Arts and Crafts movement of the time, contributes to the significance of the building.



12. Group Value

Strong group value with other contemporary buildings of the Gidea Park Conservation Area.

13. Landmark Status / Townscape Value

The building has considerable landmark quality deriving from its large scale, attractive form and features. It makes a positive contribution to the local character and appearance.

14. Archaeological Interest			
Some archaeological value in the original fabric of the building.			
Good			
16. Recommended for inclusion Yes			
	28/03/2024		
	Good		

# SH3: 224 Main Road

#### **Section A: General Information**

1. Name	224 Main Road	
2. UID	SH3	
3. Address	224 Main Road, Romford	
4. Postcode	RM2 5HA	
5. Grid Ref	TQ 52608 89840	
6a. Conservation Area	Yes	
6b. If yes, which CA	Gidea Park Conservation Area	
7. Description (Including	Asset Type)	
Two-storev timber-frame	ed building under a slated hip	roof, chimney stack to the rear. Three-bay symmetrical frontage

Two-storey timber-framed building under a slated hip roof, chimney stack to the rear. Three-bay symmetrical frontage comprising three modern replacement windows on first floor, two large modern bay windows on ground floor flanking front door also with modern surround and pediment. Large shop signs at first floor and fascia signs above ground floor bay windows. Two storey rear extension with mono-pitched roof.

8. Age	Pre-1840		
Exact date (if known):			
9. Authenticity	A single sigr	ificant phase with some alterations and/or extensions	
10. Architectural and Artistic	c Interest		
		nber-framed building with attractive shopfront. Despite some unsympathetic ter of the building is still appreciable.	
11. Historic Interest (Includi	ng Social and	Communal Interest)	
As one of few eighteenth-century buildings of the area, it is of local historic interest in illustrating the historic development of the area.			
12. Group Value			
N/A			
13. Landmark Status / Townscape Value			
The building has a notable presence in the streetscene and is of townscape merit.			
14. Archaeological Interest			
The building is of considerable archaeological interest deriving from the surviving original fabric and primary evidence			
for building techniques and use of materials during the late eighteenth century.			
15. Overall Condition Good			
Notes:			
16. Recommended for inclu	ision	Yes	
17. Date of assessment 11/01/2024			

# SH4: 202-210 Main Road

## **Section A: General Information**

1. Name	202-210 Main Road	
2. UID	SH4	
3. Address	202-210 Main Road,	
	Romford	NUMBER OF THE OWNER
4. Postcode	RM2 5HA	
5. Grid Ref	TQ 52553 89822	
6a. Conservation Area	Yes	
6b. If yes, which CA	Gidea Park Conservation Area	
7. Description (Including A row of shops and publ		Road. Two-storey, timber-framed with tiled pitched roof and a

A row of shops and public house fronting on to Main Road. Two-storey, timber-framed with filed pitched roof and a stout brick chimney stack at the ridge. Rendered exterior, no.206 has timber showing, irregular fenestration including timber sash windows, casement windows with leaded lights and bay windows to the pub frontage. Various early extensions to the rear. Modern shopfronts and signage to ground floor.

8. Age	Pre-1840				
Exact date (if known):					
9. Authenticity	A single significant phase with some alterations and/or extensions				
10. Architectural and Artisti	c Interest				
		ly nineteenth century timber-framed buildings, altered to shops and a public rm and details, including windows, despite later changes to shopfronts.			
11. Historic Interest (Includi	ng Social and	Communal Interest)			
added to the east end of the	Of historic interest as early buildings fronting Main Road in a hamlet historically known as Hare Street. They were added to the east end of the seventeenth century timber framed building at nos. 198-200, which is Grade II listed. Their use illustrates how the commercial character of the area continually thrived for centuries.				
12. Group Value					
The building shares strong group value with Grade II listed nos. 98-200 Main Road, Grade II listed Ship Public House and also with the 1912 shopping parade at nos. 184-192 Main Road.					
13. Landmark Status / Tow	13. Landmark Status / Townscape Value				
This row of buildings forms a key component of the retail and commercial use that dominates this part of Main Road. They make an important contribution to the streetscene and the local townscape.					
14. Archaeological Interest					
The building is of considerable archaeological interest deriving from the surviving original fabric and primary evidence for building techniques and use of materials during the late eighteenth and early nineteenth century. Various historic repairs and changes to the building throughout the centuries contribute to its archaeological interest.					
15. Overall Condition	Good				
Notes:	Notes:				
16. Recommended for inclu	ision	Yes			
17. Date of assessment 11/01/2024					

# SH5: Pump at Junction of Main Road and Severn Avenue

## **Section A: General Information**

1. Name	Pump at Junction of Main Road and Severn Avenue	
2. UID	SH5	whether
3. Address	Main Road	
4. Postcode	RM2 6LU	
5. Grid Ref	TQ 52801 89966	
6a. Conservation Area	No	
6b. If yes, which CA		
7. Description (Including A	sset Type)	
All second second second second	voter purch Cost iron tubular bady, surriad bandle and	annead an ant litera na atained builth a

Victorian neighbourhood water pump. Cast iron tubular body, curved handle and curved spout. It was restored by the London Borough of Havering in 1991 and this is commemorated on a plaque.

8. Age	1840-1913			
Exact date (if known):				
9. Authenticity	A single significant phase and which is largely intact			
10. Architectural and Artistic	c Interest			
A typical late nineteenth cer artistic interest.	ntury cast iron	water pump. As a piece of functional equipment, it lacks architectural and		
11. Historic Interest (Includi	ng Social and	Communal Interest)		
A rare surviving water pump of local historic interest, illustrating the social history of the area.				
12. Group Value				
N/A				
13. Landmark Status / Town	nscape Value			
Limited due to its scale.				
14. Archaeological Interest				
Some archaeological interest in permitting an understanding of the manufacture and functionality of nineteenth century water pumps.				
15. Overall Condition	Good			
Notes:				
16. Recommended for inclu	ision	Yes		
17. Date of assessment 11/01/2024				

# SH6: Squirrels Heath School

# **Section A: General Information**

1. Name	Squirrels Heath School	
2. UID	SH6	
3. Address	Salisbury Road, Gidea Park,	
	Romford	
4. Postcode	RM2 5TP	the manual states and the second
5. Grid Ref	TQ 52914 88782	
6a. Conservation Area	No	And and a second s
6b. If yes, which CA		
7. Description (Including A		
A large school complex of	several single storey plus attic	buildings with tiled pitched roofs. Stock brick construction,

A large school complex of several single storey plus attic buildings with tiled pitched roofs. Stock brick construction, hipped dormers, central range topped with an attractive cupola. Long front elevation with Dutch gables at each end and four blind dormers in centre. Ten bays of six-over-six sash and case windows with six fixed panes above. Main entrance through door on right-hand side in single-storey extension to front of building. Modern ranges to the rear with rooflights.

There is a stone set in the front elevation with the following inscription:

ECC Salisbury Road School Opened by ERNEST WINMILL ESQ. May 11th 1911. WILLIAM ADAMS ESQ. Chairman of Managers. THOMAS GARDENER ESQ. JP CC Chairman of District Committee. A.S.R. LEY – Architect. Dowsing and Davis – Builders.

8. Age	1840-1913		
Exact date (if known):	1911		
9. Authenticity	A single significant phase with some alterations and/or extensions		
10. Architectural and Artistic	Interest		
The school buildings repres	ent good built quality and design and retains many of its original features. The front		
elevation of the main buildir	ng has a high aesthetic value in the attractive composition and unified use of materials and	1	
design features.			
11. Historic Interest (Includi	ng Social and Communal Interest)		
-	bury Road council school in 1911. A separate infants department was built in 1914–15. Th	ne	
	in 1931, and in 1935 was reorganized for mixed juniors and infants. It was renamed in		
	al and communal value as a more than a century old school that is still in use and has beer	n	
	any generations of local children.		
12. Group Value			
N/A			
13. Landmark Status / Towr	nscape Value		
The expansive frontage of the building on Salisbury Road dominates the streetscene and makes a considerable			
contribution to the local townscape.			
14. Archaeological Interest			
Some archaeological interest vested in the surviving original fabric of the building.			
15. Overall Condition			
Notes:			
16. Recommended for inclu	sion Yes		
17. Date of assessment	20/12/2023		

# SH7: Hare Park School

#### **Section A: General Information**

1. Name	Hare Park School	
2. UID	SH7	
3. Address	South Drive, Gidea	
	Park, Romford	
4. Postcode	RM2 6HH	
5. Grid Ref	TQ 53067 89696	
6a. Conservation Area	No	
6b. If yes, which CA		
7. Description (Including	Asset Type)	
NIA Assess Alsous whats	and all and have a share of the state of a	stariar images. The following description is based on information

No Access. Above photo emailed by school, but no exterior images. The following description is based on information in the previous local list (2014).

8. Age	1840-1913			
Exact date (if known):	1904			
9. Authenticity	A single significant phase and which is largely intact			
10. Architectural and Artistic	c Interest			
This building has excellent design and build quality, and it is significant for the survival of both its internal and external treatments and details despite many decades in use as a school, and modern additions and extensions for this purpose.				
11. Historic Interest (Includi	ng Social and	d Communal Interest)		
Hare Park Cottage was built as a dower house to Hare Hall in 1904 (shown by the two dated rainwater heads) by W H Seth-Smith. It is also valuable in terms of its relationship with Hare Hall, now the Royal Liberty School, in which grounds Hare Park Cottage was built for a couple within the family.				
12. Group Value				
The building shares group value with Hare Hall, now the Royal Liberty School				
13. Landmark Status / Townscape Value				
N/A				
14. Archaeological Interest				
N/A				
15. Overall Condition	Good			
Notes:	Notes:			
16. Recommended for inclu	Ision	Yes		
17. Date of assessment	26/01/2024			

# SH8: The New Inn

## **Section A: General Information**

1. Name	The New Inn	
2. UID	SH8	
3. Address	The New Inn, Squirrels	
	Heath Lane, Hornchurch	
4. Postcode	RM2 6DP	
5. Grid Ref	TQ 53351 89351	
6a. Conservation Area	No	
6b. If yes, which CA		THE NEW TINN
7. Description (Including		
chimney stacks above be articulated with double-he brick lintels and wide sills semicircular hood. Groun	oth side elevations, stacks to the eight segmental arched recests s on first floor. Larger windows and floor window to the east alt	tock brick, double pile hip roof behind tall parapet, pair of the east have been reduced. Main building three equal bays sed panels, each with 6 over 6 sash windows under flat rubbed s in the ground floor side bays flanking central door with ered to accommodate a door. Parapet has a rendered band. The
ground floor side extensi	on has a semicircular arched	doorway from the street with steps, two windows to the front are

similar in design to the original building. Two sets of openings to the side, segmental arched, rear ones are blocked and

## Section B – Assessment

rendered.

8. Age	1840-1913		
Exact date (if known):			
9. Authenticity	Choose an item.		
10. Architectural and Artistic	c Interest		
A distinctive late-nineteenth century purpose bult public house that represent high quality build and materiality. The regular bay formation with pronounced brick arches below the parapet is of interest.			
11. Historic Interest (Including Social and Communal Interest)			
Historic interest as a purpose-built nineteenth century pub, it is part of local history and has social and communal value			
in the area.			
12. Group Value			
N/A			
13. Landmark Status / Town	13. Landmark Status / Townscape Value		
The public house has considerable local landmark qualities. It is located on a prominent position with car parking on either side and owing to its distinctive design, tall parapet and side chimney stacks, the building has a prominent presence in the streetscene.			
14. Archaeological Interest			
Surviving original fabric contributes to its intrinsic archaeological interest.			
15. Overall Condition	Good		
Notes:			
16. Recommended for inclu	ision Yes		
17. Date of assessment 20/12/2023			

# SH9: 448, 450 and 452 Upper Brentwood Road

## **Section A: General Information**

1. Name	448, 450 and 452 Upper	Brentwood Road
2. UID	SH9	
3. Address	448, 450 and 452	
	Upper Brentwood	
	Road, Romford	
4. Postcode	RM2 6JB	
5. Grid Ref	TQ 53210 89580	
6a. Conservation Area	No	
6b. If yes, which CA		
7. Description (Including A	sset Type)	
A terrace of three double-t	ranted houses on an Lish	aned plan, two fronting onto Lipper Brentwood Road and the rear

A terrace of three double-fronted houses on an L shaped plan, two fronting onto Upper Brentwood Road and the rear house fronting onto the access to the south. Red brick construction with a shallow hipped roof and two freestanding brick stacks above the party walls. South elevation pebble dashed; north elevation rendered with ashlar scoring. Segmental arched double-hung sash windows, front doors have heavy doorcases with elaborate cornices on pilasters and moulded brackets surmounting segmental arches with vermiculated keystones. The keystone above the front door of no. 450 bears the construction date '1868'. Garage door to the front is later insertion.

8. Age	1840-1913		
Exact date (if known):	1868		
9. Authenticity	A single significant phase with some alterations and/or extensions		
10. Architectural and Artistic Interest			
The building represents a high-quality Victorian residential architecture. Well-proportionate form, regular articulation in its facades and the use of high-quality materials contribute to its architectural interest.			
11. Historic Interest (Including Social and Communal Interest)			
Formerly estate cottages, these are among the few historic properties in the locale.			
12. Group Value			

All three properties in the terrace share strong group value between them. They also create a group with no. 448 Upper Brentwood Road and South Lodge across the road.

13. Landmark Status / Townscape Value			
The terrace makes and important contribution to the street scene of Upper Brentwood Road and the local townscape.			
14. Archaeological Interest	14. Archaeological Interest		
The buildings have some an	The buildings have some archaeological significance from the remaining late-nineteenth century fabric.		
15. Overall Condition	Good		
Notes:			
16. Recommended for inclusion Yes			
17. Date of assessment 20/12/2023			

# SH10: South Lodge Works

## **Section A: General Information**

1. Name	South Lodge Works	
2. UID	SH10	
3. Address	501 Upper Brentwood	
	Road,	
4. Postcode	RM2 6HH	
5. Grid Ref	TQ 53188 89591	
6a. Conservation Area	No	
6b. If yes, which CA		
7. Description (Including		al building in Art and Orofta atula. Ditabad roof, with matching ante
		ck building in Art and Crafts style. Pitched roof, with gables onto
		able and below roof eave at first floor level, twin gables at the west
		all brick stack. Two tapered brick stacks above the south elevation of
both ranges, date on the	e southern chimney, eyebro	ow vents in the south range. Bay windows to the east and north

## Section B – Assessment

elevations.

8. Age	1840-1913			
Exact date (if known):	1898			
9. Authenticity	A single significant phase with some alterations and/or extensions			
10. Architectural and Artistic	c Interest			
The building is a good example of characterful Arts and Crafts architecture that has subtle influence of Queen Ann style. It retains most of its original features and detailing. The combination of red brick and applied timber works, tall chimney stacks and eyebrow openings are of interest.				
11. Historic Interest (Including Social and Communal Interest)				
The building was designed by renowned architect William Howard Seth-Smith who also designed Hare Park School at South Drive. It was also historically associated with the Romford Press.				
12. Group Value				

 The building located opposite 448, 450, 452 and 458 Upper Brentwood Road, which are of local architectural and historic interest, therefore form a group. It also shares group value with Hare Park School (originally Hare Cottage) as both designed by the same architect.

 13. Landmark Status / Townscape Value

 The building makes an important contribution to the streetscene as an attractive building on a corner plot.

 14. Archaeological Interest

 Some archaeological Interest in illustrating late nineteenth century building construction.

 15. Overall Condition
 Good

 Notes:
 16. Recommended for inclusion
 Yes

 17. Date of assessment
 20/12/2023

# St Alban's

# SAL1: The Century Youth House

# Section A: General Information

1. Name	The Century Youth Hou	se
2. UID	SAL1	
3. Address	The Century Youth	
	House, Albert Road,	
	Romford	
4. Postcode	RM1 2PS	
5. Grid Ref	TQ 51917 88339	
6a. Conservation Area	No	
6b. If yes, which CA		
7. Description (Including	Asset Type)	

A large building constructed in red brick, symmetrical form with four gables fronting on to the road flanking a central range parallel to the street, octagonal cupola in the ridge. Two principal gables are projecting and wider than the side gables. These have large windows with three-point brick arches and hoodmould. Two outer ranges are later additions with set back and have lesser depth, square first floor windows with stone lintels. All four gables feature courses of blue bricks, decorative brickwork at the gable end. Wheelchair ramps with low brick wall, capped with engineering bricks. Side boundary walls, front piers with stone capital. Currently vacant with ground floor windows boarded shut.

Section D - Assessment			
8. Age	1840-1913		
Exact date (if known):	1880s		
9. Authenticity	A single significant phase with some alterations and/or extensions		
10. Architectural and Artistic	c Interest		
	torian purpose-built school building represents careful symmetrical design, good quality The planform and circulation within the building illustrate a purpose-built Victorian mixed		
11. Historic Interest (Includi	ng Social and Communal Interest)		
The building was constructed as the Albert Road School a mixed junior and infant school, opened in 1884 and enlarged in 1890 and then 1903. A handicraft centre was opened in 1913. The mixed department was reorganised for juniors in 1930 and amalgamated with the infant's department in 1952. The school was renamed in 1956 as Manor Junior Mixed and Infants School, and the school closed in 1979. <sup>8</sup>			
12. Group Value			
N/A			
13. Landmark Status / Town	13. Landmark Status / Townscape Value		
The large façade featuring attractive red brick gables dominates the predominantly post-war houses on Albert Road and contributes positively to the streetscene.			
14. Archaeological Interest			
Some archaeological interest deriving from the original fabric and evolution of the historic planform since late- nineteenth century.			

<sup>&</sup>lt;sup>8</sup> 'Romford: Education and charities', in *A History of the County of Essex: Volume 7*, ed. W R Powell (London, 1978), pp. 91-98. *British History Online* http://www.british-history.ac.uk/vch/essex/vol7/pp91-98 [accessed 5 February 2024].

15. Overall Condition	Good	
Notes:		
16. Recommended for inclu	ision	Yes
17. Date of assessment		18/12/2023

# SAL2: 2 - 8 Brentwood Road

## **Section A: General Information**

1. Name	2-8 Brentwood Road	
2. UID	SAL2	/~ //
3. Address	2-8 Brentwood Road, Romford	
4. Postcode	RM1 2EX	and the second sec
5. Grid Ref	TQ 51664 88036	
6a. Conservation Area	No	
6b. If yes, which CA		
7. Description (Including	Asset Type)	

Terrace of three two-storey dwellings. Red brick construction, high pitched tiled and slated roof with tall axial brick stacks. Symmetrical façade articulated in three full-height bays surmounted with brick pediments. First floor windows in the bays have flat lintels under semi-circular arches spring off stucco pilasters with pronounced key-stones and stucco tympanums and continuous sills. Ground floors windows in the bays are topped with dentilled cornice, segmental arched lintels with key-stones and projecting sills on brackets. The intermediate two bays accommodate pairs of windows on first floor flat lintel and projecting sills on brackets, two pair of doors at ground level have segmental arched lintel on pilasters with key-stones.

8. Age	1840-1913		
Exact date (if known):			
9. Authenticity	A single significant phase with some alterations and/or extensions		
10. Architectural and Artistic	c Interest		
A handsome Victorian building of excellent design and high build quality. The precise symmetry and well-proportioned form, attractive architectural features and intricate detailing are of interest. This building represents the quality and effort put into Victorian architecture and building, even for simple domestic homes. Mix of tiles and slates in the roof covering and replacement UPVC windows are regrettable.			
11. Historic Interest (Includi	ng Social and	Communal Interest)	
The building is one of the earliest buildings to be constructed on Brentwood Road when the area was developed in the 1870s. It is important in the local history as it illustrates the expansion of Romford in the late nineteenth century and demand for high quality housing in the area.			
12. Group Value			
All three houses share strong group value between them. It also has some group value with the former Old Oak public house as contemporary buildings.			
13. Landmark Status / Townscape Value			
The building is located at a prominent position on Brentwood Road and dominates over the lesser quality postwar developments in its surroundings. It makes an important contribution to the local townscape.			
14. Archaeological Interest			
Surviving original fabric contributes to its intrinsic archaeological interest.			
15. Overall Condition	Good		
Notes:			
16. Recommended for inclu	ision	Yes	
17. Date of assessment 18/12/2023			

# SAL3: 42-44 Brentwood Road

## **Section A: General Information**

1. Name	42-44 Brentwood Road	
2. UID	SAL3	
3. Address	42-44 Brentwood Road,	
	Romford	
4. Postcode	RM1 2EX	
5. Grid Ref	TQ 51777 88111	
6a. Conservation Area	No	
6b. If yes, which CA		
7. Description (Including	Asset Type)	

A large three-storey detached house, brick construction with rendered exterior to three sides but bricks to the rear. Slated hip roof with three tall brick stacks in the rear elevation and one protruding through the front hip. First and second floors have four rows of windows to the front and rear, flat arches to the front but segmental to the rear. Front windows have stucco architraves and sill bands across the elevations. Two canted bays to the front, ashlar rendering at ground level to the front. Main entrance to the side on to Kyme Road with single brick projecting surrounds of pilasters supporting flat corniced head with key-stone. Replacement UPVC windows. Several lean-to extensions to the rear.

8. Age	1840-1913				
Exact date (if known):					
9. Authenticity	A single sigr	nificant phase with some alterations and/or extensions			
10. Architectural and Artistic Interest					
A good example of substantial Victorian house with clear influence of Georgian proportionate composition. The moulded window architraves, continuous sill bands, ashlar rendering to the front and tall brick chimneystacks to the rear are of interest.					
11. Historic Interest (Including Social and Communal Interest)					
Within the context of a predominantly mid-twentieth century buildings, nos. 42-44 is of considerable interest as one of the few historic buildings. The building formerly used as the register office for London Borough of Havering and a children's home in the early twentieth century.					
12. Group Value					
N/A					
13. Landmark Status / Town	nscape Value				
The building has some local landmark qualities deriving from its scale, height and attractive architectural features for which it dominates the streetscene.					
14. Archaeological Interest					
The building has some archaeological interest deriving from its surviving nineteenth century fabric.					
15. Overall Condition Good					
Notes:					
16. Recommended for inclu	sion	Yes			
17. Date of assessment		18/12/2023			

# SAL4: The Durham Arms

## **Section A: General Information**

4 Norma		
1. Name	The Durham Arms	
2. UID	SAL4	
3. Address	101 Brentwood Rd,	4
	Romford	
4. Postcode	RM1 2EH	
5. Grid Ref	TQ 51933 88219	
6a. Conservation Area	No	
6b. If yes, which CA		Partie de la constant
7. Description (Including As	sset Type)	
cornice, stringcourse abov	e first floor. Two double bay	oof behind tall parapets, chimney stacks visible. Decorative s onto Albert Road flanking the main entrance to the east. large fixed-glazed openings, currently boarded as the site is

## Section B – Assessment

vacant. Extensions to the north and west.

8. Age	1840-1913		
Exact date (if known):	c. 1867		
9. Authenticity	A single significant phase with some alterations and/or extensions		
10. Architectural and Artistic	c Interest		
	se-built public house and a good example of Victorian public houses. Despite later of the building is recognisable.		
11. Historic Interest (Including Social and Communal Interest)			
The Chelmsford Chronicle of application for licence in the	e building as a social venue for the local community is an intrinsic part of its significance. of 4 <sup>th</sup> September 1868 reported that the pub was granted its licence on August 28, 1868. An e previous year was refused. The Durham Arms was also associated with Ind Coope and ished in 1799 and became Romford's main industry by the nineteenth century.		

The Durham Arms, 1967, Photographer J Linklett, (Havering Libraries-Local Studies, Ref IL/PHG/COLL/4/12, https://www.layersoflondon.org/map/records/the-durham-arms-brentwood-road-romford)
12. Group Value
N/A
13. Landmark Status / Townscape Value
Occupying a corner plot, The Durham Arms is a prominent building within the street scape of this area and makes a positive contribution to the local townscape. It has the qualities of a local landmark building.
14. Archaeological Interest
While the building has been subject to many alterations it has some archaeological interest from the original nineteenth
century fabric. 15. Overall Condition Fair
15. Overall Condition Fair Notes:
16. Recommended for inclusion Yes
17. Date of assessment 18/12/2023

# SAL5: 3 King's Road, Romford

## **Section A: General Information**

1. Name	3 King's Road, Romford		
2. UID	SAL5		
3. Address	3 King's Road, Romford		
4. Postcode	RM1 2ST		
5. Grid Ref	TQ 52098 88562		
6a. Conservation Area	No		
6b. If yes, which CA			
7. Description (Including A	Asset Type)		
	Late-nineteenth century detached house, L-shape planform with large rear range, double fronted façade with two full		
height canted bays flankin	eight canted bays flanking stucco entrance porch in the central bay. Yellow stock bricks, slated hip roof, brick chimney		

stacks surmounted on east and west elevation. Stucco dressed bay windows, timber sash windows and timber door.

8. Age	1840-1913		
Exact date (if known):			
9. Authenticity	A single significant phase with some alterations and/or extensions		
10. Architectural and Artistic	Interest		
The building represents goo	d quality late-Victorian construction with quality material and workmanship. The full heigh	ht	
	e surroundings and the porch are of interest. Retained most of its original character, timb	er	
sash windows and timber d	or survive.		
11. Historic Interest (Includi	g Social and Communal Interest)		
No known notable historic association. Constructed as part of the late nineteenth century growth of Romford.			
12. Group Value			
The building shares group v	The building shares group value with no.5 King's Road.		
13. Landmark Status / Townscape Value			
The building makes a positive contribution to the streetscene and local townscape value.			
14. Archaeological Interest			
Some archaeological interest derives from the surviving original fabric of the building.			
15. Overall Condition	Good		
Notes:			
16. Recommended for inclu	sion Yes		
17. Date of assessment	12/02/2024		

# SAL6: 14 King's Road, Romford

## **Section A: General Information**

1. Name	14 King's Road, Romford				
2. UID	SAL6				
3. Address	14 King's Road, Romford				
4. Postcode	RM1 2ST				
5. Grid Ref	TQ 52137 88550				
6a. Conservation Area	No				
6b. If yes, which CA					
7. Description (Including A	7. Description (Including Asset Type)				
A two-storey 'Villa' style Victorian detached house constructed in yellow stock bricks. Named 'Rockingham Villa'.					
Single-bay façade featuring a double canted bay rear plain brick gable surmounted with decorative bargeboards.					
Freestanding chimneystack in the east elevation and central stout chimney stack. East-west rear range with two-storey					
rear extension. Modern entrance porch on side through rear range, modern attached garage and replacement UPVC					
windows.					

#### Section B – Assessment

8. Age	1840-1913		
Exact date (if known):			
9. Authenticity	A single significant phase with some alterations and/or extensions		
10. Architectural and Artistic			
	ched house with strong architectural character. Decorative bay window surrounds and st. The bargeboards to the front are attractive.		
11. Historic Interest (Includi	ng Social and Communal Interest)		
No known historic associati nineteenth century growth c	on. The building is one of the earlier properties built on the road and represents the late of Romford.		
12. Group Value			
N/a			
13. Landmark Status / Tow	nscape Value		
The building makes a positi	ve contribution to the streetscene.		
14. Archaeological Interest			
There is some archaeological interest in the surviving original fabric of the building.			
15. Overall Condition	Good		
Notes:			
16. Recommended for inclu	sion Yes		
17. Date of assessment	11/12/2023		

# SAL7: Parish Church of St Alban Protomartyr

## **Section A: General Information**

1. Name	Parish Church of St Alban Protomartyr	
2. UID	SAL7	

3. Address	Parish Church of St Alban Protomartyr, King's Road, Romford	
4. Postcode	RM1 2SS	
5. Grid Ref	TQ52186 88603	
6a. Conservation Area	No	
6b. If yes, which CA		
7. Description (Including		
5	0	h. Red brick construction laid in an English bond with clay plain
	0	r chancel to east end. Gabled porch to south elevation with
pointed arch doorway a	nd timber boarded doors. Narro	ow pointed arch windows to have and chancel. Three narrow

tile roofs with decorative ridge tiles. Nave and narrower chancel to east end. Gabled porch to south elevation with pointed arch doorway and timber boarded doors. Narrow pointed arch windows to nave and chancel. Three narrow pointed arch windows to west end with circular rose window above. Three windows to east end. Internally, walls are yellow stock brick under an exposed timber ceiling with large cross-braced trusses. Painted ceiling to chancel

Section D - Assessment			
8. Age	1840-1913		
Exact date (if known):	1890		
9. Authenticity	A single significant phase and which is largely intact		
10. Architectural and Artistic	c Interest		
Architectural interest as a g	ood example	of a modest late nineteenth century church. The simple detailing of the	
		back Gothic revival features including pointed arch windows are of interest.	
		n. Internally, it is understood that the church underwent refurbishment in the	
		works of art. These are of artistic interest.	
11. Historic Interest (Includi	ng Social and	Communal Interest)	
		tury church. Built in the late 1880s, the church was opened in 1890 and	
		ated as a mission of St Andrew's Church, Romford. During the 1940s the	
	0	c Tradition (Anglican but aligned more with Catholic practices) and in 1952 it	
became a parish. Of strong	social and co	ommunal interest as a parish church and a place of worship.	
12. Group Value			
N/A			
13. Landmark Status / Townscape Value			
Although relatively modest in scale and without a tower or spire, the building is of townscape value and by virtue of its			
prominent corner location and scale it has some landmark status.			
14. Archaeological Interest			
Archaeological interest in illustrating late nineteenth century construction techniques and craftsmanship.			
15. Overall Condition Good			
Notes:			
	16. Recommended for inclusion Yes		
		22/03/2024	

# SAL8: Kingsmead Mansions

## **Section A: General Information**

1. Name	Kingsmead Mansions		
2. UID	SAL8		
3. Address	Kingsmead Mansions,		
	Kingsmead Avenue,		
	Romford		
4. Postcode	RM1 2BT		
5. Grid Ref	TQ 51500 88388		
6a. Conservation Area	No		
6b. If yes, which CA			
7. Description (Including			
		nite rendered exterior, flat roof with parapet, axial chimney stacks, y. External steel staircases to the rear of both blocks, shared	

#### Section B – Assessment

courtyard.

8. Age	1914-1947		
Exact date (if known):			
9. Authenticity	9. Authenticity A single significant phase and which is largely intact		
10. Architectural and Artistic	c Interest		
		in brick and render works. Curvatures in walls, balconies and windows,	
bands, string courses and s	ome rendered	d panels are of interest and representative of its character and construction	
period.			
11. Historic Interest (Includi	ng Social and	Communal Interest)	
N/A			
12. Group Value			
The pair of apartment block	s share strong	g group value between them.	
13. Landmark Status / Towr	nscane Value		
N/A			
14. Archaeological Interest			
Some limited archaeological value in its 1930s fabric.			
15. Overall Condition Fair			
Notes:			
16. Recommended for inclu	ision	Yes	
17. Date of assessment 18/12/2023			

# SAL9: Former Park Lane School

## **Section A: General Information**

1. Name	Former Park Lane School	
2. UID	SAL9	
3. Address	Former Park Lane	
	School, Park Lane,	
	Hornchurch	
4. Postcode	RM11 1BD	
5. Grid Ref	TQ52065 88032	
6a. Conservation Area	No	
6b. If yes, which CA		
7. Description (Including		
		vations laid in a Flemish bond under clay plain tile roofs with
		k Lane, single storey, seven bays. End bays comprise large gable
		chool in second and sixth bays, with a large arched window in a ment windows. Entrance doors in projecting porches with half-

hipped roofs. Elevation fronting Malvern Road has brick buttresses and tall square-headed windows set within gabled projections. Gable ended range with large arched window flanked by two casement windows at eastern end of Malvern Road elevation. Clifton Road elevation has brick buttresses and tall square-headed windows set within gabled projections and a former porch with a half-hipped roof (doorway now replaced with a window). Small range with a hipped roof and four casement windows to the eastern end of the Clifton Road elevation. To the east (rear) of the site is a two storey hipped roof range with square-headed ground and first floor windows in the eastern elevation; taller windows to the first floor. Site is enclosed with a nineteenth century red brick wall, with some later rebuilding, and modern railings. Windows to the front Park Lane elevation have been replaced.

8. Age	1840-1913		
Exact date (if known):	1893		
9. Authenticity	A single significant phase and which is largely intact		
10. Architectural and Artistic	c Interest		
Architectural interest as a good example of a late nineteenth century school which has been largely unaltered and retains historic features including quality red brickwork, timber windows and doors, plain tile roofs and decorative ridge tiles. Its proportions and form, including prominent gables with large windows and projecting porches, are indicative of the building's original use as a school.			
11. Historic Interest (Includi	ng Social and Communal Interest)		
Historic interest as a late nineteenth century school to serve the growing population and new surrounding residential development. Opened as Park Lane board school in 1893, and associated with local Councillor Edwin Lambert. It was the first built by the school board. Enlarged in 1907 and again in 1935. Some social interest as a long-serving school.			
12. Group Value			
Some group value with the houses laid out in the surrounding streets which are contemporaneous with the school building (other than those opposite on Park Lane which replaced late nineteenth century houses).			
13. Landmark Status / Townscape Value			

Landmark status due to its scale and prominent position with three visible elevations (Park Lane, Malvern Road and Clifton Road). Of townscape value as an attractive red brick Victorian building alongside Victorian housing in the adjacent streets. 14. Archaeological Interest

14. Archaeological Interest			
Archaeological interest in illustrating late nineteenth century construction techniques, craftsmanship and use of			
materials.			
15. Overall Condition	Fair		
Notes:	It is understood that the building is currently vacant.		
16. Recommended for inclusion Yes			
17. Date of assessment 22/03/2024			

# SAL10: 19-23 Princes Road, Romford

## **Section A: General Information**

1. Name	19-23 Princes Road, Romford				
2. UID	SAL10				
3. Address	19-23 Princes Road, Romford				
4. Postcode	RM1 2SR				
5. Grid Ref	TQ 52167 88633				
6a. Conservation Area	No				
6b. If yes, which CA					
7. Description (Including Asset Type)					

A row of Victorian houses, nos. 19 and 21 are semi-detached and no.23 is detached, named 'Sunnydene'. Yellow stock bricks, double height canted bay windows to the front. Semi-detached pair have symmetrical facades, semi-circular arched storm porches with keystones. Modern extension to the rear of no. 23.

8. Age	1840-1913			
Exact date (if known):				
9. Authenticity	A single sig	nificant phase with significant alterations and/or extensions		
10. Architectural and Artisti	c Interest			
The architectural interest of the buildings derives from their Victorian character, form and detailing. Nos. 19-23 retain their original form and symmetry, the stucco dressed canted bay windows and decorative semi-circular arched porches are of interest. Nos.17 and 21 have modern UPVC windows. No.17 has more limited architectural interest and the alterations to no.15 (adjoining property) have detracted from the building's interest.				
11. Historic Interest (Includi	ng Social and	d Communal Interest)		
No known historic associati	on but genera	ally these houses represent the late-nineteenth century growth of Romford.		
12. Group Value				
Nos. 19-23 share group value between them because of the uniformity in their form and architectural detailing.				
13. Landmark Status / Townscape Value				
Nos. 19-23 make positive contribution to the streetscene and local townscape.				
14. Archaeological Interest				
There is some archaeological interest in the surviving original fabric of these buildings.				
15. Overall Condition	Good			
Notes:				
16. Recommended for inclusion		Yes		
17. Date of assessment		12/02/2024		

# SAL11: 20-28 Princes Road, Romford

## **Section A: General Information**

1. Name	20-28 Princes Road, Romford	
2. UID	SAL11	
3. Address	20-28 Princes Road,	
	Romford	ai II
4. Postcode	RM1 2SR	
5. Grid Ref	TQ 52136 88635	
6a. Conservation Area	No	
6b. If yes, which CA		
	3	
		No. 20 Princes Road
	S.	
	· · · · ·	
		Nos. 22-24 Princes Road
		6.6.6
	So menter (	
		Nos. 26-28 Princes Road
7. Description (Including A	Asset Type)	
	irs of semi-detached Victorian houses in a 'Villa	' style, yellow stock brick construction laid in

One detached and two pairs of semi-detached Victorian houses in a 'Villa' style, yellow stock brick construction laid in Flemish bond. The semi-detached pairs are symmetrical with ground floor canted bay windows, open porches under semi-circular arches with pronounced keystones. Hipped roofs with chimney stacks on side elevations. The detached house has a front gable and two storey canted bay window with a semi-circular arched storm porch. Some have retained timber sash windows.

## Section B – Assessment

8. Age

1840-1913

Exact date (if known):				
9. Authenticity	A single significant phase and which is largely intact			
10. Architectural and Artistic	c Interest			
proportion of the houses an brick and stucco dressed ba	These properties have strong late-Victorian character and are of excellent build quality and materials. The overall form, proportion of the houses and many contemporary features contribute to their architectural and aesthetic interest. The brick and stucco dressed bay windows and semi-circular arches with keystones are of interest. One pair of chimney			
		insympathetically and some windows have been replaced.		
11. Historic Interest (Includi	ng Social and	Communal Interest)		
Construction of these building century.	ngs illustrates	the economic and demographic growth of Romford in the late nineteenth		
12. Group Value				
These buildings share a strong group value between them, and their architectural and historical interest is also shared with a number of other Victorian buildings on Princes Road.				
13. Landmark Status / Townscape Value				
The buildings make a positive contribution to the streetscene and local townscape.				
14. Archaeological Interest				
These houses have some archaeological value from the surviving original fabric.				
15. Overall Condition	Good			
Notes:				
16. Recommended for inclu	sion	Yes		
17. Date of assessment 12/02/20		12/02/2024		
These houses have some archaeological value from the surviving original fabric.         15. Overall Condition       Good         Notes:       16. Recommended for inclusion       Yes				

# SAL12: 46-62 Princes Road, Romford

## **Section A: General Information**

4 Name	40.00 Primary Data I Data (	-1
1. Name	46-62 Princes Road, Romfor	0
2. UID	SAL12	
3. Address	46-62 Princes Road,	
	Romford	
4. Postcode	RM1 2SP	
5. Grid Ref	TQ 52179 88521	
6a. Conservation Area	No	
6b. If yes, which CA		
		Nos. 60-62 Princes Road
		A CARL CARL
		and the second se
		Nos. 56-58 Princes Road
		and the second states and
		ATTAL ATTA
		Nos. 52-54 Princes Road
		Nos. 52-54 Philices Road
		No. 50 Princes Road



7. Description (Including Asset Type)

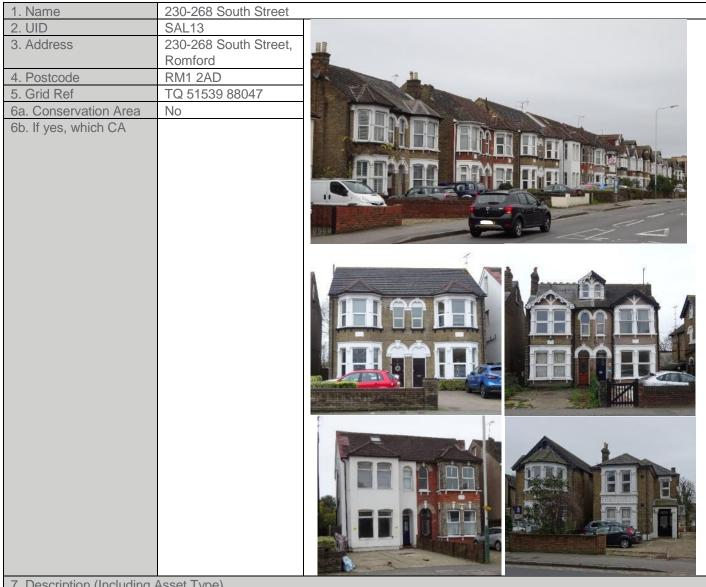
A row of late-Victorian semi-detached houses and one detached house, constructed in a 'Villa' style. Yellow stock brick laid Flemish Bond, red brick dressing, no. 58 rendered exterior with panels of pargeting in the front and side elevations. The semi-detached pairs have symmetrical facades. Double height canted bay windows with conical hipped roofs or gables, semi-circular arched storm porches. Nos. 60-62 has 1896 inscribed in the keystones of the porch.

The name of the properties are as follows: No.50 'Oak Villa'; nos. 52-54 'Masboro' and 'Helensboro'; nos. 56-58 'Clovelly' and 'Dovedale'; nos. 60-62 'Percy Villa' and 'Ernest Villa'.

8. Age	1840-1913		
Exact date (if known):	1896		
9. Authenticity	A single significant phase with some alterations and/or extensions		
10. Architectural and Artisti	c Interest		
These houses have strong architectural character and are of excellent design and build quality. The overall form, proportion of the houses and some intricate detailing contribute to their architectural interest. The brick and stucco dressed bay windows and semi- circular arches with keystones are of interest. The elaborate detailing in the bargeboards and sill brackets at no. 50 are attractive. These buildings represent the quality and effort put into Victorian architecture and building, even for domestic homes. Replacement uPVC windows in some of the houses are negative. 11. Historic Interest (Including Social and Communal Interest)			
This row of houses was built during the expansion of Romford in the late nineteenth century and are indicative of the local need of high-quality housing due to the economic and demographic growth of Romford.			
12. Group Value		Les les terteste les sectedes en la sel la secte de la della terteste de la la terteste de la terre de la terre	
These buildings share a strong group value due to their connected architectural and historical interest.			
13. Landmark Status / Townscape Value			
This row of houses makes a positive contribution to the streetscene and local townscape.			
14. Archaeological Interest			
These houses have some archaeological value from the surviving original fabric.			
15. Overall Condition	Good		
Notes:			
16. Recommended for inclusion Yes		Yes	
17. Date of assessment		12/02/2024	

# SAL13: 230-268 South Street

## Section A: General Information



7. Description (Including Asset Type)

A row of Victorian semi-detached houses constructed in 'Villa' style. Majority of the houses are yellow stock brick construction, some red bricks, a number of houses have pebbledash render to the exterior. All symmetrical with projecting double bays flanking recessed porches, end chimneys - some removed. Some of the pairs have central dormer. All have rear extensions.

Name of the properties are as follows:

230 – No name; 232 - The Boundaries; 234 and 236 – Basset and Heathfield; 238 and 240 – Cowley and Hazeldene; 242 and 244 – Strathmore and Cwelo; 246 and 248 – Hollies and Rydal; 250 and 252 – Springhurst and Normanhurst; 254 and 256 - Belmont and Ashley; 258 and 260 - Cremona and Marisbank; 262 and 264 - Lingwood and Glemille; 266 and 268 - Langley and Rookwood

## Section B – Assessment

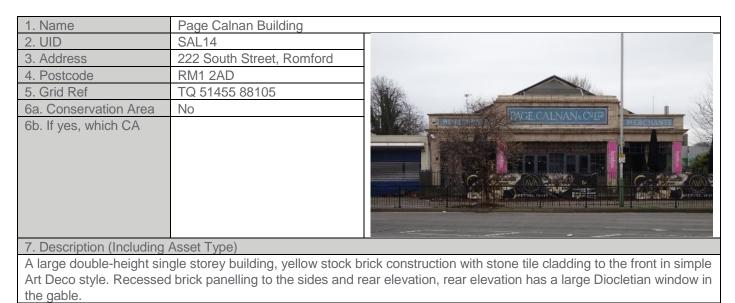
8. Age

1840-1913

Exact date (if known):			
9. Authenticity	A single significant phase with some alterations and/or extensions		
10. Architectural and Artistic	c Interest		
These houses have strong architectural character of Victorian Villas and representative of excellent design and build quality. The overall form, proportion of the houses and many intricate detailing and features contribute to their architectural interest. The brick and stone dressed bay windows and semi-circular arches with keystones are notable. The elaborate detailing in the gables and bargeboards at Nos. 234 to 248 make these houses more attractive. These buildings represent the quality and effort put into Victorian architecture and building, even for domestic homes.			
11. Historic Interest (Includi	0		
This row of houses was built during the expansion of Romford in the late nineteenth century, possibly around the 1870s, and indicative of the local need of high-quality housing in that period.			
12. Group Value			
These buildings share a strong group value, and their architectural and historical interest are also shared.			
13. Landmark Status / Townscape Value			
The row sits in a prominent position on South Street. Their height and strong design dominate the surrounding post-war developments. They make an important contribution to the streetscene and local townscape.			
14. Archaeological Interest			
These houses have some archaeological value from the surviving original fabric.			
15. Overall Condition	Good		
Notes:			
16. Recommended for inclu	sion	Yes	
17. Date of assessment		18/12/2023	

# SAL14: Page Calnan Building

## **Section A: General Information**



8. Age	1914-1947		
Exact date (if known):	c. 1933		
9. Authenticity	A single significant phase and which is largely intact		
10. Architectural and Artistic	c Interest		
It was constructed in the early to mid-1930's as a builder's merchant for Page Calnan & Co. Ltd. A good example of its building type and era. The simple Art Deco style façade represents the typical builders showroom character of its period. The brick gable set in above the façade with a blind arch, brick panelling and the large Diocletian window to the rear area are of architectural interest.			
11. Historic Interest (Includi	ng Social and Communal Interest)		
As a large builder's merchant with showroom at a prominent location contributes to the understanding of social and commercial history of Romford after the First World War.			
12. Group Value			
N/A			
13. Landmark Status / Townscape Value			
Owing to its form and prominent sitting with open frontages, the building holds considerable landmark quality that contributes to the local character and appearance.			
14. Archaeological Interest			
Surviving original fabric contributes to its intrinsic archaeological interest.			
15. Overall Condition	ondition Good		
Notes:	lotes:		
16. Recommended for inclusion Yes			
17. Date of assessment 18/12/2023			

# SAL15: The Goose (formerly The Moreland Arms)

## **Section A: General Information**



A two-storey Art Deco style Public House, three-bay symmetrical front, articulated by ashlar pilasters. Central steep gable with three slit vents, four slim windows at first floor and two pairs of doors on ground floor providing entrance. Decorative parapet above side bays with tripartite casements at first and ground floor. Palin clay tiled roof, side cross ranges with front hip but gables to the rear, decorative ridge tiles and two tall end chimney stacks rendered.

8. Age	1914-1947			
Exact date (if known):	1931			
9. Authenticity	0 0	nificant phase with some alterations and/or extensions		
10. Architectural and Artistic	c Interest			
Symmetrical and well-propo to its architectural interest.	ortioned form	and façade, attractive roofscape and good quality Art Deco detailing contribute		
11. Historic Interest (Includi	ng Social and	I Communal Interest)		
The Moreland Arms has previously been named The Rising Sun, now called The Goose. This building is notable for its social associations and value as it was often used as an after-show venue for artists performing at the nearby Havana/Odeon Cinema (also locally listed).				
12. Group Value	12. Group Value			
N/A				
13. Landmark Status / Townscape Value				
It is a prominent building with an attractive façade onto the street. The tall chimney stacks to the sides are also contribute to its prominence. Overall, the building contributes positively to the local townscape.				
14. Archaeological Interest				
N/A				
15. Overall Condition	Good			
Notes:				
16. Recommended for inclusion		Yes		
17. Date of assessment		18/12/2023		

## SAL16: The Old Oak Public House

## **Section A: General Information**



Nineteenth century purpose-built public house at the junction of Brentwood Road and South Street. Constructed in yellow stock bricks with red brick detailing, slated roof, two large brick chimney stacks. A large gable onto Brentwood Road with an Oriel window at first floor and a gable window, three first floor window with gauged brick flat lintel and keystone and a small wall dormer with brick pediment onto South Street. Main entrance through chamfered corner, larger windows and doors at ground floor in both elevations. Projecting fascia at ground floor level runs across both elevations. The building has been recently converted to residential with large extensions.

8. Age	1840-1913			
Exact date (if known):	c.1868			
9. Authenticity	A single significant phase with significant alterations and/or extensions			
10. Architectural and Artistic	c Interest			
		ury former public house in simple design typical of contemporary suburban		
		e upper floors. It represents good built quality, proportion, and detailing. The		
	sills, detailing	under the eaves, ridge tiles and the chimney stacks contribute to its		
architectural interest.	<b>O</b>			
11. Historic Interest (Includi				
		d Oak Tavern is of local historic interest as illustrative of Romford's rapid		
		It was constructed during the development of South Street, Brentwood Road		
		Chelmsford Chronicle of 4 <sup>th</sup> September 1868 the pub was constructed by 1868.		
_		til 6 <sup>th</sup> October 1875. The communal value of the building derived from its		
		ommunity socially interacted throughout its history, has been affected		
	significantly since its residential conversion.			
	12. Group Value			
• • •	aiue with 2-8	Brentwood Road as earlier buildings on the street contemporary to the		
development of the area.				
13. Landmark Status / Townscape Value				
The former public house is situated on a prominent corner plot makes an important contribution to the local				
streetscene. Although the two-storey side extensions have marred its prominence to some extent.				
14. Archaeological Interest				
There may be some archaeological value from the remaining nineteenth century fabric.				
15. Overall Condition	Good			
Notes:	Converted residential in 2022 with significant additions at both ends.			
16. Recommended for inclu	ision	Yes		
17. Date of assessment		18/12/2023		

## SAL17: 91 Victoria Road

#### **Section A: General Information**



A single-storey double height brick construction, shallow pitched or flat roof with low parapet and stone caping. Symmetrical façade with a single brick projecting surrounds of the front door supported by a gauged brick segmental arch with key-stone motive, classical cornice above. Victoria Hall sign in the brick pediment, two slit windows either side of the front door with projecting sills, low rendered plinth along front wall. Tall windows to the sides.

8. Age	Post 1947		
Exact date (if known):			
9. Authenticity	A single significant phase and which is largely intact		
10. Architectural and Artistic	Interest		
Modern Church Hall buildin			
11. Historic Interest (Includi	g Social and Commur	al Interest)	
		old Primitive Methodist Chapel which was first opened in 1875 with	
a plaque to commemorate t			
Second World War and reb	ilt in 1950, which was	commemorated by a second plaque. However, the building closed	
as a church during the 1960	s. The Hall at 91 Victor	ia Road has built up a large amount of social history and is valued	
as a place to meet and soci	alise with others in the	community.	
12. Group Value			
N/A			
13. Landmark Status / Town	13. Landmark Status / Townscape Value		
The building has some landmark value derived from its unique form and façade quite different within the predominantly			
residential buildings at this section of Victoria Road.			
14. Archaeological Interest			
N/A			
15. Overall Condition	Good		
Notes:			
16. Recommended for inclu	sion Yes		
17. Date of assessment	18/12/20	23	

## SAL18: 165-167 Victoria Road

## **Section A: General Information**

1. Name	165-167 Victoria Road	
2. UID	SAL18	
3. Address	165-167 Victoria Road,	
	Romford	
4. Postcode	RM1 2NP	
5. Grid Ref	TQ 51986 88698	
6a. Conservation Area	No	
6b. If yes, which CA		
7. Description (Including	Asset Type)	
Victorian semi-detached	houses two-storey vellow stock	bricks, each with two bays mirrored plan to form an overall

Victorian semi-detached houses, two-storey, yellow stock bricks, each with two bays mirrored plan to form an overall symmetrical façade. Tilled roof divided with party parapet, axial chimney stacks, roof eaves overhang supported on decorative stucco brackets and bed moulding. Shallow segmental arched windows, ground floor windows wider and have keystone motif. Attractive porches with elaborate stuccoed semi-circular arched openings on pilasters, cornice supported on stucco brackets.

8. Age	1840-1913			
Exact date (if known):	1850s			
9. Authenticity	A single significant phase with some alterations and/or extensions			
10. Architectural and Artistic	c Interest			
The pair is a good example of Victorian semi-detached houses in a larger terrace, and represents good design, material and built quality. Attractive features such as the porches, eave brackets and egg and dart moulding underneath the cornice are of architectural interest. Unfortunately, all windows and doors are replacement UPVC.				
11. Historic Interest (Includi	ng Social and	I Communal Interest)		
These houses are among the first houses on Victoria Road after the street was laid out in c.1855 as part of Romford's early expansion. Therefore, these houses are important in the local history representing Romford's growth in the Victorian era when local industries were booming.				
12. Group Value				
The pair shares strong group value between them and also with the adjoining properties in the terrace nos. 169-171 Victoria Road which are also locally listed and among the first houses built on Victoria Road between 1856-1858.				
13. Landmark Status / Townscape Value				
Owing to the decorative features in its façade, good design and detailing, the building makes a positive contribution to the streetscene and local townscape.				
14. Archaeological Interest				
Surviving original fabric from the mid-nineteenth century contributes to its archaeological interest.				
15. Overall Condition				
Notes:	Notes:			
16. Recommended for inclu	16. Recommended for inclusion Yes			
17. Date of assessment 18/12/2023				

## SAL19: 169-171 Victoria Road

## **Section A: General Information**

1. Name	169-171 Victoria Road	
2. UID	SAL19	
3. Address	169-171 Victoria Road,	
5. Address	Romford	
1 Destende	RM1 2NP	
4. Postcode		
5. Grid Ref	TQ 52001 88706	
6a. Conservation Area	No	
6b. If yes, which CA		
7. Description (Including A	sset Type)	
		-storey, yellow stock brick construction, no.171 rendered

Two double-fronted house forming part of a terrace. Two-storey, yellow stock brick construction, no.171 rendered exterior. Tilled roof, end chimney stacks on the party walls, roof eaves overhang supported on decorative stucco brackets and bed moulding. Three-bay composition, shallow segmental arched windows in the side bays, semicircular arched window in the central bay, although the windows head altered to segmental in no. 171. Attractive large porches in central bay elaborate stuccoed semi-circular arched openings on pilasters, cornice supported on stucco brackets.

8. Age	1840-1913	
Exact date (if known):	1850s	
9. Authenticity	A single significant phase with some alterations and/or extensions	
10. Architectural and Artistic	c Interest	
The houses represent good quality Victorian terraces houses of attractive design, high quality material and built form.		
Their symmetrical composition, elaborate porches, eave brackets and egg and dart moulding underneath the cornice		
are of architectural interest. Unfortunately, all windows and doors are replacement UPVC and a number of original		
features in no.171 have been altered unsympathetically.		
11. Historic Interest (Including Social and Communal Interest)		

These houses are among the first houses on Victoria Road after the street was laid out in c.1855 as part of Romford's early expansion. Therefore, these houses are important in the local history representing Romford's growth in the Victorian era when local industries were booming.

 12. Group Value

 The pair shares strong group value between them and also with the adjoining properties in the terrace nos. 165 and 167 Victoria Road which are also locally listed and among the first houses built on Victoria Road between 1856-1858.

 13. Landmark Status / Townscape Value

 Owing to the decorative features in its façade, good design and detailing, the building makes a positive contribution to the streetscene and local townscape.

14. Archaeological Interest			
Surviving original fabric contributes to the intrinsic archaeological interest of the building.			
15. Overall Condition	Good		
Notes:			
16. Recommended for inclusion		Yes	
17. Date of assessment		18/12/2023	

## SAL20: Old Mill Parade

## **Section A: General Information**

1. Name	Old Mill Parade	
2. UID	SAL20	
3. Address	Old Mill Parade,	
	Victoria Road,	
	Romford	
4. Postcode	RM1 2HU	
5. Grid Ref	TQ 51486 88444	
6a. Conservation Area	No	
6b. If yes, which CA		
		Allbz Enr & Restaurent
		A AND
		MILL Pap
		1321
7 Departmention (Including		
7. Description (Including		building in Art Daga at da Lang fagada of aiv baya artigulated with brief
An early twentieth centu	ry two-storey red brick	building in Art Deco style. Long façade of six bays articulated with brick

An early twentieth century two-storey red brick building in Art Deco style. Long façade of six bays articulated with brick pilasters, each bay has three windows on first floor and single shopfront on ground floor, string courses across the entire façade above the first-floor windows and shopfronts. First bay from west and second bay from east have semicircular tympanums above the central window inscribed 'OLD MILL PARADE'. Windows and shopfronts are modern.

8. Age	1914-1947		
Exact date (if known):			
9. Authenticity	A single significant phase with some alterations and/or extensions		
10. Architectural and Artistic Interest			
The building represents an early twentieth century shopping parade. The bay articulation, string courses and inscribed tympanums are of interest.			
11. Historic Interest (Including Social and Communal Interest)			

The building was constructed on the site of The Victoria steam flower mill constructed in 1851 and was associated with to the old windmill in South Street. It was initially named as the Star Mill. It was rebuilt later and extended in 1874. The mill was closed in 1928. The current shopping parade was constructed shortly after that. The Old Mill Parade is an important building for highlighting the more rural nature of Romford's past, and the development of different industries in the town.



A historic photo of The Victoria steam flower mill (undated)

12. Group Value				
N/A				
13. Landmark Status / Tow	nscape Value			
The long façade of the build	ding contribute	es to the streetscene and local townscape.		
	_			
14. Archaeological Interest	14. Archaeological Interest			
Surviving original fabric cor	Surviving original fabric contributes to its archaeological interest.			
15. Overall Condition	Good			
Notes:				
16. Recommended for inclu	usion	Yes		
17. Date of assessment		18/12/2023		

## SAL21: Station Parade

## **Section A: General Information**

4 Maria	Quality Baseda	
1. Name	Station Parade	
2. UID		
3. Address	Station Parade, Victoria Road,	
	Romford	
4. Postcode	RM1 2JA	
5. Grid Ref	TQ 51459 88390	
6a. Conservation Area	No	
6b. If yes, which CA		
7. Description (Including A		
A large three-storey shop	ping parade at an important junction	with frontages on to both Victoria Road and South Street.

A large three-storey shopping parade at an important junction with frontages on to both Victoria Road and South Street. Red bricks and stone plat bands, stone quoins, brick and stone pilasters articulates regular bay formation. Single-brick projection in both facades surmounted with a brick and stone parapet entablature with 'Station Parade' engraved. Corner chamfered bay with an oriel window on the first floor and tripartite on second floor, rendered parapet. Modern shopfronts and windows.

8. Age	1914-1947		
Exact date (if known):			
9. Authenticity	A single significant phase with some alterations and/or extensions		
10. Architectural and Artistic	c Interest		
A good example of large int	A good example of large inter-war period purpose-built shopping arcade with attractive design, detailing and materials.		
11. Historic Interest (Includi	11. Historic Interest (Including Social and Communal Interest)		
The large shopping arcade contributes to the understanding of social and commercial history of Romford after the First World War and its and reputation as a significant shopping hub in the southeast of England.			
12. Group Value			
N/A			

 13. Landmark Status / Townscape Value

 With extensive facades of attractive design and detailing on to a prominent junction and both Victoria Road and South Street, Station Parade poses high landmark value and makes a significant contribution to the local townscape.

 14. Archaeological Interest

 N/A

 15. Overall Condition
 Good

 Notes:
 16. Recommended for inclusion
 Yes

 17. Date of assessment
 18/12/2023

## SAL22: The Victoria Public House

## **Section A: General Information**

1. Name	The Victoria Public House	
2. UID		
3. Address	122 Victoria Rd, Romford	
4. Postcode	RM1 2PA	
5. Grid Ref	TQ 51771 88549	THE
6a. Conservation Area	No	
6b. If yes, which CA		
7. Description (Including	Asset Type)	

A typical Victorian public house on a prominent corner plot at the junction of Victoria Road and Albert Road. Two-storey brick construction, roughcast rendered, painted exterior, hipped roof behind tall parapets. Rounded corner with entrance, series of large pane double-hung sashes on first floor. Large ground floor windows are modern and side entrances in both frontages. Original building at the corner extended to south and west with lower windows to the front.

8. Age	1840-1913			
Exact date (if known):				
9. Authenticity	A single significant phase with some alterations and/or extensions			
10. Architectural and Artisti	c Interest			
roof behind tall parapet. Ro	Typical but simple mid-Victorian style purpose-built public house that accommodated Georgian proportions and hidden roof behind tall parapet. Rounded corner with entrance, string courses below parapet are of interest. Extended to the south and west with different windows.			
11. Historic Interest (Includ	ing Social and	d Communal Interest)		
Road was developed in the	1850s and A	history as the first purpose-built pub to be constructed shortly after Victoria Ibert Road in c.1860. Therefore, it represents the towns development in the ong association as a social meeting point in the area.		
12. Group Value				
	The public house shares some group value with the first houses developed on Victoria Road and Albert Road.			
13. Landmark Status / Tow				
Owing to its sitting on a corner plot with prominent frontages on both Victoria Road and Albert Road the public house bears considerable landmark quality. It has a strong presence in the streetscene and contributes positively to the local townscape.				
14. Archaeological Interest				
There is some archaeological value from the remaining mid-nineteenth century fabric of the building. The later additions are from late nineteenth century and contribute to the understanding of the pub's evolution and increased demand for space.				
15. Overall Condition	Good			
Notes:	es:			
16. Recommended for inclu	16. Recommended for inclusion Yes			
17. Date of assessment	17. Date of assessment 18/12/2023			

## SAL23: The Wheatsheaf Public House

## **Section A: General Information**

1. Name	The Wheatsheaf Public House	
2. UID		
3. Address	45 Wheatsheaf Road, Romford	1
4. Postcode	RM1 2HD	
5. Grid Ref	TQ 51707 88139	
6a. Conservation Area	No	
6b. If yes, which CA		
7. Description (Including	Asset Type)	

A two-storey red brick purpose-built public house. Cross hipped tiled roof over L shape on plan, frontages on to Wheatsheaf Road and forecourt to the south facing Brentwood Road. Two brick chimneys in the north-south running ridge. Near symmetrical facades. To the south three windows on first floor, central entrance between two single-storey bays under continuous hipped roof. Elevation on to Wheatsheaf Road features two full-height gabled bays flanking central entrance through open porch and three windows on first floor. Both bays have brick base and upper floor timber-framing, brick dressing and mock-Tudor timber work in gables. Single-storey rear lean-to with service entrance under tall parapet. Windows have brick on tiles sills.

8. Age	1840-1913			
Exact date (if known):				
9. Authenticity	A single significant phase with some alterations and/or extensions			
10. Architectural and Artistic	c Interest			
	nd detailing co	of late nineteenth century purpose-built public house in simple domestic style. ontribute to its architectural interest. The building retains its original character s are replacement UPVC.		
11. Historic Interest (Includi	ng Social and	Communal Interest)		
	There are no known historic associations of interest. However, as a purpose-built public house since the late nineteenth century the building has long-standing communal value as a place where the community can socially interact			
12. Group Value				
N/A				
13. Landmark Status / Townscape Value				
The building has some landmark value deriving from its prominent presence in the streetscene and attractive architectural details.				
14. Archaeological Interest				
The building has some archaeological interest from the surviving nineteenth century fabric.				
15. Overall Condition	15. Overall Condition Good			
Notes:				
16. Recommended for inclu	Ision	Yes		
17. Date of assessment18/12/2023				

# St Andrew's

## SAN1: The Billet

## **Section A: General Information**

1. Name	The Billet	
2. UID	SAN1	
3. Address	59 Billet Lane, Hornchurch	A STATE OF A
4. Postcode	RM11 1AX	
5. Grid Ref	TQ 53858 87480	and an all
6a. Conservation Area	Yes	
6b. If yes, which CA	Langtons Conservation Area	
7. Description (Including /	Asset Type)	

A late-nineteenth century red brick building with shallow hipped slated roof, one off-centred tall free-standing brick chimney stack. Three-bay symmetrical façade articulated in windows with gauged brick segmental arches, single-pane timber sashes. Single-storey unsympathetic extensions on either side with large openings to the front.

8. Age	1840-1913					
Exact date (if known):						
9. Authenticity	A single sign	A single significant phase with some alterations and/or extensions				
10. Architectural and Artistic	c Interest					
0 1	<i>v</i> 1	house, constructed in well-proportioned form and good quality material. ginal form and architectural quality is still legible.				
11. Historic Interest (Includi	ng Social and	Communal Interest)				
		nineteenth century community building. It was constructed on the location of a let, which gave the road's name.				
12. Group Value						
It shares group value with T	he Hermitage	e and Fairtykes Art Centre (Grade II listed) to visually define the western edge				
of the Green.	of the Green.					
13. Landmark Status / Townscape Value						
The Billet is one of the prominent buildings within Langton Conservation Area and is of townscape value.						
14. Archaeological Interest						
The buildings have some archaeological significance as a former nineteenth century domestic style public house.						
There is potential for evidence of its original use in its fabric and planform.						
15. Overall Condition	15. Overall Condition Good					
Notes:	Notes:					
16. Recommended for inclu	ision	Yes				
		11/12/2023				

## SAN2: The Hermitage

## **Section A: General Information**

1. Name	The Hermitage	
2. UID	SAN2	
3. Address	Billet Lane, Hornchurch	
4. Postcode	RM11 1XL	
5. Grid Ref	TQ 53853 87526	
6a. Conservation Area	Yes	
6b. If yes, which CA	Langtons Conservation Area	
7. Description (Including A	sset Type)	
		ling with slate cross-hipped roof. Single and two-storey Dutch

An early twentieth century, two-storey red brick building with slate cross-hipped roof. Single and two-storey Dutch gables to the front and a tall Dutch gable in the north elevation, chimney stack in the north elevation with single brick breast. Three-point arched window in the lower Dutch gable and circular window (Oeil-de-boeuf or Bulls eye) in the upper gable to the front, other windows have segmental arch, projecting brick sills, chamfered north-east corner at ground level. A large modern red brick extension to the south.

8. Age	1840-1913		
Exact date (if known):			
9. Authenticity	A single significant phase with significant alterations and/or extensions		
10. Architectural and Artistic	c Interest		
Early twentieth century Villa style building with some distinctive features, detailing representing high quality workmanship and materials. The Successive Dutch gables to the front and tall Dutch gable to the north are of interest. Despite the large unsympathetic extension to the building, its original form and architectural quality is still very much recognisable.			
11. Historic Interest (Includi	ng Social and Communal Interest)		

#### N/A 12. Group Value The Hermitage forms a group with Fairkytes (Grade II listed) and the Billet that visually define the western edge of the Green. 13. Landmark Status / Townscape Value It has a prominent presence on to Billet Lane. Located on a prominent corner plot and the distinctive red brick Dutch gables provides some landmark quality to the building. 14. Archaeological Interest N/A 15. Overall Condition Good Notes: 16. Recommended for inclusion Yes 17. Date of assessment 11/12/2023

# SAN3: The Fatling (formerly The Bull Inn and Fatling and Firkin)

## **Section A: General Information**

1. Name	The Fatling (former The	Bull Inn)
2. UID	SAN3	
3. Address	109 High St,	
	Hornchurch	
4. Postcode	RM11 1TX	
5. Grid Ref	TQ 53891 87209	
6a. Conservation Area	No	
6b. If yes, which CA	N/A	
7. Description (Including A	Asset Type)	
A post war public house c	onstructed in 1953 on the	site of a sixteenth century public house. The Bull Inn, Two-storey

A post war public house constructed in 1953 on the site of a sixteenth century public house. The Bull Inn. Two-storey rendered with mock-Tudor timber-work (now painted), high pitched plain clay tiled roof with three tall brick chimney stacks. First floor three oriel windows, ground floor bay windows to the front and left side (modern), main entrance through a single-storey addition to the right.

8. Age	Post 1947			
Exact date (if known):	1953			
9. Authenticity	A single significant phase and which is largely intact			
10. Architectural and Artistic	c Interest			
public house which formerly	The architectural interest of the public house is derived from its appearance as a reconstruction of a sixteenth century public house which formerly existed on the site. The current building occupies the identical position of the former building, and recreates its form. The mock-Tudor timbering and the three oriel windows are of architectural and aesthetic value.			
11. Historic Interest (Includi	ng Social and	Communal Interest)		
		bry as it is a well-designed 1950s replacement of an early public house.		
12. Group Value				
N/A				
13. Landmark Status / Townscape Value				
The building is of good landmark value. The tall chimney stacks and mock-Tudor timbering in the side gables make it a prominent and attractive building in the streetscape.				
14. Archaeological Interest				
Limited archaeological interest as a source of evidence for building techniques and materials used during the early-mid twentieth century.				
15. Overall Condition				
Notes:				
16. Recommended for inclu	Ision	Yes		
17. Date of assessment 11/12/2023				

## SAN4: The Chaplaincy

## **Section A: General Information**

1. Name	The Chaplaincy	
2. UID	SAN4	
3. Address	222 High Street,	
	Hornchurch	
4. Postcode	RM12 6QP	
5. Grid Ref	TQ 54341 87001	
6a. Conservation Area	No	
6b. If yes, which CA		
7. Description (Including	Asset Type)	
A late to a strate sector		Less a second de la contra de la

A late twentieth century Arts and Crafts house, large catslide roof with tall, frilled brick chimney stacks, two-storey front bay with large first floor window, rendered exterior, mock Tudor timbering on a jettied first-floor section to the right. Two variable outshots to the rear, single-storey side range with tall twin-stacks.

8. Age	Post 1947		
Exact date (if known):	1970		
9. Authenticity	A single significant phase and which is largely intact		
10. Architectural and Artistic	c Interest		
An attractive modern Arts a twin brick chimneys and mo		ding with good quality detailing and materiality. The overall roofscape with tall pering are of interest.	
11. Historic Interest (Includi	ng Social and	I Communal Interest)	
Chaplaincy for Grade I listed Parish Church of St Andrew, a replacement of a seventeenth century timber-framed chaplaincy destroyed by fire in 1969, which was also a replacement of the original fourteenth century chaplaincy.			
12. Group Value			
The building shares group value with the Parish Church of St Andrew.			
13. Landmark Status / Townscape Value			
N/A			
14. Archaeological Interest			
N/A			
15. Overall Condition	Condition Good		
Notes:			
16. Recommended for inclu	16. Recommended for inclusion Yes		
17. Date of assessment 11/12/2023			

# SAN5: The Rising Sun (formerly The Cricketers)

## **Section A: General Information**

1. Name	The Rising Sun
2. UID	SAN5
3. Address	64 High Street, Hornchurch
4. Postcode	RM12 4UW
5. Grid Ref	TQ 53752 87207
6a. Conservation Area	NO
6b. If yes, which CA	N/A
7. Description (Including	
The Rising Sun public he	use and events venue, now vacant. 1930s, two-storey brick construction, high pitched plain

The Rising Sun public house and events venue, now vacant. 1930s, two-storey brick construction, high pitched plain tiled roof with a small flat roofed dormer and hipped projecting bay to the left, axial brick chimney stacks. Façade rendered with modern brick slip dressing around windows, windows covered at ground floor, timber casements at first floor.

8. Age	1914-1947			
Exact date (if known):	1930s			
9. Authenticity	A single significant phase with some alterations and/or extensions			
10. Architectural and Artistic	c Interest			
		e public house with a large frontage and well-proportioned roof. The frontage ations, but the architectural form and quality are still recognisable.		
11. Historic Interest (Includi	ng Social and	Communal Interest)		
The public house is of local where the community could		est as an interwar period local public house. Some communal value as a place or to its closure.		
12. Group Value				
N/A				
13. Landmark Status / Tow	13. Landmark Status / Townscape Value			
The building, owing to its tall roofscape and large façade, contributes to the local townscape and streetscene.				
14. Archaeological Interest				
Some limited archaeological interest as a source of evidence for building techniques and materials used during the				
early-mid twentieth century.				
15. Overall Condition	Good			
Notes:	Currently vacant.			
16. Recommended for inclu	ision	Yes		
17. Date of assessment11/12/2023				

## SAN6: Walls to Old Hornchurch Chaplaincy

## **Section A: General Information**

1. Name	Walls to Old Hornchurch Chaplaincy
2. UID	SAN6
3. Address	High Street,
	Hornchurch
4. Postcode	RM11 3SH
5. Grid Ref	TQ 54436 87000
6a. Conservation Area	No
6b. If yes, which CA	
7. Description (Including	Asset Type)
	wall running opposite the Parish Church of St Andrew and Hornchurch War Memorial. Thick

A large expanse of brick wall running opposite the Parish Church of St Andrew and Hornchurch War Memorial. Thick base with red brick English Bond plinth projecting out, upper wall Flemish Bond with red bricks and irregular blue headers, rowlock courses on the top. Signs of various repair and sections rebuilt.

8. Age	1840-1913		
Exact date (if known):			
9. Authenticity	A single sign	nificant phase with some alterations and/or extensions	
10. Architectural and Artistic	c Interest		
Nineteenth century brick wa	all.		
11. Historic Interest (Includi	11. Historic Interest (Including Social and Communal Interest)		
The brick wall is of importance to the local history due to its association with the Grade I listed Parish Church of St Andrew, which dates back to the thirteenth century.			
12. Group Value			
The building shares group	value with the	Parish Church of St Andrew.	
13. Landmark Status / Townscape Value			
The long stretch of wall contributes to the streetscene, the setting of the Grade I listed Parish Church of St Andrew and			
the Grade II listed Hornchurch War Memorial.			
14. Archaeological Interest			
Surviving original fabric contributes to its intrinsic archaeological interest			
15. Overall Condition	Fair		
Notes:			
16. Recommended for inclusion		Yes	

## SAN7: School House and Halls

#### **Section A: General Information**

1. Name	School House and Ha	lls
2. UID	SAN7	
3. Address	24 North St,	
	Hornchurch	
4. Postcode	RM11 1QX	
5. Grid Ref	TQ 54011 87279	
6a. Conservation	No	
Area		
6b. If yes, which CA		
7. Description (Includin	g Asset Type)	
A two-storey mid-ninete	enth century school bui	lding and a large hall possibly added in the late nineteenth century.
-	-	la drago in a bink a itale ad ag af baile and ha a daubha Danaga ag af tiga. Ita

A two-storey mid-nineteenth century school building and a large hall possibly added in the late hineteenth century. Constructed of yellow stock bricks and red brick dressing, high-pitched roof, brick gables, double Roman roof tiles, the Hall has a plain clay tile roof and a modern pyramidal porch. A highly incongruous tall flat roofed element protruding from the roof slope between the school and hall.

8. Age	1840-1913		
Exact date (if known):	1855		
9. Authenticity	A single significant phase with some alterations and/or extensions		
10. Architectural and Artistic	c Interest		
A good example of Victorian school architecture that represents well-proportioned roofs, gables, and frilled brick chimney stacks. High quality brickwork and detailing, fenestration and other characterful architectural features i.e., slit and bulls eye windows in the gables, etc, are of interest. Combination of flat and pointed segmental gauged brick arches			
11. Historic Interest (Includi	ng Social and	Communal Interest)	
The building is of local historic interest as a Victorian school for girls and infants constructed on the land given by New College, Oxford. The school was used by infants until 1926.			
12. Group Value			
The building forms a group value with Langtons School on Westlands Avenue.			
13. Landmark Status / Town	nscape Value		
The building has townscape value as an attractive and characterful early Victorian architecture.			
14. Archaeological Interest	14. Archaeological Interest		
Surviving original fabric contributes to its intrinsic archaeological interest. There is potential for archaeological evidence its original use as a Victorian school within its fabric and planform.			
15. Overall Condition	Good		
Notes:			
16. Recommended for inclu	ision	Yes	
17. Date of assessment11/12/2023			

## SAN8: The Chequers Public House

## **Section A: General Information**

1. Name	The Chequers Public House	
2. UID	SAN8	
3. Address	121 North St, Hornchurch	
4. Postcode	RM11 1ST	THE CHEQUERS
5. Grid Ref	TQ 53928 87819	CHEQUERS
6a. Conservation Area	No	
6b. If yes, which CA		
7. Description (Including A	sset Type)	

Late nineteenth century public house, two-storey with single-storey front and rear elements, pitched slated roof with a flat ridge towards the rear due to a wider rear elevation, four rendered chimney stacks. White rendered exterior, roughcast at first floor, fascia banding at ground level, rendered quoins to windows and doors. The single-storey projection to the front has ornamental metal railing, hanging signs and lanterns. Large timber windows with toplights at ground floor, first floor replacement UPVC windows. Unsympathetic timber pergola to the rear.

8. Age	1840-1913		
Exact date (if known):	1899		
9. Authenticity	A single significant phase with some alterations and/or extensions		
10. Architectural and Artistic	c Interest		
The Chequers is a very attr	The Chequers is a very attractive purpose-built late-nineteenth century public house with many elaborate and		
ornamental detailing. It pres	sents strong la	ate-Victorian public house character. The form, design and architectural	
features of the building are	intended to c	omplement its prominence at a triangular plot with all open elevations. Despite	
some unsympathetic alterat	some unsympathetic alterations the building retains its original form and many of its original features.		
11. Historic Interest (Includi	ng Social and	d Communal Interest)	
The public house replaced an earlier hostelry and beer house named The Chequers Inn. <sup>9</sup> It therefore has local historic			
interest as the site of a historic public house at the northern entrance to the village.			
12. Group Value	12. Group Value		
N/A			
13. Landmark Status / Tow	nscape Value		
The Chequers is of high landmark value. Its prominent location, open elevations, and low backdrop make it a visually			
dominant building. Moreover, its form and many attractive architectural details make it a prominent building within the			
streetscene.			
14. Archaeological Interest			
Surviving original fabric contributes to its intrinsic archaeological interest			
15. Overall Condition	Good		
Notes:			
16. Recommended for inclusion		Mag	
16. Recommended for Inclu	ISION	Yes	

<sup>&</sup>lt;sup>9</sup> 12 Pubs and Inns - of Hornchurch © 2024 pubwiki.co.uk at https://pubwiki.co.uk/EssexPubs/Hornchurch/PubHistory.shtml

## SAN9: Jack Cornwell Cottages

#### **Section A: General Information**

1. Name	Jack Cornwell Cottag	jes
2. UID	SAN9	
3. Address	Cornwell Cottages, 114-124 Station Lane, Hornchurch	
4. Postcode	RM12 6LX	
5. Grid Ref	TQ54001 86531	
6a. Conservation Area	No	
6b. If yes, which CA		
7. Description (Including	Asset Type)	
Three pairs of semi-detached cottages built in 1928 as the John Cornwell Victoria Cross National Memorial for the use		
of disabled or infirm form	er sailors. The cottage	s and driveway are arranged to form the shape of a Victoria Cross

of disabled or infirm former sailors. The cottages and driveway are arranged to form the shape of a Victoria Cross medal, accessed from Station Road. Two storeys, red brick construction under plain tile hipped roofs. Central angled chimney stack to each pair. Full height canted bay windows to front elevations and single storey catslides to the flanks. Set within their own grounds and bounded by a low wall and railings with brick piers. Memorial plaque to John (Jack) Cornwell (awarded Victoria Cross in World War I) on front gate pier.

8. Age	1914-1947	
Exact date (if known):	1928	
9. Authenticity	A single significant phase and which is largely intact	
10. Architectural and Artistic	c Interest	
Some architectural interest as examples of modest, unaltered late 1920s housing. There is interest in their layout which was designed to form the shape of a Victoria Cross medal.		
11. Historic Interest (Includi	ng Social and	I Communal Interest)
High historic and social interest. The cottages (almshouses) were built in 1928 on a plot of land which was purchased from money raised by the Mayor of East Ham in memory of Boy Seaman John Cornwell. Cornwell died in June 1916 after being wounded in the Battle of Jutland onboard HMS Chester and he was posthumously awarded the Victoria Cross in September 1916. There is a memorial plaque on the front gate pier. The cottages were built for disabled or infirm former sailors and are still managed by The Royal Naval Benevolent Trust.		
12. Group Value		
As a group of relatively unaltered 1920s houses, the three pairs have value.		
13. Landmark Status / Townscape Value		
Townscape value due to their arrangement as a group of three buildings comprising six almshouses set within their own landscaped grounds and bounded by a low wall with railings and brick piers.		
14. Archaeological Interest		
Some archaeological interest in illustrating late 1920s construction techniques.		
15. Overall Condition	on Good	
Notes:		
16. Recommended for inclusion		Yes
17. Date of assessment		22/03/2024

# SAN10: Taxi Offices

#### **Section A: General Information**



Section B – Assessment	
8. Age	1914-1947
Exact date (if known):	
9. Authenticity	A single significant phase with some alterations and/or extensions
10. Architectural and Artistic	c Interest
The building is very diminut	ive, which provides distinction, along with its overall aesthetic and architectural value.
The building may well have others in the borough.	been constructed as a taxi office, a function it still fulfils today. It is a rare building, unlike
timbering with white render There are two small oriel w post at its north end, suppo	etains original/traditional materials, including leaded windows, clay tiled roof, decorative half- ed infill. The two prominent, central bay windows have faux timber braced gables above. indows wither side. The boundary wall is likely to be original as there is a supporting timber rting the roof canopy of the building. The boundary wall is also distinctive, with brick and tile nings. There is a later flat roofed alteration/addition to the south at the boundary with the
11. Historic Interest (Includi	ng Social and Communal Interest)
Scottish Railway. Historic m same time or shortly after.	ginally built in 1885. The station was completely rebuilt in 1932 by the London, Midland and napping is a little ambiguous, but it seems probable that the building was built either at the
12. Group Value	
May have some group valu architectural style.	e in its association with the station building, though it contrasts in terms of appearance and
13. Landmark Status / Tow	nscape Value
The building has landmark position in the street scene.	status and townscape value. Despite its small size it is highly distinctive and in a prominent

14. Archaeological Interest

 Some limited archaeological interest, providing evidence for the continuity and function of the building as a taxi office.

 15. Overall Condition
 Fair

 Notes:
 The building and in particular its façade are in need of some upkeep. One toplight leaded window is missing. The building is rare and distinctive, potentially still fulfilling its original intended function as a cab office.

 16. Recommended for inclusion
 Yes

 17. Date of assessment
 28/03/2024

# SAN11: Upminster Bridge Station

#### **Section A: General Information**

1. Name	Upminster Bridge Station	
2. UID	SAN11	
3. Address	Upminster Road,	
	Hornchurch	
4. Postcode	RM12 6PL	
5. Grid Ref	TQ 55084 86808	
6a. Conservation Area	No	
6b. If yes, which CA		
7. Description (Including		
		apets, double-height atrium in the centre in octagonal form.
		ver open portico, shopfronts on either side. London Underground

roundel sign on post above main entrance. Tubular railing on ground level roof parapet.

8. Age	1914-1947			
Exact date (if known):	1932-1934			
9. Authenticity	A single significant phase with some alterations and/or extensions			
10. Architectural and Artistic	c Interest			
Attractive Art Deco form an architectural interest.	d brick detailing. The octagonal atrium, stepped up parapet and brickwork detailing are of			
11. Historic Interest (Includi	ng Social and Communal Interest)			
He designed several railwa increased local demand res	by William Henry Hamlyn who was architect for the London Midland and Scottish Railway. y stations in the 1930s. The construction of the building as an infill station illustrates the sulting from the residential expansion of Upminster after the First World War. The station c Upminster Bridge over the River Ingerbourne.			

# 12. Group Value

Some group value with the other stations along the railway line.

#### 13. Landmark Status / Townscape Value

The building has considerable landmark status deriving from its prominent position, functional character and attractive architectural form and design.

#### 14. Archaeological Interest

Some archaeological interest as evidence of 1930s construction techniques and station design.			
15. Overall Condition	Good		
Notes:			
16. Recommended for inclusion		Yes	
17. Date of assessment		11/01/2024	

# SAN12: Langtons Primary School

#### **Section A: General Information**

1. Name	Langtons Primary School	
2. UID	SAN12	
3. Address	Westland Avenue, Hornchurch	
4. Postcode	RM11 3SD	and the second s
5. Grid Ref	TQ 54078 87283	
6a. Conservation Area	No	
6b. If yes, which CA		
7. Description (Including	Asset Type)	
An early twentieth centur	ry large purpose-built school constru	icted of red bricks and stone dressing in Queen Ann

An early twentieth century large purpose-built school constructed of red bricks and stone dressing in Queen Ann Revival style. The entire range is symmetrical, comprises a setback central section with a forecourt formed by two large projecting gables, the two side ranges- each with two gables. Plain tile roofs with finials and two tall cupolas surmounting the side ranges. Central section provides separate entrances for boys and girls through semi-circular arches on columns and large key-stones, date carved between. Stone entablature above door carved with '*Hornchurch Board Schools*'. Unsympathetic top-pivoting windows throughout.

8. Age	1840-1913				
Exact date (if known):	1902				
9. Authenticity	A single significant phase and which is largely intact				
10. Architectural and Artistic	c Interest				
The building is of considerable architectural interest deriving from its high-quality precise design and build quality. It retains its form, character and the majority of its architectural features. The symmetry and articulation in the front elevation, as well as the brick and stone works, are of high aesthetic value. The modern replacement windows undermine its architectural interest.					
11. Historic Interest (Includi	ng Social and	d Communal Interest)			
The original Langton's Junior and Infants School, now the School House and Halls at North Street, was taken over by the School Board in 1889 and constructed this school in 1902.					
12. Group Value					
The building shares a group value with School House and Halls at North Street due to their historic relationship as one educational institute.					
13. Landmark Status / Townscape Value					
The building has considerable landmark quality deriving from its large scale frontage that dominates much of Westland Avenue. Owing to its high-quality formal design and attractive architectural features and detailing, the building makes an important contribution to the streetscene as well as the local townscape. The school is of social and communal value as the place of education for many generations of local children.					
14. Archaeological Interest					
N/A					
15. Overall Condition	5. Overall Condition Good				
Notes:					
16. Recommended for inclu	ision	Yes			
17. Date of assessment	17. Date of assessment 11/12/2023				

# St Edward's

# SE1: Trinity Methodist Church

### **Section A: General Information**

1. Name	Tripity Mathadiat Church	
	Trinity Methodist Church	
2. UID	SE1	
3. Address	Angel Way, Romford	
4. Postcode	RM1 1JH	ARA
5. Grid Ref	TQ50985 88853	
6a. Conservation	No	
Area		
6b. If yes, which CA		
		This Mathematical Sciences         This Mathematical Sciences         Science Laboration Sciences
7 Description (Inclu		Libraries Local Studies
7. Description (Inclu	uaing Asset Type)	

Late nineteenth century Wesleyan Methodist Chapel. Red Brick with Bath stone dressings under a slate roof. Crossshaped plan, three bay nave with buttressed aisles, transepts and chancel. Later church hall to eastern end in similar materials. Detailed western elevation with central pitched gable flanked by two tall brick pinnacles with lead roof and two smaller pitched gables. Main entrance through a central moulded arched doorway with triangular pediment, above which there are lancet windows, surmounted by a recessed arch. Brick detailing at first floor level and within the gable. A projection either side of the west elevation contain staircases leading to the end gallery, with a pair of lancet windows at first floor level and gable rose windows. South and north aisles have three pairs of windows with stone surrounds. Two louvred triangular roof windows above the nave. Transepts have two large two lights windows with tracery and large rose window to the gable.

8. Age	1840-1913				
Exact date (if known):	1887				
9. Authenticity	Authenticity A single significant phase with some alterations and/or extensions				
10. Architectural and Artistic	c Interest				
The church is a good example of late nineteenth century Gothic revival style of architecture. It was designed by Charles Bell F.R.I.B.A. who designed more than 60 Wesleyan Methodist chapels across the country during the late nineteenth century. Its architectural and artistic interest derives from its symmetrical plan and elevation, its form and proportions, and the variety of high quality details and materials.					
11. Historic Interest (Includi	ng Social and	d Communal Interest)			
Trinity Methodist Church was founded in 1827 in a chapel on Mawney Road (later Angel Way). In 1887 the chapel was sold to the Salvation Army and a new church was built to serve the rapidly developing Mawneys Estate. Trinity Hall, built behind the church in 1899, was used for Sunday school and other activities. New vestries were added in 1923 and major alterations carried out in 1936, and the church was bombed during the Second World War in 1940. Following the sale at auction in 1883 of the Manor of Mawneys, the area was laid out for housing development. By 1899 the development covered the area north-west of Romford, and this included the line of Mawney Road, with Mawney Road School and new swimming baths, now both demolished. The Church is representative of a period in the growth of Romford into a popular suburb.					
12. Group Value					
Trinity Methodist Church and The Mawney Arms share some group value as part of the planned development of Mawney Road.					
13. Landmark Status / Townscape Value					
The Church was designed and built as a landmark within the new development, with its prominent location at the end of Mawney Road. the construction of the ring road in the 1970s has greatly affected its visual link with the Mawneys Estate, and the Church now sits at the end of Angel Way, overlooking a dual carriageway. Its form and the many attractive architectural details still make it a prominent building within the streetscene.					
The archaeological value of the church is inherent in the building's fabric providing evidence of late nineteenth century					
construction techniques and use of materials.					
15. Overall Condition					
Notes:					
16. Recommended for inclu	Ision	Yes			
17. Date of assessment	17. Date of assessment 19/01/2024				

# SE2: Gidea Park Preparatory School and Nursery (Balgores House)

#### **Section A: General Information**

1. Name	Gidea Park Preparatory Scl	hool and Nursery (Balgores House)
2. UID	SE2	
3. Address	Gidea Park Preparatory	
	School and Nursery, 2,	
	Balgores Lane, Romford	<b>A B</b>
4. Postcode	RM2 5JR	
5. Grid Ref	TQ 52493 89756	
6a. Conservation Area	Yes	
6b. If yes, which CA	Gidea Park Conservation Area	
7. Description (Including	Asset Type)	
A large Victorian country	house, constructed in yellow	stock bricks. Main range of three bays with symmetrical façade

A large Victorian country house, constructed in yellow stock bricks. Main range of three bays with symmetrical façade, large segmental arched windows under gauged brick lintels, ground floor arches have keystone motif, vertical recessed brick panels at ends. Hipped slate roof with several tall brick chimney stacks.

8. Age	1840-1913			
Exact date (if known):	c.1851			
9. Authenticity	A single significant phase with some alterations and/or extensions			
10. Architectural and Artistic	c Interest			
Classical influences. It has	ble architectural interest deriving from its character as a Victorian country house with high material quality and workmanship. The brick detailing, elaborate entrance porch and articular interest. The late twentieth century external staircase on the north elevation is a			
11. Historic Interest (Includi	ng Social and Communal Interest)			
to Balgores Estate. It was c Estate was sold to Herbert	algores House. It is depicted on the first edition OS map within extensive gardens, belonging onstructed in c.1851 but the estate and an earlier house existed before. In 1910, Balgores Raphael acting for Gidea Park Ltd. During the Gidea Park Exhibition in 1911, Balgores shment facility for the visitors.			



1924 photo of Balgores House, (source: Havering Libraries-Local Studies)

Balgores House accommodated Belgian refuges of First World War. In 1916 it was offered to the Artists Rifles, a volunteer regiment of the British Army. During this time, the war poet Wilfred Owen was based in Balgores House. In 1919, Balgores House was purchased by James Parkinson who founded Gidea Park College. The school moved to Balgores House in 1921 and recognised as a preparatory school to Royal Liberty School.

 12. Group Value

 N/A

 13. Landmark Status / Townscape Value

 The building has considerable landmark quality and makes an important contribution to the local townscape and streetscene. It has been identified as making a positive contribution to the character and appearance of Gidea Park Conservation Area.

 14. Archaeological Interest

 Surviving original fabric contributes to its intrinsic archaeological interest.

 15. Overall Condition

 Good

 Notes:

 16. Recommended for inclusion

 Yes

 17. Date of assessment

# SE3: 81 Eastern Road (The Orchard)

#### **Section A: General Information**

1. Name	81 Eastern Road	
2. UID	SE3	State - Contraction
3. Address	Eastern Road, Romford	
4. Postcode	RM1 3PB	
5. Grid Ref	TQ51773 88787	
6a. Conservation	No	
Area		
6b. If yes, which		
CA		CONTRACTOR OF A CONTRACTOR OF
7. Description (Incl	uding Asset Type)	·
		Deserved central entrance flenked by projecting have behind a load and

Two-storey, three bay red brick Victorian Villa. Recessed central entrance flanked by projecting bays behind a lead and cast iron Veranda-style porch at ground floor. Stone string course above. Three sash windows on upper elevation with diamond string course and decorative stone tiles within the brick arch. Gable window on each side elevation. Slate roof with cocks-comb crested ridge tiles and finials. Crazy stone front boundary wall with piers at each side of both entrances, one surviving stone ball finial on the top of the easternmost pier.

8. Age	1840-1913			
Exact date (if known):				
9. Authenticity	A single significant phase with some alterations and/or extensions			
10. Architectural and Artistic	c Interest			
The house has strong architectural character of a Victorian Villa and is representative of the excellent design and build quality surviving from the rapid development of Eastern and Western Roads from 1851 onwards. The overall form, proportion of the house, its intricate detailing and features contribute to its architectural interest and represents the quality and effort put into domestic Victorian architecture and building.				
11. Historic Interest (Includi				
The house is representative of the rapid development of Western and Easter Roads undertaken in 1851 by the National Freehold Land Society, which had acquired the manor of Stewards on the east side of South Street, near Romford station. By 1854 Western and Eastern Roads, and the southern end of Junction Road had been built, and many plots sold.				
12. Group Value				
The house shares a strong group value with the other surviving Victorian properties along Eastern Road, and their architectural and historical interest are also shared.				
13. Landmark Status / Townscape Value				
The house makes an important contribution to the streetscene and local townscape.				
14. Archaeological Interest				
Some archaeological value from the surviving original fabric.				
15. Overall Condition Good				
Notes:	Notes:			
16. Recommended for inclu	Ision	Yes		
17. Date of assessment	17. Date of assessment 19/01/2024			

# SE4: 84 and 86 (Roseville and Craigville) Eastern Road

#### **Section A: General Information**

1. Name	84 and 86 (Roseville and Craig)	<i>i</i> ille) Eastern Road
2. UID	SE4	
3. Address	Eastern Road, Romford	1
4. Postcode	RM1 3QA	
5. Grid Ref	TQ51792 88757	
6a. Conservation Area	No	
6b. If yes, which CA		
7. Description (Incl	uding Asset Type)	
Two and a half stor	rey pair of semidetached brick ho	uses with stone dressings, slightly recessed central bay, flanking

Two and a half storey pair of semidetached brick houses with stone dressings, slightly recessed central bay, flanking bays feature two steep-pitched gables fronting the road. Symmetrical facade with projecting double height bays; top-hung uPVC windows throughout. Central entrances under recessed porch. Two central dormer windows with decorative barge boards. Slate roof with looped ridge tiles and finials.

8. Age	1840-1913		
Exact date (if known):			
9. Authenticity	A single significant phase with some alterations and/or extensions		
10. Architectural and Artistic	c Interest		
The house has strong architectural character of a Victorian Villa and is representative of the excellent design and build quality surviving from the rapid development of Eastern and Western Roads from 1851 onwards. The overall form, proportion of the house and many detailing and features contribute to its architectural interest and represent the quality and effort put into domestic Victorian architecture and building.			
11. Historic Interest (Includi	ng Social and	Communal Interest)	
The house is representative of the rapid development of Western and Easter Roads undertaken in 1851 by the National Freehold Land Society, which had acquired the manor of Stewards on the east side of South Street, near Romford station. By 1854 Western and Eastern Roads, and the southern end of Junction Road had been built, and many plots sold.			
12. Group Value			
The house shares a strong group value with the other surviving Victorian properties along Eastern Road, and their architectural and historical interest are also shared.			
13. Landmark Status / Townscape Value			
The house makes an important contribution to the streetscene and local townscape.			
14. Archaeological Interest			
Some archaeological value from the surviving original fabric.			
15. Overall Condition Good			
Notes:			
16. Recommended for inclu	16. Recommended for inclusion Yes		
17. Date of assessment 19/01/2024			

### SE5: 90 Eastern Road

#### **Section A: General Information**

1. Name	90 Eastern Road, Romford	
2. UID	SE5	and the second
3. Address	Eastern Road, Romford	
4. Postcode	RM1 3QA	
5. Grid Ref	TQ51829 88778	
6a. Conservation Area	No	
6b. If yes, which CA		
7. Description (Inclu	uding Asset Type)	

Two storey yellow brick building with stone detailing. Projecting pitched gable to left side of front elevation, containing double-height canted bay window with single-pane sash windows. Modern entrance door and ground floor window to the right side with traditional single pane sash windows at first floor.

Hipped slate roof with large cornice supported by brackets, simple cresting and fretted bargeboards to the gable.

8. Age	1840-1913			
Exact date (if known):				
9. Authenticity	A single significant phase with some alterations and/or extensions			
10. Architectural and Artistic	c Interest			
The house has strong architectural character of a Victorian Villa and is representative of the excellent design and build quality surviving from the rapid development of Eastern and Western Roads from 1851 onwards. The overall form, proportion of the house, its intricate detailing and features contribute to its architectural interest. The elaborate detailing in the bay windows and barge board makes the house represents the quality and effort put into domestic Victorian architecture and building.				
11. Historic Interest (Includi	ng Social and	Communal Interest)		
The house is representative	e of the rapid	development of Western and Easter Roads undertaken in 1851 by the		
		ad acquired the manor of Stewards on the east side of South Street, near		
	Vestern and E	astern Roads, and the southern end of Junction Road had been built, and		
many plots sold.				
	12. Group Value			
The house shares a strong group value with the other surviving Victorian properties along Eastern Road, and their architectural and historical interest are also shared.				
13. Landmark Status / Townscape Value				
The house makes an important contribution to the streetscene and local townscape.				
14. Archaeological Interest				
Some archaeological value from the surviving original fabric.				
15. Overall Condition	Good			
Notes:	Notes:			
16. Recommended for inclu	ision	Yes		
17. Date of assessment 19/01/2024				

# SE6: 10 Gilbert Road

#### **Section A: General Information**

1. Name	10 Gilbert Road, Romford			
2. UID	SE6			
3. Address	10 Gilbert Rd, Romford			
4. Postcode	RM1 3BX			
5. Grid Ref	TQ 51720 89193			
6a. Conservation	No			
Area				
6b. If yes, which CA				
7. Description (Includir	uding Asset Type)			
Two-storey detached house, yellow stock brick construction with red brick detailing, prominent gable over full height				
square bay window with stucco dressing. L-shape planform with a cross gabled slated roof and two-storey bay to the				
right under a low lean-to roof with small gable over first floor window. Single storey garage addition to left. Several				
extensions to the rear.	extensions to the rear.			

#### Section B – Assessment

8. Age	1840-1913		
Exact date (if known):			
9. Authenticity	A single significant phase with some alterations and/or extensions		
10. Architectural and Ar			
A good and relatively ur	altered example of a late nineteenth century detached house. Good quality materials and ered gable with finial, bay windows, timber entrance door and timber porch are of interest.		
11. Historic Interest (Inc	uding Social and Communal Interest)		
	ation, but a good example of the late nineteenth century development of the area.		
12 Croup Value			
12. Group Value			
N/A			
13. Landmark Status / Townscape Value			
As one of the earlier buildings on the street and due to its prominent scale and design, it is of townscape value and makes a positive contribution to the streetscene.			
14. Archaeological Interest			
Some archaeological value in the original fabric of the building.			
15. Overall Condition Good			
Notes:			
16. Recommended for i	clusion Yes		
17. Date of assessment 28/03/2024			

# SE7: 25-35 High Street, Romford

#### **Section A: General Information**

1. Name	25-35 High Street, Romford		
2. UID	SE7	SE7	
3. Address	25 High Street,		
	Romford		
4. Postcode	RM1 1JL		

5. Grid Ref	TQ 51062 88758	
6a. Conservation Area	Yes	
6b. If yes, which CA	Romford Conservation Area	
7. Description (Include		
7. Description (Inclue		rtice forming a three stores torrace of shape. The six properties are
		rties forming a three-storey terrace of shops. The six properties are

articulated by stucco pilasters with ball top capitals, shopfronts are divided by pilasters with decorative consoles. Attractive terracotta detailing on gables and parapet across the facade. Nos. 27 and 33 have canted oriel windows on first floor and elliptical arched windows on second floor, whilst others have flat arched windows to both floors. Steep pitched tiled roof with three regularly spaced tall hexagonal chimneystacks. Poor quality shopfronts and unsympathetic window replacements.

8. Age	1840-1913		
Exact date (if known):			
9. Authenticity	A single significant phase with some alterations and/or extensions		
10. Architectural and Ar	tistic Interest		
Conservation Area Cha well-detailed late 19th c	est of its original architectural features and intricate detailing which is of high quality. Romford aracter Appraisal identifies it as " <i>a rare surviving example in the Conservation Area of modest century commercial development</i> ". Unsympathetic UPVC windows across the façade and the olement the quality of the building, but its unique architectural interest remains intact.		
11. Historic Interest (Inc	cluding Social and Communal Interest)		
The building is of local l nineteenth century.	The building is of local historic interest and illustrates the commercial growth of Romford town centre in the late- nineteenth century.		
12. Group Value			
The building shares gro	oup value with The Woolpack Inn at 48 High Street (locally listed).		
13. Landmark Status / Townscape Value			
	Considerable landmark quality deriving from its scale and attractive façade. The building makes a positive contribution to the streetscene in the town centre.		
14. Archaeological Inter	rest		

Surviving original fabric contributes to its intrinsic archaeological interest.			
15. Overall Condition	Good		
Notes:			
16. Recommended for inclusion		Yes	
17. Date of assessment		28/03/2024	

# SE8: Prudential Building

#### **Section A: General Information**

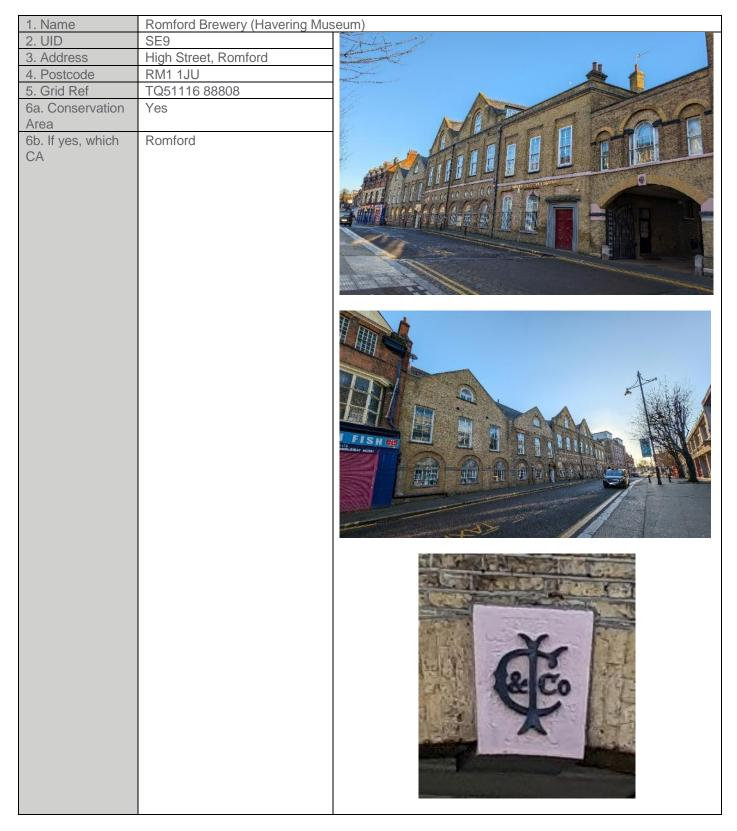
1. Name	Prudential Building	
2. UID	SE8	
3. Address	High Street, Romford	
4. Postcode	RM1 3RA	
5. Grid Ref	TQ51172 88851	
6a.	Yes	
Conservation		
Area		
6b. If yes, which	Romford	
CA		
		fighters fairer
		CONTRACT STATEMENT AND
		CASH WAR AND A CASH AND A CASH
		NSTANT LOANS
		Aleculus Consistenti The WAY
		<del>-11</del>
7. Description (Inc	cluding Asset Type)	


This is a late 1920s-early 1930s four storey corner brick construction with stone dressings and brick quoin detail at the corners, forming the shoulder of South Street and High Street. The apex of the building is three bays, facades along South Street and High Street are symmetrical and consist in five bays each. Ground floor has been converted to modern shop fronts. Timber frame sash windows throughout, with arched lintels at first floor level. Two pedimented window surrounds to the two central bays of the main facades. Side entrance on High Street with stone pediment. Modern tile mansard roof, originally slate, with protruding dormer windows.

8. Age	1914-1947		
Exact date (if known):			
9. Authenticity	A single significant phase with some alterations and/or extensions		
10. Architectural and Artistic	c Interest		
The building uses high quality materials and design indicative of the Neo-Georgian style. It is demonstrative of the development of Romford during the 1920s-30s as a commercial centre. It is a high quality historic building, forming one corner of the historic crossroads at the bottom of Market Place, and complements the classical design of the other two locally listed buildings.			
11. Historic Interest (Includi	ng Social and	Communal Interest)	
12. Group Value			
The building shares a strong group value with the Coop Bank building, the Golden Lion pub and Prudential Building, forming the crossroads between South Street, North Street, High Street and Market Place.			
13. Landmark Status / Tow	13. Landmark Status / Townscape Value		
Prudential Building is part of the principal group of buildings for which the Romford Conservation Area was designated to protect. It is part of a key view from South Street to North Street through the crossroads, and makes a positive contribution to the street scene in the town centre.			
14. Archaeological Interest			
15. Overall Condition	Good		
Notes:			
16. Recommended for inclu	Ision	Yes	
17. Date of assessment 19/01/2024			

# SE9: Romford Brewery (Havering Museum)

#### **Section A: General Information**





#### 7. Description (Including Asset Type)

Extensive range of late nineteenth buildings fronting the High Street. The central section is a three storeys six bays stock brick construction with, with red brick piers and window arches to ground floor. Semi-circular headed windows to ground floor under relieving arches with a pair of small circular windows overhead. Above a stucco band terminating in flat scrolls. Six sash windows to upper floor set in square recessed panels. Brick on edge cornice. Two large gables facing High Street with large semi-circular headed windows. Two stones set in front wall with the following inscriptions: *'GEORGE II REGIS / Anno Imperii Decimo / Readificatus'* 

'This stone was removed from the parapet of the old bridge in the High Street. Demolished 1906' Later three storey six bay gabled additions to the East in similar style. Later three storey three bays addition to the west, with main entrance within stone surround. Coach access to the west of the main buildings with timber sash windows set within relieving arches at first floor. Pitched slate roofs.

#### Section B – Assessment

8. Age	1840-1913	
Exact date (if known):	1851	
9. Authenticity	A single significant phase with significant alterations and/or extensions	
10. Architectural and Artisti	c Interest	
	t feature of the Romford Conservation Area. Inherent architectural interest of the group of nineteenth century industrial use and traditional construction using well-proportioned form, variety of details.	
11. Historic Interest (Includi	ing Social and Communal Interest)	
nineteenth Century and the extended after the Second the 1970s, the brewery cov and much of the site was d	/ was established on the High Street in Romford in 1799. It was greatly extended in the later buildings on the High Street were built in 1851 to designs by Charles Dyson. It was further World War, steadily becoming Romford's main industry. At the height of its operation during ered 20 acres and employed over a thousand workers. The brewery was closed in 1993 emolished. The buildings fronting High Street remain as testament to the brewery and its f Romford. Today the buildings have been redeveloped to form part of a shopping centre, Museum.	
12. Group Value		
century, particularly with re-	In important element within the economy of Romford in the nineteenth and twentieth gards to hospitality. The Ind Coope Brewery owned and/or built most of the pubs in the area, te Hart, which was built as the brewery Tap House, The Bull Inn, The Woolpack Inn and the	

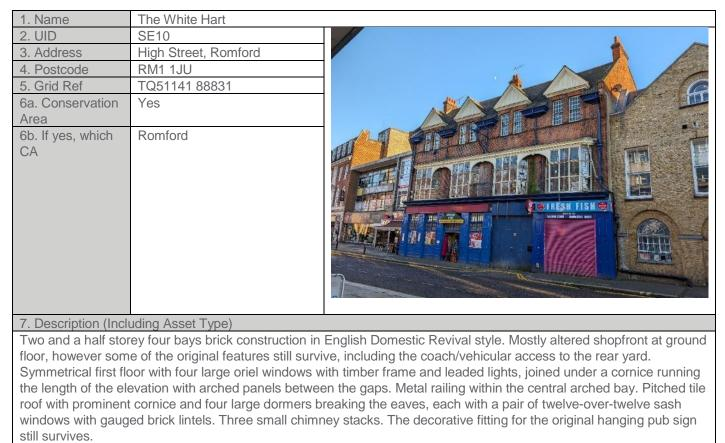
Sun Public House. These buildings shares group value. 13. Landmark Status / Townscape Value The building deminates the centre of High Street and is a significant entity in this row. It strengly centributes to the

The building dominates the centre of High Street and is a significant entity in this row. It strongly contributes to the historic core of Romford, which is designated as a conservation area.

14. Archaeological Interest				
The surviving original fabric is of archaeological value.				
15. Overall Condition	Good	Good		
Notes:				
16. Recommended for inclusion		Yes		
17. Date of assessment		19/01/2024		

### SE10: The White Hart

#### **Section A: General Information**



The pub has been first renamed The Bitter End and is now in commercial use, however much of the building appears vacant.

8. Age	1840-1913			
Exact date (if known):	1896			
9. Authenticity	A single significant phase with some alterations and/or extensions			
10. Architectural and Artistic	c Interest			
8 8	nple of English Domestic Revival Style using red brick, white woodwork, and an eclectic istinctive features which contribute to its architectural and artistic interest.			
11. Historic Interest (Includi	ng Social and Communal Interest)			
the mid-seventeenth Centur Commissioners. The White The Pub has been a major until it was closed in the ear	Traced as far back as 1489 when it was a significant coaching inn. During the Civil War in ry, the building was used to hold meetings between Deputy Lieutenants and Parliamentary Hart In was Romford's main hotel during the eighteenth and much of the twentieth century. venue for clubs, society and civic events in Romford during most of the twentieth century, 1y 2000s. wilt in 1898, and stands on the same site as the fifteenth century coaching inn.			

The pub shares group value with the adjoining Ind Coope Brewery who replaced the old White Hart Coaching Inn with the present building as a Tap House for the Brewery.

13. Landmark Status / Townscape Value

The building stands at the top of the High Street near the Market Square, and is a significant entity in this row. It contributes to the historic core of Romford, which is designated as a conservation area.

14. Archaeological Interest

Some archaeological value from the surviving original fabric.

# SE11: The Woolpack Inn

#### **Section A: General Information**

1. Name	The Woolpack Inn	
2. UID	SE11	
3. Address	High Street, Romford	
4. Postcode	RM1 1JL	
5. Grid Ref	TQ51037 88769	
6a. Conservation	Yes	
Area	100	
6b. If yes, which CA	Romford	
7. Description (Incl	luding Asset Type)	
Late-nineteenth ce	entury, purpose built public house with res	idential use at first and second floor. Three storey, red brick
		chimney to Angel Way. Slate, hipped roof with projecting
		parge boards. Ground floor rendered with projecting
		Dental string course around both frontages above first
		ffering sizes at first and second floor. Tiled signs <i>Ind</i> ,
	out above ground floor cornice on both Ai	ngel Way and High. Early-twenty first century, three storey
rear extension.		

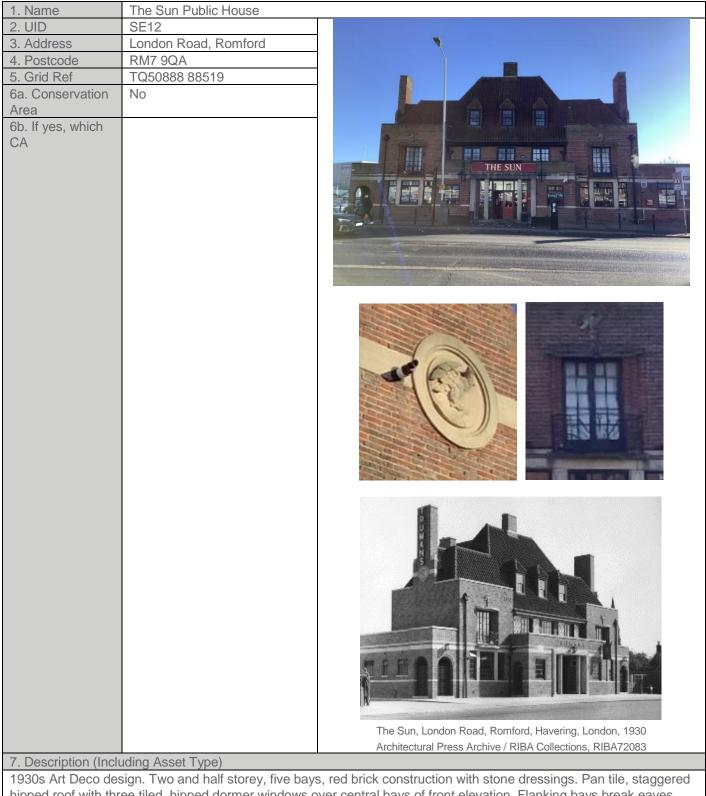
8. Age	1840-1913			
Exact date (if known):	1890s			
9. Authenticity	A single significant phase with some alterations and/or extensions			
10. Architectural and Artistic	c Interest			
removed the unsympathetic	or a number of years. Refurbishment and extension works carried out in 2013-14 have c render to the first and second floor and reinstated much of the external features and ously removed or concealed and contribute to the architectural and artistic interest of the			

11. Historic Interest (Including Social and Communal Interest)				
The pub was built sometime after 1888 as part of the planned house development which followed the sale at auction in				
1883 of the Manor of Mawn	1883 of the Manor of Mawneys. By 1899 development covered the area north-west of Romford, and this included this			
		nown as Angel Way. Soon after its construction, severe flooding damaged		
much of the property at the	site which wa	is mainly occupied by dwellings and shops. The Pub is representative of a		
period in the growth of Rom	ford into a po	pular suburb.		
12. Group Value				
The pub shares group value with the historic site of the Ind Coope and Co Brewery on the opposite side of High Street,				
now Havering Museum.	now Havering Museum.			
13. Landmark Status / Towr	13. Landmark Status / Townscape Value			
The Woolpack occupies a key site on the corner of Angel Way and provides a focal point for the Conservation Area				
and the High Street. It is an important historic building on this streetscape and the High Street, located amongst much				
modern development.				
14. Archaeological Interest				
The archaeological value of the pub is inherent in the building's fabric and design, providing evidence of late nineteenth				
century construction techniques and use of materials.				
15. Overall Condition	Good			
Notes:				
16. Recommended for inclu	ision	Yes		
17. Date of assessment		19/01/2024		

17. Date of assessment

# **SE12: The Sun Public House**

#### Section A: General Information



hipped roof with three tiled, hipped dormer windows over central bays of front elevation. Flanking bays break eaves line, with projecting flat roofed elements. The three central bays feature a projecting porch at ground floor, creating a terrace for the first-floor windows above. The ground floor, side arched entrances to the porch have now been bricked up and access is primarily from the front, in the centre of the porch. Main entrance set back within the prominent stone surround supported by two fluted stone columns, flanked by one window on each side. The two bays at each side of the entrance have three windows at ground floor with semi-circular balconies at first floor level above. Balconies feature metal railings modelled into an attractive sun-ray designs typical of Art Deco and scalloped canopies, each topped with a sculptured eagle relief. Ground floor windows are a twentieth-century replacement casements, first floor and dormer windows are likely to be original or a sympathetic replacement. One storey side extension on each side of the main building, the west one extended. Three tall and prominent brick chimney stacks, one on each flank wall with bass relief, and a smaller one centrally in the roof.

8. Age	1914-1947		
Exact date (if known):	1937		
9. Authenticity	A single significant phase with some alterations and/or extensions		
10. Architectural and Artistic	Interest		
style. The symmetrical and	The building is a good example of purpose-built pub which uses many architectural features typical of the Art Deco style. The symmetrical and well-proportioned form and façade, the attractive roofscape and good quality Art Deco detailing contribute to its architectural interest.		
11. Historic Interest (Includi	g Social and Communal Interest)		
An inn by this name was first built on this land in 1632. This building was demolished in 1936, and the present building was constructed. Nikolaus Pevsner in the Buildings of <i>England series, London 5: East</i> attributes this public house to the architect A. E. Sewell, who was the lead in-house architect for Truman's Brewery between 1910 and 1939 and designed many pubs which are now listed.			
12. Group Value			
N/A			
13. Landmark Status / Townscape Value			
The Sun Inn is a substantial building, which is of townscape value and prominent in the street scape, and notable for its clear architectural design.			
14. Archaeological Interest			
Although altered, the building permits appreciation of early twentieth century construction techniques and materials.			
15. Overall Condition Good			
Notes:			
16. Recommended for inclu	sion Yes		
17. Date of assessment	19/01/2024		

### SE13: 40 Main Road

#### **Section A: General Information**

1. Name	Romford Community Health Centre	
2. UID	SE13	
3. Address	40 Main Road, Romford	
4. Postcode	RM1 3BS	
5. Grid Ref	TQ51668 89256	
6a. Conservation	No	
Area		
6b. If yes, which		
CA		
7. Description (Incl	uding Asset Type)	


Double fronted house in red brick with plain clay tile pitched roof. Single, off-centre chimney stack. Casement windows with stained glass lights surviving. Modern flat-roofed extension on west elevation. Two-storey bay window to eastern side, single storey bay to west. Oriel window above central entranceway, exposed eaves and timber detailing to windows.

Currently in use by the NHS, unsympathetic associated signage and ramp present as a result.

8. Age	1840-1913		
Exact date (if known):			
9. Authenticity	A single significant phase with some alterations and/or extensions		
10. Architectural and Artistic	c Interest		
This is an attractive building	g which retain	s many of its original architectural design features.	
The house has strong archi	tectural chara	cter of a Victorian Villa and is representative of the excellent design and build	
		ent of Eastern and Western Roads from 1851 onwards. The overall form,	
		ng and features contribute to its architectural interest and represent the quality	
and effort put into domestic			
	11. Historic Interest (Including Social and Communal Interest)		
The building also has a connection to the Victoria Centre on Pettits Lane (also Locally Listed), as it served as an			
	ancillary inpatients ward building for several years from the late nineteenth Century.		
12. Group Value			
The house shares a strong group value with the Victoria Centre on Pettits Lane.			
13. Landmark Status / Townscape Value			
It sits within its own plot, set back from the main road and makes a positive contribution to the street scape which has			
seen much modern development.			
14. Archaeological Interest			
Some archaeological value from the surviving original fabric.			
15. Overall Condition Good			
Notes:			
16. Recommended for inclu	ision	Yes	
17. Date of assessment	17. Date of assessment 19/01/2024		

### SE14: Hill Court

#### **Section A: General Information**



Two 1930s residential symmetrical blocks, three storeys red brick construction with full height rendered arched gables to the entrance and stairwell bays. The front elevations have projecting bowed windows, typical of the Art Deco style to the central and end bays. All windows have been replaced with uPVC frames. Hipped tile roof with prominent central and end chimney stacks. The two residential blocks are arranged symmetrically around a pleasant verdant communal garden.

8. Age	1914-1947		
Exact date (if known):			
9. Authenticity	A single sig	nificant phase and which is largely intact	
10. Architectural and Artistic			
		nple of quality residential development in Art Deco style, with of this period, such as pleasing symmetry, curvy lines and ornamental details	
11. Historic Interest (Includi	ng Social and	Communal Interest)	
Hill Court was built on the s	ite of a post n	nill and its outbuildings, and later a mansion known as Mill House.	
12. Group Value			
13. Landmark Status / Town	nscape Value		
14. Archaeological Interest			
15. Overall Condition	Good		
Notes:			
16. Recommended for inclu	sion	Yes	
17. Date of assessment 19/01/2024		19/01/2024	

# SE15: Romford Baptist Church

#### **Section A: General Information**

1. Name	Romford Baptist Church	
2. UID	SE15	
3. Address	Main Road, Romford	
4. Postcode	RM1 3BL	
5. Grid Ref	TQ51550 89150	
6a. Conservation Area 6b. If yes, which CA	No	ROMPORD CHURCH Department CHURCH Department
	Including Asset Type)	
Large red brick	building with tiled pitched roof over ce	entral nave and aisles, flat-roofed transepts to northern end. Main

elevation to the North featuring modern entrance porch with pitched roof, flanked on each side by one-storey flat roof vestries. Large round headed window to upper level. Five-bay aisles to the east and west with tall round headed windows. All windows are modern uPVC replacement. Two storey later extensions to rear.

8. Age	1914-1947			
Exact date (if known):	1934			
9. Authenticity	A single significant phase with some alterations and/or extensions			
10. Architectural and Artistic	c Interest			
Despite the alterations and	the loss of significant features as the original brick porch and windows, the architectural and			
artistic interest of the buildin	ng is still evident in its symmetrical plan and elevation, its form, proportions and the use of			
brick for its exterior.				
11. Historic Interest (Includi	ng Social and Communal Interest)			
The Romford Baptist Church was built in 1934 as replacement of Grade II Listed Salem Church, however it was reconstituted in 1936 as a separate church. By 1971 it was one of the largest Baptist churches in England. It is an example of the proliferation and diversification of religious dissent away from the Church of England from the mid- nineteenth Century.				
12. Group Value				
The building shares some g	group value with Grade II Listed Salem Chapel.			

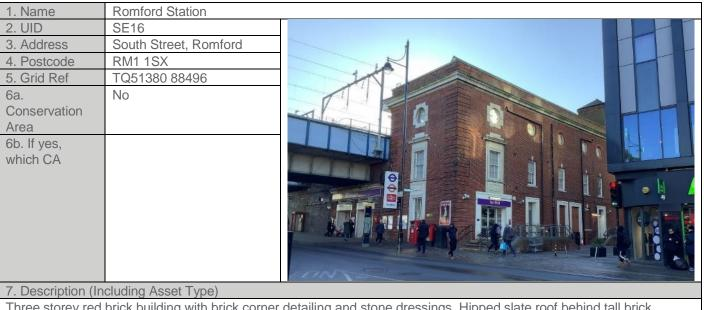
# 13. Landmark Status / Townscape Value

Detached, with a prominent gabled roof, the building has some townscape value. Located directly opposite an entrance to the park, clear views of the building can be gained from some distance, emphasised by its contrasting appearance to its immediate neighbours.

14. Archaeological Interest		
The building has some interest as a 1934 example of an ecclesiastical building.		
15. Overall Condition	Good	
Notes:		
16. Recommended for inclusion		Yes
17. Date of assessment		19/01/2024

# **SE16: Romford Station**

#### **Section A: General Information**



Three storey red brick building with brick corner detailing and stone dressings. Hipped slate roof behind tall brick parapet. One bay overlooking South Street, seven bays along the railway line. The corner bays have stone door and window surrounds at ground and first floor and circular windows with stone dressing at first floor. Windows and doors along the railway line are of similar proportion with simplified details. Projecting moulded stone cornice and brick parapet with stone coping along all elevations. Clock tower with slate roof above the sixth bay from east. A mixture of circular and six-over-six sash and casement windows. Interior largely modern. Four covered platforms with wrought iron railings. Platform canopies have timber valances edging roofline.

8. Age	1914-1947
Exact date (if known):	
9. Authenticity	A single significant phase with some alterations and/or extensions
10. Architectural and Artistic	c Interest
0 0 1	ity materials and design indicative of the Neo-Georgian style. It is demonstrative of the et during the 1920s-30s and makes an important contribution to local character and style.
11. Historic Interest (Includi	ng Social and Communal Interest)
Romford Station was opened in June 1839 to the west of Waterloo Road and was the eastern terminus of the Eastern Counties Railway line from Mile End. In 1844 the station was relocated in its current location, to the east of the previous one. In 1893 a second station was opened on the site to serve the London, Tilbury and Southern Railway. In 1860, the station was remodelled with platforms on each side of the line with access to the new station by a covered walkway. It was connected to the Ind Coope Brewery via a tunnel under the line to allow for transferring goods via railway. The current building facing South Street was likely built in the late 1930s and contemporary with the Gas Works Showroom on the opposite side. The station is indicative of the area's nineteenth century expansion and economic growth due to the introduction of railway connections and further commercial development of South Street in the 1930s.	
12. Group Value	
In terms of group value, the station is similar in design to other locally listed 1930s buildings along South Street, namely the Gas Works Showroom, the Co-op, the Prudential Building and Lloyds Bank.	
13. Landmark Status / Tow	nscape Value
The building has low landmark status as it runs away from the street, along the railway line, meaning it has a low presence on the primary streetscene, with only one bay facing on to South Street, an important thoroughfare.	
14. Archaeological Interest	

Some archaeological value as it is representative of late nineteenth century building techniques and use of materials		
which reflects architectural fashions of the time.		
15. Overall Condition	Good	
Notes:		
16. Recommended for inclusion		Yes
17. Date of assessment		19/01/2024

# SE17: 62-76 Western Road

#### **Section A: General Information**

	CO ZC Western Dood
1. Name	62-76 Western Road
2. UID	SE17
3. Address	Western Road, Romford
4. Postcode	RM1 3LP
5. Grid Ref	TQ51725 88927
6a.	No
Conservation	
Area	
6b. If yes,	
which CA	
7. Description (In	ncluding Asset Type)
	n semi-detached houses constructed in 'Villa' style.
	are a pair of semidetached brick dwellings with rendered ground floor. Symmetrical façade with
	porch entrances at each side and projecting bays at ground floor. Hipped tiled roof with central
chimney stack.	
	are two pairs of semidetached villas. Two storey yellow brick construction with stone detailing around
	ors. Number 68 has pebbledash render to the exterior. Symmetrical facades with projecting bays at
	king recessed porches. Shallow tile roof concealed behind rendered parapet with prominent cornice.
	been replaced with varying success on numbers 66, 68 and 70. Storm porch infilled on number 66. End
	removed on number 66.
	ated 1867 and are a pair of semidetached villas with gables fronting onto Western Road. Two storey
	struction with red brick details and brick quoins at the corner and around first floor windows.
<i>v</i>	and with any string of any string of the floor floor floor floor and all the control and all the string of the str

Symmetrical façade with projecting bays at ground floor flanking recessed storm porches. Two sash windows at first floor. Tiled roof with end chimney stacks.

8. Age	1840-1913
Exact date (if known):	
9. Authenticity	A single significant phase with some alterations and/or extensions
10. Architectural and Artistic Interest	

These houses have strong architectural character of Victorian Villas and are representative of excellent design and build quality with little alteration, surviving from the rapid development of Eastern and Western Roads from 1851 onwards. The overall form, proportion, intricate detailing, and features contribute to their architectural interest. The elaborate detailing in the bay windows and door surround of Nos. 66-72 make these houses more attractive. These buildings represent the quality and effort put into Victorian architecture and building, even for domestic homes.

### 11. Historic Interest (Including Social and Communal Interest)

This group of houses is representative of the rapid development of Western and Easter Roads undertaken in 1851 by the National Freehold Land Society, which had acquired the manor of Stewards on the east side of South Street, near Romford station. By 1854 Western and Eastern Roads, and the southern end of Junction Road had been built, and many plots sold.

12. Group Value

These buildings share a strong group value, and their architectural and historic interest are also shared.

19/01/2024

13. Landmark Status / Townscape Value

The row sits in a prominent position on Western Street. Their strong design dominates the surrounding post-war developments. They make an important contribution to the streetscene and local townscape.

14. Archaeological Interest

These houses have some archaeological value from the surviving original fabric.

15. Overall Condition


Notes: 16. Recommended for inclusion Yes

Good

16. Recommended for inclusion17. Date of assessment

### SE18: The Bull Inn

#### **Section A: General Information**



pilasters and rendered ground floor. Main entrance in centre of front elevation under substantial entablature and oriel window at first floor. Two bays of leaded casement windows either side of the main entrance. The side bays have smaller entrances at ground floor. Arched coach entrance to the rear courtyard at the eastern end. Pitched slate roof behind brick parapet with stone coping, flat roof above the coach entrance. Two central brick chimney stacks.

8. Age	1914-1947
Exact date (if known):	1928
9. Authenticity	A single significant phase with some alterations and/or extensions
10. Architectural and Artistic	c Interest
population. It is of Neo-Geo	nple of an Improved Public House which were built after World War I to support the growing rgian design inspired by traditional coaching Inns. The architectural interest of the building /mmetrical frontage overlooking Market Square, with visual and historic interest when 1960s and 70s neighbours.
11. Historic Interest (Includi	ng Social and Communal Interest)
11. Historic Interest (Including Social and Communal Interest) The site has been used as a public house since at least the seventeenth century. There have been three different buildings called the Bull Inn on this site, the first was demolished and replaced in 1880, and the second in 1928, when the existing building was constructed. The pub was leased since 1865 to the Ind Coope Brewery of Romford who later in 1927 obtained permission for rebuilding the pub as an 'improved pub' according to modern standards. The new pub was designed by J.W. Hammond and Thomas Jenkins. The Bull and The Lamb are the only two surviving of the many 1930s Market Place pubs. As a purpose-built public house, the building is an important venue in the centre of town and has long-standing communal value as a place where the community can socially interact.	
12. Group Value	
I he building share group va	alue with The Lamb and The Romford Brewery.
13. Landmark Status / Town	nscape Value

The building contributes positively to the streetscape, and is a positive feature meaning it has townscape value.		
14. Archaeological Interest		
N/A		
15. Overall Condition	Good	
Notes:		
16. Recommended for inclusion		Yes
17. Date of assessment		19/01/2024

# SE19: The Mawney Arms

#### **Section A: General Information**

1. Name	The Mawney Arms
2. UID	SE19
3. Address	Mawney Road, Romford
4. Postcode	RM7 7HT
5. Grid Ref	TQ50556 88922
6a. Conservation	No
Area	
6b. If yes, which CA	
	The Meureeu Arrest Developed 4004 Hereiters Libra in the 10th P
7 Description (Incl	The Mawney Arms, Romford, 1894, Havering Libraries Local Studies
7. Description (Incl	
	ntury public house. Two storey red brick construction with moulded brick band courses between
	brs. Tiled roof with brick chimneys. Originally two gables with lower projecting two storey gabled

porch over the main arched entrance. Extended in the early twentieth century with the addition of the westmost gable.

Red brick ground floor with tile hanging at first floor. Timber casement windows throughout, of varying sizes. The original entrance set within decorative brick surround with short, fluted brick pilasters and key-stone, now partially bricked up to create a window. Subsidiary entrance to southeast corner, also partially bricked up, has heavy semicircular hood on large, scrolled brackets. Small dining room to the northwest of main block.

8. Age	1840-1913				
Exact date (if known):	1894				
9. Authenticity	0 0	A single significant phase with some alterations and/or extensions			
10. Architectural and Artistic					
		pose built public house which has retained many of its original architectural			
		I detailing which contributes to its architectural and artistic interest, including			
the brick detailing on the en	trance porch	and the semi-circular canopy.			
11. Historic Interest (Includi	ng Social and	Communal Interest)			
The Mawney Arms was bui	It as part of th	e planned housing development which followed the sale of the Manor of			
Mawneys at auction in 1883	3. By 1899 the	e housing development covered the area north-west of Romford. The layout of			
Mawney Road was set out as part of the new development, with Mawney Road School and new swimming baths, now					
both demolished, and Trinity Methodist Church serving as a focal point. The pub is representative of a period in the					
growth of Romford into a po	pular suburb				
12. Group Value					
The pub and Trinity Method	list Church sh	are some group value as part of the planned development of Mawney Road.			
13. Landmark Status / Tow	nscape Value				
The Mawney Arms is of lan	dmark value.	Its corner location, its form and the many attractive architectural details make			
it a prominent building withi					
14. Archaeological Interest					
	provides evi	dence of early twentieth century construction techniques and craftsmanship.			
15. Overall Condition	Good				
Notes:					
16. Recommended for inclu	Ision	Yes			
17. Date of assessment	17. Date of assessment 19/01/2024				

# SE20: Lloyds Bank

#### **Section A: General Information**

1. Name	Lloyds Bank	
2. UID	SE20	
3. Address	North Street, Romford	
4. Postcode	RM1 3AA	SWITTE
5. Grid Ref	TQ51170 88891	
6a.	Yes	
Conservation		
Area		
6b. If yes, which CA	Romford	
		<image/>
	ncluding Asset Type)	
		corner building of red brick construction with Bath stone plinth and

This is a late 1920s-early 1930s three-storey corner building of red brick construction with Bath stone plinth and colonnade at ground floor, and stone cornices at ground and top floor. Main entrance in apex of building, within arched stone surround with fan light. Tall timber sash window above main entrance and Juliette balcony with metal railing. Façades along North Street and Market Place have tall timber frame shopfront recessed within shallow colonnade with Juliette balcony above the central bay. Timber frame sash windows at second floor. Hipped tile roof with projecting stone cornice.

The extension along North Street is also of interest. It is a two storey flat roof construction. Red brick ground floor with stone plinth with tall upper floor consisting in five large glazed bays separated by stone columns. The entrance bay is cladded in stone.

8. Age	1914-1947		
Exact date (if known):			
9. Authenticity	A single significant phase with some alterations and/or extensions		
10. Architectural and Artistic	c Interest		
development of Romford du	ity materials and design indicative of the Neo-Georgian style. It is demonstrative of the uring the 1920s-30s as a commercial centre. It is a high quality historic building, forming one oads at the bottom of Market Place, and complements the classical design of the other two		
11. Historic Interest (Includi	ng Social and Communal Interest)		
	a bank since 1882, when it was established by Hill & Sons. In 1911 the Bank was taken e current building in the early 1930s.		
12. Group Value			
•	g group value with the Coop Bank building, the Golden Lion pub and Prudential Building, ween South Street, North Street, High Street and Market Place.		
13. Landmark Status / Town	nscape Value		
	he principal group of buildings for which the Romford Conservation Area was designated to ew from South Street to North Street through the crossroads, and makes a positive ene in the town centre.		
14. Archaeological Interest			
15. Overall Condition	Good		
Notes:			
16. Recommended for inclu	ision Yes		
17. Date of assessment	19/01/2024		

# SE21: The Co-op Bank

#### **Section A: General Information**

1. Name	The Co-op Bank	
2. UID	SE21	
3. Address	South Street, Romford	1
4. Postcode	RM1 4XP	
5. Grid Ref	TQ51194 88868	
6a. Conservation	Yes	
Area		
6b. If yes, which CA	Romford	
		The co-operative         bank
7. Description (Incl	luding Asset Type)	

Three-storey corner building of red brick construction with Portland stone ashlar at ground floor and stone string course and cornice. Main entrance in apex of building, within recessed porch with stone surround. Tall crittal casement window above main entrance and Juliette balcony with metal railing and anthemion leaf detail around date plaque. Façades along South Street and Market Place are symmetrical, with shopfront recessed within shallow colonnade consisting in three large arched opening flanked by narrow bays. Three Crittal casement windows at first floor with central Juliette balcony. Crittal casement windows at second floor level. Flat roof behind brick parapet with stone coping.

8. Age	1914-1947
Exact date (if known):	1932
9. Authenticity	A single significant phase with some alterations and/or extensions
10. Architectural and Artistic	c Interest

The building uses high quality materials and design indicative of the Neo-Georgian style. It is demonstrative of the development of Romford during the 1920s-30s as a commercial centre. It is a high quality historic building, forming one corner of the historic crossroads at the bottom of Market Place, and complements the classical design of the other two locally listed buildings.

11. Historic Interest (Including Social and Communal Interest)

12. Group Value

The building shares a strong group value with the Lloyds Bank building, the Golden Lion pub and Prudential Building, forming the crossroads between South Street, North Street, High Street and Market Place.

13. Landmark Status / Townscape Value

The Co-op bank is part of the principal group of buildings for which the Romford Conservation Area was designated to protect. It is part of a key view from South Street to North Street through the crossroads, and makes a positive contribution to the street scene in the town centre.

14. Archaeological Interest

Limited archaeological interest in its original fabric providing evidence of 1930s construction techniques.			
15. Overall Condition	. Overall Condition Good		
Notes:			
16. Recommended for inclusion		Yes	
17 Date of assessment		19/01/2024	

# SE22: 9 Market Place (HSBC)

#### **Section A: General Information**

( ) ) ( ) ( ) ( ) ( ) ( ) ( ) ( ) ( ) (	
1. Name	9 Market Place, Romford
2. UID	SE22
3. Address	9 Market Place, Romford
4. Postcode	RM1 3AF
5. Grid Ref	TQ 51193 88915
6a. Conservation	Yes
Area	
6b. If yes, which CA	Romford Conservation Area
7. Description (Includi	ng Asset Type)
HSBC bank, three-sto	reys plus attic, red brick and bath stone construction, ground floor shopfront has retained a

HSBC bank, three-storeys plus attic, red brick and bath stone construction, ground floor shopfront has retained a historic dentilled cornice and console brackets. Three bay composition, asymmetric at roof level as the third bay to the east has a flat roof behind parapet and is a later addition. Canted bays at first floor and pairs of square headed windows on second floor, two gable windows between colonnettes. 'LMF' badge (L.F. Makins) at second floor under gable.

8. Age	1840-1913	3	
Exact date (if known):	1905		
9. Authenticity	A single significant phase with significant alterations and/or extensions		
10. Architectural and Ar	tistic Interes	st	
		est in its Free Renaissance style, high quality built, materials and workmanship.	
		nework and canted bays are of interest. However, this has been diluted by the	
		oof and the removal of the original brick chimneys. Despite later alterations, the	
building remains of arch			
		al and Communal Interest)	
		est being built by architect W.E. Westgate for local grocer Leonard F. Makins.	
HSBC bank took over the	he site in 19	20.	
12. Group Value			
The building has some	group value	with the adjoining buildings on the northeast side of the crossroads.	
13. Landmark Status / 7	Townscape	Value	
The building has a stror	ng presence	on Market Place owing to its expansive façade and red brick and stone	
composition. It makes a	a positive co	ntribution to the local character and appearance.	
14. Archaeological Inter	rest		
The building has some	archaeologi	cal interest vested in its original fabric	
15. Overall Condition	Good	*	
Notes:			
16. Recommended for i	inclusion	Yes	
17. Date of assessment	t	28/03/2024	

# SE23: 28 Market Place (Savers)

#### **Section A: General Information**

1. Name	28 Market Place (Savers), Romford	
2. UID	SE23	
3. Address	28 Market PI, Romford	
4. Postcode	RM1 3ER	
5. Grid Ref	TQ 51243 88898	
6a. Conservation Area	Yes	
6b. If yes, which CA	Romford Conservation Area	
7. Description (Includi	ng Asset Type)	
floor of brick construct	ion, cross gable roof with a pronounce	r work and oriel bay on first floor. Two-storeys, ground d gable, exposed timber framing. Timber hanging sign ick construction. Original party wall pilaster with decoration

8. Age	1840-1913	}		
Exact date (if known):				
9. Authenticity	A single si	A single significant phase with some alterations and/or extensions		
10. Architectural and Ar	tistic Interes	st		
wall to the east with orig	ginal pilaster	cluding the oriel window and the gable, is of architectural interest. The surviving party r decoration is also of architectural interest. The legibility of the original building has and alteration, and the modern shopfront detracts from its interest.		
11. Historic Interest (Inc	luding Socia	al and Communal Interest)		
As the only surviving bu	uilding from	the nineteenth century Market Place, it is of considerable local historic interest.		
12. Group Value				
N/A				
13. Landmark Status / T	Townscape	Value		
The black and white explocality.	posed timbe	erwork and prominent gable is of townscape value as an unusual building in the		
14. Archaeological Inter	rest			
The building has some a materials used during the		cal significance as a source of primary evidence for local building techniques and th century.		
15. Overall Condition	Good			
Notes:				
16. Recommended for i	nclusion	Yes		
17. Date of assessment	17. Date of assessment 28/03/2024			

# SE24: 64 South Street

#### **Section A: General Information**

1. Name	64 South Street, Ron	nford
2. UID	SE24	
3. Address	64 South Street,	
	Romford	
4. Postcode	RM1 1RB	
5. Grid Ref	TQ 51259 88722	
6a. Conservation	No	
Area		
6b. If yes, which CA		
		Wardys Contraction
		the second s
7 Departmention (Inclusion		Balance (a)
7. Description (Includin	ig Asset Type)	

8. Age	1840-1913
Exact date (if known):	1912
9. Authenticity	A single significant phase with significant alterations and/or extensions
10. Architectural and Ar	tistic Interest
The façade is particular	fice designed in a Neo-Georgian style by architect Albert Robert Myers of the Office of Works. Iy of interest consisting of stone dressings to the windows and doors, and two prominent
	s displaying King George V's monogram just below the parapet level. The significance of the editor of the significance of the from the architectural and aesthetic interest of the front elevation.
11. Historic Interest (Inc	cluding Social and Communal Interest)

Originally Romford Post Office, opened 1912. This is quite significant in the context of the growth of the Royal Mail and the construction of many Post Offices at this time. Significant historical association of local note. Featured in post cards of the area. Association with architect Albert Robert Myers who also designed Weybridge Post Office; Rochester Post Office; Post Office at Friar Street, Reading; Faraday Building, Telephone Exchange in Blackfriars; and Ingatestone Post Office.

12. Group Value

Group value outside of the Borough with other Post Offices of the period as part of a national building typology.

13. Landmark Status / Townscape Value

The building has an attractive facade and notable presence in the streetscape.

14. Archaeological Interest

i ii / ii officiologioai iiitoi	001		
Due to the substantial redevelopment of the building, its archaeological interest is limited to the remaining original fabric			
of the building.	of the building.		
15. Overall Condition	Good		
Notes:	Has already been identified as a non-designated heritage asset during the consideration of a		
	planning application and within an appeal decision.		
16. Recommended for inclusion		Yes	
17. Date of assessment		28/03/2024	

# SE25: 97 South Street

#### **Section A: General Information**

1. Name	97 South Street	
2. UID	SE25	
3. Address	South Street, Romford	
4. Postcode	RM1 1NX	
5. Grid Ref	TQ51359 88617	
6a. Conservation Area 6b. If yes, which CA	No	ETFRED he bonus king
7. Description (Inc	cluding Asset Type)	
		ed brick quoins and flat arch, red brick window lintels. Projecting central
-		and simple stone pediment above. Three surviving sash and case

bay featuring window with prominent surround and simple stone pediment above. Three surviving sash and case windows at first floor. Hipped tile roof behind low brick parapet, with stone capping and pediment. End chimney stack. Unsympathetic modern shop frontage on ground floor below large, rendered panel.

8. Age	1914-1947	
Exact date (if known):		
9. Authenticity	A single sigr	ificant phase with some alterations and/or extensions
10. Architectural and Artistic	c Interest	
		in indicative of the Neo-Georgian style, similarly to the Gas Company
		t has been extensively altered and the parapet partially demolished, however
0		e development of South Street during the 1920s-30s and makes an important
contribution to local charact		
11. Historic Interest (Includi	ng Social and	Communal Interest)
12. Group Value		
13. Landmark Status / Town	nscape Value	
The building have townscape value due to its substantial presence in the street scene along South Street and		
relationship with its immediate neighbours, 99-103 and 105-111 South Street.		
14. Archaeological Interest		
15. Overall Condition	Good	
Notes:		
16. Recommended for inclu	ision	Yes
17. Date of assessment 19/01/2024		19/01/2024

# SE26: 99 - 101 South Street

#### **Section A: General Information**



#### 7. Description (Including Asset Type)

99-101 South Street – The Moon and Stars public house. Three-storey, seven-bay brick building with stone detailing. Projecting central bay featuring simple stone pediment on top and blind arch at parapet level, with stone keystone and filled with brick laid in herringbone bond.

Large metal casement windows with glazing bars at first and second floor, central bay flanked by painted brick columns meaning adjacent windows are narrower. Wrought iron Juliet balcony to the central second floor window.

Rendered apron panels between first and second floor windows. Hipped tile roof hidden behind brick parapet with stone coping. Two central brick chimney stacks above the three central bays. Modern commercial frontage on ground floor featuring marbled pillars and recessed central door.

8. Age	1914-1947
Exact date (if known):	
9. Authenticity	A single significant phase with some alterations and/or extensions
10. Architectural and Artistic	c Interest
which, for example, include and the Quadrant Arcade. T	od example of early twentieth century construction on South Street during the 1920s-30s, d the neighbouring buildings at no.103-111, the Times Furniture Store, the Odeon Cinema The building has been altered at ground floor to accommodate modern shop frontages, I detailing to the upper floor survives giving the buildings good aesthetic value.
11. Historic Interest (Includi	ng Social and Communal Interest)
8	r showroom of James Walker which was a major high street jeweller. Historic pictures show from the main elevation. This is indicative of the commercial development of South Street in
12. Group Value	
99-101 forms a group with s featuring a pub/restaurant a	97, 99-103 and 105-111 South Street, both of which are of a similar design and scale, It ground floor level.

# 13. Landmark Status / Townscape Value The buildings have townscape value. In particular, 99-101 has a strong townscape value due to its substantial presence in the street scene along South Street and relationship with its immediate neighbours, 99-103 and 105-111 South Street. 14. Archaeological Interest 15. Overall Condition Good Notes: 16. Recommended for inclusion Yes 17. Date of assessment 19/01/2024

# SE27: 103-111 (odd) South Street

#### **Section A: General Information**

1. Name	103-111 (odd) South Street	
2. UID	SE27	Strain Strain
3. Address	South Street, Romford	
4. Postcode	RM1 1NX	
5. Grid Ref	TQ51373 88593	
6a. Conservation	No	
Area		
6b. If yes, which CA		
		Lofdon Picture Archive
		Barton's FURNISHING JAYS SPECIALISTS Willerbys
		A CAR THE CARD AND AND AND AND AND AND AND AND AND AN
		103-111 South Street Romford, Havering: front elevations, London
		Metropolitan Archive, 1955
7. Description (Inclu	uding Asset Type)	

Three storey, eight bay building. The flanking bays are painted brick and have narrower windows at upper floors, the central six bays feature off-white painted tiles. Decorated apron panels between first and second floor windows, originally in a darker coloured tile cladding. Flat roof with a stone clad parapet with a zig-zag detail. Upper two storeys project over the modern ground floor shopfront, supported by seven Tuscan pillars, which are a later addition. Commercial space at ground floor, with mixed uses for the upper floors. Modern powder coated metal windows to upper floors featuring top and side opening casements.

8. Age	1914-1947	
Exact date (if known):		
9. Authenticity	A single significant phase with some alterations and/or extensions	
10. Architectural and Artistic Interest		

which, for example, include Cinema and the Quadrant A	nple of the wave of Art Deco-style construction on South Street during the 1920s-30s, d the neighbouring buildings at 95 South Street, the Times Furniture Store, the Odeon Arcade. The building has been altered extensively on the ground floor to accommodate a ver much architectural detailing, indicative of the era, remains on the upper floors giving the lue.		
11. Historic Interest (Includi	ng Social and Communal Interest)		
The building is indicative of	Romford's development in the early twentieth century, and holds communal interest as a		
building which would have b	hich would have been used by the public.		
12. Group Value	12. Group Value		
Forms a group with 99-103	and 105-111 South Street, both of which are of a similar design and scale, featuring a		
pub/restaurant at ground flo	por level.		
0 0	oup value with the other examples of Art Deco buildings along South Street, including the		
	Ddeon Cinema and the Quadrant Arcade.		
13. Landmark Status / Tow	3. Landmark Status / Townscape Value		
The building has no distinct	landmark value but contributes positively to the overall streetscene, particularly due to its		
relationship with, and similarity to, its adjoining neighbours, 99-103 and 113-117 South Street.			
14. Archaeological Interest			
15. Overall Condition	Good		
A L A			

Notes:	
16. Recommended for inclusion	Yes
17. Date of assessment	19/01/2024

# SE28: 113-117 South Street

#### **Section A: General Information**

1. Name	113-117 South Street	
2. UID	SE28	
3. Address	South Street, Romford	
4. Postcode	RM1 1NX	
5. Grid Ref	TQ51388 88577	
6a. Conservation	No	
Area		
6b. If yes, which		
CA		
		113-117
		THE WORLD'S INN REING
		21.000
7. Description (Inclu		white compart pilostors between windows. The side bays are

Three-storey, six bay brick building. Vertical, projecting white-cement pilasters between windows. The side bays are lower in height. The original four-pane Crittal-style windows at first and second floor have all been replaced with modern uPVC with trickle vents. Brick panels between second and third floor are laid in a vertical stretcher bond. Modern pub frontage at ground floor. Flat roof with brick parapet and stone capping.

The ground floor would originally have been used for commercial purposes; however the upper floors may have been used either for the same or as residential space.

8. Age	Post 1947
Exact date (if known):	
9. Authenticity	A single significant phase with some alterations and/or extensions
10. Architectural and Artistic	c Interest
use of a variety of materials	this is a late 1950s – early 1960s modern building is in its symmetrical façade and in the and textures. The verticalism of the main façade references the adjoining 1930s Art Deco Street Romford and the Times Furnishing Store on the opposite side of South Street. It street scene.
11. Historic Interest (Includi	ng Social and Communal Interest)
The building stands on the	site of the old County Court which was demolished in 1936.
12. Group Value	
Forms a group with 99-103 pub/restaurant at ground flo	and 105-111 South Street, both of which are of a similar design and scale, featuring a or level.
13. Landmark Status / Tow	nscape Value
N/A	

14. Archaeological Interest		
N/A		
15. Overall Condition	Good	
Notes:		
16. Recommended for inclusion		Yes
17. Date of assessment		19/01/2024

# SE29: 131 South Street

#### **Section A: General Information**

2. UID       SE29         3. Address       South Street, Romford         4. Postcode       RM1 1NX         5. Grid Ref       TCS1405 88540         6a. Conservation       No         Area       No         Bb. If yes, which CA       CA	1. Name	131 South Street
3. Address       South Street, Romford         4. Postcode       RM1 1NX         5. Grid Ref       TQ51405 88540         6a. Conservation       No         Area       Area		
4. Postcode       RM1 1NX         5. Grid Ref       TQ51405 88540         6a. Conservation       No         Area       Area         6b. If yes, which       Formula (Construction of the second of the s		
5. Grid Ref     TQ51405 88540       6a. Conservation     No       Area     Operation       6b. If yes, which     Conservation	4. Postcode	RM1 1NX
Area 6b. If yes, which	5. Grid Ref	TQ51405 88540
6b. If yes, which	6a. Conservation	No
6b. If yes, which CA		
	6b. If yes, which	
Romford Gas Company showroom, Romford, London, 1937, Architectural Press Archive / RIBA Collections, RIBA71604         7. Description (Including Asset Type)	7 Description (Incl	Architectural Press Archive / RIBA Collections, RIBA71604

131 South Street was built as a gas company showroom but has been later converted for use as a series of social venues and night clubs. It is currently a hotel.


Two-storey corner building with generous roof space. Brick construction with brick quoin detailing and stone dressing, white rendered detailing around main entrance and shopfront opening at ground floor. All windows appear to be modern powder coated metal replacements. Main entrance in apex of building, with arched pediment and dentillation and mock sash window with stone surround and Juliette balcony with metal railing above. Façade along South Street is three bay, with shopfront at ground floor and three mock sash windows at first floor, the central one with Juliette balcony. Façade along Eastern Road is thirteen bays long. The first three bays from the apex mirror the façade on South Street. Secondary entrances in the sixth and thirteenth bay with arched stone pediment. Top-hung windows with glazing bars, three with balconettes. Cementitious slate hipped roof (originally tile) with wide dented cornice. Roof ridge line has been raised.

8. Age	1914-1947		
Exact date (if known):	1937		
9. Authenticity	A single significant phase with some alterations and/or extensions		
10. Architectural and Artistic	c Interest		
The building is constructed	to a design in	dicative of the Neo-Georgian style. It is demonstrative of the development of	
		nakes a striking counterpart to the contemporary Art Deco-style buildings as	
		nema on the opposite side. Recent alterations have replaced all windows on	
the building, extended to the	e rear and rai	sed the roof.	
11. Historic Interest (Includi	0		
	5	shed in 1825 by Mr G.M. Bell and occupied the site of the Odeon Cinema. In	
		rsery Walk and the site on South Street became the Gas Company Showroom	
	pened in 193	8 on the opposite side of the road.	
12. Group Value			
		t is similar in design to other locally listed 1930s buildings along South Street,	
		ntial Building and Lloyds Bank.	
13. Landmark Status / Townscape Value			
The building is of townscape merit with its substantial presence in the street scene as you exit the station onto South			
Street			
14. Archaeological Interest			
15. Overall Condition	Good		
Notes:			
16. Recommended for inclu	ision	Yes	
17. Date of assessment 19/01/2024			

# SE30: Quadrant Arcade

#### **Section A: General Information**

1. Name	Quadrant Arcade	
2. UID	SE30	
3. Address	South Street, Romford	
4. Postcode	RM1 1NJ	
5. Grid Ref	TQ51773 88787	
6a.	Yes	
Conservation		
Area		
6b. If yes,	Romford	
which CA		
		TOTATIAN CONTRACTOR
		BABY GIFTS
		Frontage to South Street
		GREGGS
		Market Square Frontage
		Market Oquare Fromage
		Internal roof lantern



Regular fenestration at first and second floors, separated by brick pilasters with stone capitals and brick aprons. Windows are replacement metal casements, arranged in pairs with a central rendered panel and top opening casements. Central windows in projecting bay are larger, separated by a rendered apron; first floor central window features a curved projecting balcony above main entrance to the building. Modern shop fronts and fascias at ground floor level.

Market Square frontage: three-storey, ten bay brick construction with stone details. Flat roof with fall arrest system installed. Strong horizontal emphasis in the use of string courses. The main entrance is off centre, positioned within the third bay. Prominent prismatic vertical brick element with the sign 'The Quadrant' and modern canopy above the main entrance. The historic James Walker clock above the entrance to the gallery still remains. Modern shopfronts at ground floor. Crittal style windows with glazing bars at first and second floor; string course detailing follows the position of the glazing bars.

8. Age	1914-1947	
Exact date (if known):	1935	
9. Authenticity	A single significant phase with some alterations and/or extensions	
10. Architectural and Artistic Interest		
The building is a fine example of an Art Deco shopping Arcade. Built in brick with prominent stone features, it		
showcases many elements of Art Deco design with Crittall windows and strong linear features. Originally, the Market		
Street frontage was lit at night using green and gold neon lights.		

There is a difference in style between the South Street and Market Square frontages, with the South Street frontage making reference classical architecture, due to its symmetry and the presence of pared back pilaster details, a projecting central bay and stone cornices. Comparatively, the Market Square frontage has a much more Modern appearance, with a strong horizontal emphasis and asymmetrical façade. This difference provides a interesting example of varying fashions and architectural styles in the early twentieth century.

11. Historic Interest (Including Social and Communal Interest)

The Quadrant Arcade was designed and built by William Goodchild, who was a member of a well-known Romford family, between 1934 and 1935, when the town was a significant shopping hub in the South East of England. The building occupies the site of the former Court House of the Liberty of Havering, which had been a landmark for at least a century. The demolition of the historic building was controversial but the scheme for the arcade gained support because of its potential to create jobs in a time of severe unemployment.

During the Second World War Goodchild offered space within the arcade to accommodate the Romford wing of the Air Training Corps.

12. Group Value

The building shares group value with the other examples of Art Deco buildings along South Street, including the Time Furnishing Store and the Odeon Cinema.

13. Landmark Status / Townscape Value

The building is of townscape merit with its substantial presence in the street scene and within the Conservation Area.

#### 14. Archaeological Interest

15. Overall Condition	Fair	
Notes:		
16. Recommended for inclusion		Yes
17. Date of assessment		19/01/2024

# Upminster

# U1: Barn and farmhouse at Rainham Lodge

#### Section A: General Information

1. Name	Barn and farmhouse at	Rainham Lodge
2. UID	U1	
3. Address	Rainham Lodge Farm Berwick Pond Road UPMINSTER	
4. Postcode	RM14 2XS	The solution of
5. Grid Ref	TQ 54665 84756	A A A A A A A A A A A A A A A A A A A
6a. Conservation Area 6b. If yes, which CA	No	Tithe Map 1838
		Farm Rainham Lodge Cont Station Cont. Chapman & Andre Map 1777
7. Description (Including	Asset Type)	
	<i>J</i> 1 <i>J</i>	

Historic Farmstead group of buildings. Rainham Lodge itself was a fairly high status residence, built in the 18th century and demolished in 1961. A modern dwelling now stands on the site of the former lodge.

To the north are a group of buildings including a weatherboarded barn with midstrey. In addition is a three-bay, two storey cottage, fronting the road, with a shallow hipped roof. These may be eighteenth century in date and represented on the historic mapping above.

8. Age	Pre-1840	
Exact date (if known):	Possibly C18	
9. Authenticity	A single significant phase with significant alterations and/or extensions	
10. Architectural and Artistic Interest		

There is potential for the barn to be timber-framed, with later additions and modifications. An internal inspection would be highly beneficial. Some of these are brick-built and may be nineteenth to early-twentieth century, or later.

Unsurprisingly, the cottage appears to have had its windows replaced, probably multiple times. They are currently uPVC.

11. Historic Interest (Including Social and Communal Interest)

There is potential for historic buildings to have survived, representing a farmstead dating back at least to he eighteenth century. If so, the group would have evidential value, providing evidence for the long-standing agricultural tradition of the area and changes in agricultural practices over time.

12. Group Value

Likely to have group value as the Rainham Lodge Farmstead

13. Landmark Status / Townscape Value

Some landmark status - Within the immediate vicinity, the group of buildings has a definite presence, although set back from the road.

14. Archaeological Interest

The group potentially has archaeological interest, providing good physical evidence for human activities of the past

15. Overall Condition	Unknown	
Notes:	The link below provides a historic account of the demolished lodge building and the farm.	
		facebook.com/HavLib/posts/rainham-lodge-berwick-pond-road-rainham-1st- 960rainham-lodge-was-built/3744957512218938/?locale=en_GB
	A site visit (with owners consent) for further assessment and to view the barn's interior is also recommended, along with photographs. An inspection of the interior of the cottage would not be necessary.	
16. Recommended for inclu	sion	Yes
17. Date of assessment		21/03/2024

# U2: 7 and 8 Church Lane

#### **Section A: General Information**

1. Name	7 and 8 Church Lane	
2. UID	U2	
3. Address	Church Lane, North Ockendon, Upminster	
4. Postcode	RM14 3QA	
5. Grid Ref	TQ 58829 85041	
6a. Conservation Area	Yes	
6b. If yes, which	North Ockendon Conservation	
CA	Area	
7. Description (Includ	ing Asset Type)	

Twin cottages, arranged in three parallel ranges with a hall in the middle. Two-storey yellow stock brick construction, three gables to the front, central range projecting to the front and rear. Tiled roof, three brick chimney stacks. Left range has a timber oriel at ground floor and a segmental arched window at first floor; central range has large double-height windows with a two-point arched tympanum with red brick detailing, the arch has a blue and yellow brick outer band; replacement windows in the right hand range. Modern porches on either side of the central range.

8. Age	1840-1913	}	
Exact date (if known):			
9. Authenticity	A single si	gnificant phase with some alterations and/or extensions	
10. Architectural and Ar	rtistic Intere	st	
	-	Il-proportioned form and high build quality. The overall composition of the cottages erest. The red brick detailed arched window in the central gable, prominent gables to	
the front and tall brick c	himneystac	ks contribute to its architectural interest.	
11. Historic Interest (Inc	cluding Soci	al and Communal Interest)	
was a gift by of the Ben	yon family,	n associated with the former St Mary's School building on Church Lane. The building who also restored the Church of St Mary Magdalene in Church Lane, and were ham church and other buildings in the area.	
12. Group Value			
The building shares gro	oup value wi	th the former school building at Church Lane.	
13. Landmark Status / 7	Townscape	Value	
With the wide three-gat	oled frontag	e and tall roofscape, the building makes a positive contribution to Church Lane.	
14. Archaeological Inter	rest		
There is some archaeological interest in the remaining nineteenth century fabric.			
15. Overall Condition Good			
Notes:			
16. Recommended for i	inclusion	Yes	
17. Date of assessment	17. Date of assessment 26/01/2024		

# U3: St Mary's Church of England School (Bell House and Benyon House)

#### **Section A: General Information**

1. Name	St Mary's Church of England School	ol (Bell House and Benyon House)
2. UID	U3	
3. Address	Church Lane, North Ockendon, Upminster	
4. Postcode	RM14 3QA	
5. Grid Ref	TQ 58826 85080	
6a. Conservation	Yes	
Area		
6b. If yes, which CA	North Ockendon Conservation Area	

A nineteenth century red brick building comprising two two-storey principal ranges and two single-storey entrance blocks, all parallel with gables fronting onto Church Road. Originally a school with two full height halls and Boys and Girls entrances either side. Large double-height stone transom and mullion windows under main gables. The entrance porticos have stone surrounds. A linear range added to the rear. Now converted into two houses, floor inserted disrupting the large windows.

8. Age	1840-1913	3		
Exact date (if known):	1842			
9. Authenticity	A single s	A single significant phase with some alterations and/or extensions		
10. Architectural and A	rtistic Intere	st		
overall form, proportion arranged principal eleva interest. The tall brick g	The building represents an attractive Victorian purpose-built school of high quality built, material and detailing. The overall form, proportion and brick stone dressing throughout contribute to its architectural interest. The symmetrically arranged principal elevation with two tall brick gables and stone transom and mullion windows is of architectural interest. The tall brick gables with stone copings and kneelers, decorative ridge and cupolas are also of aesthetic value.			
11. Historic Interest (Inc	cluding Soci	al and Communal Interest)		
The school originated in 1842 as a day-school and teacher's house. It was constructed by Richard Benyon de Beauvoir who was the Lord of the Manor. Benyon and his successors remained the owners of the school. By 1846–7 the school had 55 pupils. It was enlarged in 1869 and 1881, and in 1902 was rebuilt by James Benyon for 80 children. In 1936 the school was reorganized for mixed juniors and infants. The school declined during the Second World War and was bomb damaged in 1944.				
12. Group Value				
The building shares gro	The building shares group value with 7 & 8 Church Lane which was the former reading hall for the school.			
13. Landmark Status /	Townscape	Value		
The building dominates elevation with prominer		cene at Church Lane due to its height, roofscape and symmetrically arranged front		
14. Archaeological Interest				
Surviving original fabric contributes to its intrinsic archaeological interest.				
15. Overall Condition Good				
Notes:				
16. Recommended for	inclusion	Yes		
17. Date of assessmen	17. Date of assessment 26/01/2024			

# U4: Southside and Brookside

#### **Section A: General Information**



Two-storey, timber-framed pair of cottages with rendered exterior. Pitched plain tile roof, substantial central brick chimney stack at the ridge, rear single-storey catslide addition. Symmetrical principal facade with two bays, casement windows and brick porch. 'S' wall tie pattress plate in the side elevation.

8. Age	Pre-1840	
Exact date (if known):		
9. Authenticity	A single si	gnificant phase with some alterations and/or extensions
10. Architectural and Ar	tistic Interes	st
An attractive pair of rura	al farmers c	ottages with well-proportioned form and vernacular details of architectural interest.
11. Historic Interest (Inc	luding Soci	al and Communal Interest)
Likely early nineteenth of	century in d	ate, and probably belonged to Clay Tye Farm. The cottages illustrate the rural
agrarian history of Upm	inster.	
12. Group Value		
N/A		
13. Landmark Status / 1	Fownscape	Value
N/A		
14. Archaeological Inter	rest	
Some archaeological in	terest in the	surviving historic fabric, illustrating early nineteenth century construction
techniques.		
15. Overall Condition	Good	
Notes:		
16. Recommended for i	inclusion	Yes
17. Date of assessment	t	26/01/2024

# **U5: White Post Farm**

#### **Section A: General Information**

1. Name	White Post Farm			
2. UID	U5			
3. Address	White Post Farm, Clay Tye Road,			
	North Ockendon, Upminster			
4. Postcode	RM14 3PP			
5. Grid Ref	TQ 59196 85331			
6a. Conservation	Yes			
Area				
6b. If yes, which CA	North Ockendon Conservation			
	Area			
7. Description (Including Asset Type)				
Two-storey house of r	Two-storey house of red brick construction, four cross-gable ranges, flat crown roof to centre. Brick chimney stacks.			

Two-storey house of red brick construction, four cross-gable ranges, flat crown roof to centre. Brick chimney stacks. Elaborate blue brick string courses and alternate blue and red brick headers above gauged brick segmental arched windows, Modern entrance porches. Associated stable block, single-storey, weatherboarded with slate roof and a chimney stack.

8. Age	840-1913			
Exact date (if known):				
9. Authenticity	A single significant phase with some alterations and/or extensions	significant phase with some alterations and/or extensions		
10. Architectural and Ar	stic Interest			
exterior indicates early	farmhouse of vernacular form and design with good quality brick detailing ample of cavity wall. Brick chimney stacks are of interest. The weatherbo working farm and is another example of a vernacular agricultural building	arded stable block		
11. Historic Interest (Inc	ding Social and Communal Interest)			
	on the site of <i>Leafes</i> farm as illustrated in the 1777 Map of Essex by Cha ory of farming and agricultural activities.	apman and Andre.		
12. Group Value	12. Group Value			
The farmhouse and the	The farmhouse and the stable block share strong group value.			
13. Landmark Status / 1	13. Landmark Status / Townscape Value			
The farmhouse has landmark quality deriving from its location at a prominent junction with no other building of comparative scale nearby. The tall chimney stacks and prominent gables also contribute to its landmark quality.				
14. Archaeological Interest				
The 1777 Chapman and Andre Map of Essex shows a group of building named as <i>Leafes</i> existed in the location of the existing building and the site may have potential to reveal information about pre-existing buildings.				
15. Overall Condition Good				
Notes:				
16. Recommended for i	clusion Yes			
17. Date of assessment	26/01/2024			

# U6: Byron Parade

#### **Section A: General Information**



Brick and stone-clad shopping parade with residential flats on first and second floors. Constructed in 1936. Flat roof and chimneystacks hidden behind brick parapet. Symmetrical façade with projecting end and central bays. Central bay contains stairwell with vertical windows under rounded cornice. Setback sections are stone-clad with a band of plasterwork on parapet. Cantilevered balconies on second floor with brick railings. Four shopfronts on each side of the entrances. Rolled steel canopy frame across the front above the shopfronts. Some original steel windows survive but the majority of the windows are replacement uPVC.

#### Section B – Assessment

8. Age	1914-1947		
Exact date (if known):	1936		
9. Authenticity	A single significant phase with some alterations and/or extensions		
10. Architectural and Artistic	c Interest		
good example of an Art Dec windows with a horizontal e	Architectural interest as an example of 1930s classic Art Deco architecture with a streamline moderne influence. It is a good example of an Art Deco shopping parade with contrasting materials, rounded corners and cornice and steel windows with a horizontal emphasis. Byron Parade has been used as an attractive example in Historic England's article ' <i>A Brief Introduction to Shopping Parades</i> ' <sup>10</sup>		
11. Historic Interest (Includi	ng Social and Communal Interest)		
These buildings were constructed on the site of former High House, residence of Major Howard, where poet Lord Byron, the poet, was a regular visitor. The shopping parade was hence named after him ( <i>Place Names of Havering</i> by Julie Johns, 2000 (amended 2021), London Borough of Havering).			
12. Group Value	12. Group Value		
The two buildings are of group value.			
13. Landmark Status / Townscape Value			
The shopping parade has considerable local landmark quality deriving from its distinctive design and expansive façades. It makes an important contribution to the local townscape.			
14. Archaeological Interest			
Some archaeological interest in the building's historic fabric illustrating 1930s construction techniques and use of materials.			

<sup>10</sup> Historic England reference DP176277 in Volume: VF000404 Shopping Parades; within the Series: EHC01/302 Shopping Parades

15. Overall Condition	Good	
Notes:		
16. Recommended for inclu	ision	Yes
17. Date of assessment		28/03/2024

# **U7: Hacton House**

#### **Section A: General Information**

1. Name	Hacton House	
2. UID	U7	
3. Address	Hacton Lane, Upminster	
4. Postcode	RM14 2XZ	
5. Grid Ref	TQ 54985 85552	
6a. Conservation	No	
Area		
6b. If yes, which CA		
7. Description (Includi		
		lian style villa with single storey pavilions on either side. Main
building in a significan	tly dilapidated condition, five ba	ys symmetrically arranged, central three bay projection with

building in a significantly dilapidated condition, five bays symmetrically arranged, central three bay projection with quoins, round arched opening to front door and first floor window above. A flight of steps above the basement area leads to the main entrance. Single-storey pavilions are also symmetrical five bay compositions with pedimented central bay, decorative string course, stone capped parapet, and end quoins. Substantial modern alterations to roof structure of central range with a modern mansard roof with dormers replacing the historic structure.

8. Age	Pre-1840	
Exact date (if known):	1762-65	
9. Authenticity	A single significant phase with some alterations and/or extensions	
10. Architectural and Ar	tistic Interest	
<ul> <li>10. Architectural and Artistic Interest</li> <li>Although heavily altered at roof level, the building still represents a fine example of a Palladian style house, constructed in red bricks with stone dressings. Classical symmetry and well-proportioned form are of considerable architectural interest. The original Venetian window above the porch is in an extremely poor condition and bricked-up. The architectural interest has been significantly diluted by past alterations and its current dilapidated condition, but sufficient historic fabric and architectural form and detailing remain for its architectural interest to be appreciated.</li> <li>11. Historic Interest (Including Social and Communal Interest)</li> </ul>		

The building was originally known as 'Hacton on the Hill'. It was constructed between 1762 and 1765 for William Braund who was a merchant who traded with Portugal and Director of The East India Company. The building was commandeered for military purposes during the Second World War, and afterwards stood empty. In 1954 it was converted into flats with a new attic storey added.



A 1930s photo of the building (horizontally flipped). Part of Tony Benton's Image Collection, accessed at https://upminsterhistory.net/2020/01/14/around-corbets-tey-hacton-hamlet/

nups.//uphinisternistory.nev2020/01/14/around-corbets-tey-nactor-narmev			
12. Group Value	12. Group Value		
N/A			
13. Landmark Status / 1	Townscape	Value	
N/A			
14. Archaeological Inter	14. Archaeological Interest		
The building has archaeological significance deriving from the original eighteenth century fabric as a source of primary			
evidence for building techniques and how materials were used during the mid-Georgian period.			
15. Overall Condition	Very Poor		
Notes:	The central block is in urgent need of repair.		
16. Recommended for inclusion Yes		Yes	
17. Date of assessment 26/01/2024		26/01/2024	

# U8: 1 and 2 United Cottages

#### **Section A: General Information**

1. Name	1 and 2 United Cotta	ges
2. UID	U8	
3. Address	1 and 2 United	
	Cottages,	it .
	Ockendon Road,	
	Corbets Tey	
4. Postcode	RM14 2DW	The second se
5. Grid Ref	TQ 56246 85065	
6a. Conservation	Yes	
Area		
6b. If yes, which CA	Corbets Tey	
	Conservation Area	
7. Description (Including Asset Type)		

A pair of early nineteenth century cottages, hipped roof, stock brick chimney stack with clay pots, early twentieth century roughcast rendered exterior, double-hung timber sashes on the ground floor with casements on first floor. Central front door to the street pavement appears to be blocked, now accessed by side entrance within a modern porch.

8. Age	1840-1913			
	N/A			
9. Authenticity	A single signi	ficant phase and which is largely intact		
10. Architectural and Artis	stic Interest			
The building is of local are	chitectural va	alue as a largely intact and good example of nineteenth century pair of houses.		
11. Historic Interest (Inclu	iding Social a	and Communal Interest)		
The building has historic v historical development of	_	ood example of a pair of nineteenth-century cottages and is illustrative of the		
12. Group Value				
	The pair of cottages are of group value. These form part of a group of earlier buildings in Corbets Tey and they are within the immediate setting of the Grade II listed The Old Cottage and Grade II* listed High House.			
13. Landmark Status / To	13. Landmark Status / Townscape Value			
The building has some landmark value and owing to its prominent position and it contributes to the local townscape and the Corbets Tey Conservation Area.				
14. Archaeological Interest				
Some archaeological interest in its fabric which provides evidence of early nineteenth century building techniques and use of materials. The 1777 Chapman and Andre Map of Essex shows some buildings on the north side of Ockendon				
Road at the junction with Harwood Hall Lane. There may be potential remains of earlier buildings on the site.				
15. Overall Condition Good				
Notes:				
16. Recommended for inc		es		
17. Date of assessment		6/12/2023		

# U9: 1 and 2 Bridge Cottages

#### **Section A: General Information**

1. Name	1 and 2 Bridge Cottages		
2. UID	U9		
3. Address	1 and 2 Bridge Cottages Ockendon Road, North Ockendon		
4. Postcode	RM14 3QP		
5. Grid Ref	TQ 58205 85087		
6a. Conservation Area	No		
6b. If yes, which CA	N/A		
7. Description (Including Asset Type)			
A pair of late nineteenth century cottages constructed of red brick, symmetrical H planform with prominent front gables and two large, decorative brick chimney stacks. Symmetrical façade, with front doors under a lean-to porch.			

Unsympathetic flat roofed single-storey extensions to the rear and canopy to the left side.

8. Age	1840-1913		
Exact date (if known):	N/A		
9. Authenticity	A single significant phase and which is largely intact		
10. Architectural and Ar	tistic Interest		
prominent gables and ta	An attractive pair of late nineteenth century cottages, well-proportioned and symmetrical H planform and façade. The prominent gables and tall decorative chimney stacks add to its architectural and aesthetic value. Timber casement windows and porches add to its interest. Stretcher bond brickwork indicates an early example of cavity wall construction		
11. Historic Interest (Inc	luding Social a	nd Communal Interest)	
N/A			
12. Group Value			
The pair of cottages are of group value with nos. 5 and 6 Bridge Cottages and Estate House, all of which are locally listed and form part of a small hamlet on Ockendon Road.			
13. Landmark Status / Townscape Value			
N/A			
14. Archaeological Inter	14. Archaeological Interest		
The building has some archaeological interest as a source of primary evidence for building techniques and materials			
used during the early nineteenth century.			
15. Overall Condition	5. Overall Condition Good		
Notes:			
16. Recommended for i	nclusion Ye	S	
17. Date of assessment		/12/2023	

# U10: 5 and 6 Bridge Cottages

#### **Section A: General Information**

1. Name	5 and 6 Bridge Cottages	
2. UID	U10	
3. Address	5 and 6 Bridge Cottages, Ockendon Road, North	
	Ockendon Road, North	
4. Postcode	RM14 3QP	
5. Grid Ref	TQ 58234 85091	
6a. Conservation Area	No	
6b. If yes, which CA	N/A	
7. Description (Includin	ng Asset Type)	
A pair of mid pipotoon	th contury cottogos constructo	d of vellow stock brick with tall control chimpov stock, and concrete

A pair of mid-nineteenth century cottages constructed of yellow stock brick with tall central chimney stack, and concrete tile roof. Later extensions to both sides, two-storey at east end and single-storey addition to the west. Unsympathetic alterations to front windows of no.5.

8. Age	1840-1913		
Exact date (if known):	N/A		
9. Authenticity	A single significant phase with some alterations and/or extensions		
10. Architectural and Arti	stic Interest		
	eteenth century cottages of traditional style and materials. Although extended and altered, the nd original form of the cottages are still legible.		
11. Historic Interest (Inclu	uding Social and Communal Interest)		
N/A			
12. Group Value			
The pair of cottages are of group value with nos. 1 and 2 Bridge Cottages and Estate House, all of which are locally listed and form part of a small hamlet on Ockendon Road.			
13. Landmark Status / To	ownscape Value		
N/A			
14. Archaeological Interest			
Despite alterations, the surviving historic fabric permits some understanding of nineteenth century construction			
techniques and use of materials.			
15. Overall Condition Good			
Notes:			
16. Recommended for in	clusion Yes		
17. Date of assessment	06/12/2023		

# U11: Banks House

#### **Section A: General Information**

1. Name	Banks House	
2. UID	U11	Ta-
3. Address	Ockendon Road, North Ockendon, Upminster	
4. Postcode	RM14 3QJ	
5. Grid Ref	TQ 58510 85156	
6a. Conservation Area	No	
6b. If yes, which CA		
7. Description (Includi	ling Asset Type)	
Nineteenth century tin	mber-framed house with brick base. Main north-south range is a storey.	and a half with dormers

Nineteenth century timber-framed house with brick base. Main north-south range is a storey and a half with dormers, single-storey projection to the front below catslide roof, and three parallel two-storey outshots to the east. All plain tiled roofs with one chimney stack protruding through the main ridge. Weatherboarding at ground level and painted timberwork at first floor with render infill and brick in herringbone bond. Former main entrance to the south, fronting the road. Decorative bargeboard to front gable. All timber casement windows.

8. Age	1840-1913	}	
Exact date (if known):			
9. Authenticity	A single significant phase with some alterations and/or extensions		
10. Architectural and Ar	tistic Interes	st	
<b>.</b> .		of vernacular architecture traditional to Essex. The roofscape and external finishes, e to its aesthetic interest.	
11. Historic Interest (Inc	luding Soci	al and Communal Interest)	
No known historic assoc	ciation.		
12. Group Value			
N/A			
13. Landmark Status / T	ownscape	Value	
The building contributes positively to the local streetscape.			
14. Archaeological Interest			
The building has some archaeological interest as a source of primary evidence for building techniques and materials			
used during the nineteenth century.			
15. Overall Condition Good			
Notes:			
16. Recommended for in	nclusion	Yes	
17. Date of assessment	17. Date of assessment 26/01/2024		

# **U12: Estate House**

#### **Section A: General Information**

1. Name	Estate House	
2. UID	U12	
3. Address	Estate House, Ockendon Road, North	1
	Ockendon	
4. Postcode	RM4 3QR	
5. Grid Ref	TQ 58231 85057	
6a. Conservation	No	and the second sec
Area		
6b. If yes, which CA	N/A	
		14
		and the factor of
7. Description (Includin	ng Asset Type)	

Early nineteenth century house constructed in yellow stock bricks, T plan cross gable roof covered in Roman tiles, single brick chimney stack. Segmental arched door and window openings. Large ground floor window in the projecting gabled range. Red brick string course in and modern porch to the front elevation. Loft conversion with unsympathetic large box dormer to the rear and a small rooflight to the front.

8. Age	Pre-1840		
Exact date (if known):	N/A		
9. Authenticity	A single si	gnificant phase with some alterations and/or extensions	
10. Architectural and Art	tistic Interes	st	
Simple but attractive nin interest in its surviving d		ntury rural house built in a traditional style and good quality materials. Architectural eatures.	
		al and Communal Interest)	
N/A			
12. Group Value			
The building has group value with nos. 1 and 2, and nos. 5 and 6 Bridge Cottage. All are locally listed buildings and together form part of a small hamlet on Ockendon Road.			
13. Landmark Status / T	ownscape	Value	
N/A			
14. Archaeological Interest			
The building has some archaeological interest as a source of primary evidence for building techniques and materials			
used during the early nineteenth century.			
15. Overall Condition Good			
Notes:			
16. Recommended for in	nclusion	Yes	
17. Date of assessment		06/12/2023	

# U13: Manor Farm

#### **Section A: General Information**

1. Name	Manor Farm
2. UID	U13
3. Address	Manor Farm,
	Ockendon Road,
	Upminster
4. Postcode	RM14 2TZ
5. Grid Ref	TQ 57967 84928
6a. Conservation	No
Area	
6b. If yes, which CA	
7. Description (Includi	ng Asset Type)

The property was not accessible, therefore the following description is based on information in the previous local list (2014).

A complex building form of two crossed wings orientated north-south and east-west. There are two projecting gables on the south elevation of the EW wing, one on the west elevation of the NS wing, and one on the east elevation of the same. Red brick with plain tile roof and four brick chimney stacks. Sash and case windows with arched lintels. Main entrance through eastern elevation under small tiled porch. Farm buildings are now mostly modern replacements, however there may be historic fabric remaining in the barns along the roadside.

Most of the ancillary buildings at Manor Farm are modern, however there are some brick and pan tile structures along the boundary with the road which may have some historic merit, being associated with the farm during its nineteenth century development.

8. Age	1840-1913	3		
Exact date (if known):	Exact date (if known):			
9. Authenticity	A single significant phase with some alterations and/or extensions			
10. Architectural and A	rtistic Intere	st		
Manor Farm has a typic	cal late-Vict	orian farmhouse, built to a simple design with high quality materials. Although not		
		is substantial with a complex plan and roof profile and is visually attractive, having		
both aesthetic and histo				
		ial and Communal Interest)		
Groves Manor still exis investigation is needed The farm's name gives area, such as Stubbers Overall, Manor Farm sp	There has been a farm on this site since at least the eighteenth century, when it was called Groves. There is also a Groves Manor still existing nearby in South Ockendon, and Groves Farm Cottages in Clay Tye Road. Further investigation is needed to establish clearly if there is an historical relationship between these buildings. The farm's name gives some indication that it might in the past have been associated with a gentrified manor in the area, such as Stubbers nearby, however further research is needed to establish any relationship. Overall, Manor Farm speaks of the history of this area and one dominated by agricultural industry and populated by			
scattered farms and run 12. Group Value	rai iarmiano			
	The farmhouse and associated agricultural buildings share strong group value between them.			
13. Landmark Status / Townscape Value				
N/A				
14. Archaeological Interest				
Surviving original fabric contributes to its intrinsic archaeological interest				
15. Overall Condition	Good			
Notes:	Notes:			
16. Recommended for	inclusion	Yes		
17. Date of assessment 11/12/2023		11/12/2023		

# U14: Exchange House

#### **Section A: General Information**

1. Name	Exchange House, Upminster	
2. UID	U14	
3. Address	Exchange House, 180-182 St	
	Marys Lane Upminster	
4. Postcode	RM14 3BT	
5. Grid Ref	TQ 56218 86549	
6a. Conservation	No	
Area		
6b. If yes, which CA		
7. Description (Includir	ng Asset Type)	
	prmer Telephone Exchange building dating to 1929. Yell	low stock brick construction in Neo-
	circular brick arch entrances to either end, carriage entr	

#### Section B – Assessment

8. Age	1914-1947		
Exact date (if known):	1929		
9. Authenticity	A single significant phase with some alterations and/or extensions		
10. Architectural and A	rtistic Interest		
	elephone Exchange designed in Neo-Georgian style with attractive detailing including the semi- e, the carriage arch with gate, flat headed window lintels with gauged brickwork, decorative		
cornice band and arche	cornice band and arched windows to the attic-storey. Constructed in good quality materials.		
11. Historic Interest (Inc	11. Historic Interest (Including Social and Communal Interest)		
Considerable historic interest as the modern Telephone Exchange for Romford to replace the first Telephone Exchange which was located above a shop on Station Road from 1922.			
12. Group Value			
Some group value with	Some group value with other Telephone Exchange buildings across the Borough as a good example of this typology.		
13. Landmark Status / Townscape Value			


windows under shallow segmental brick arches, stone cornice over first floor, arched windows to second floor.

The building has an attractive wide well-ordered facade and notable presence in the streetscape. It makes a positive contribution to the streetscene and local townscape.

14. Archaeological Interest			
Some archaeological interest in its original fabric.			
15. Overall Condition	Good		
Notes:	Has already been identified as a non-designated heritage asset during the consideration of a		
	planning application and within an appeal decision.		
16. Recommended for inclusion		Yes	
17. Date of assessment		28/03/2024	

# U15: 303 & 309 St Marys Lane

#### Section A: General Information



7. Description (Including Asset Type)

Detached houses located on the north side of St Mary's Lane opposite the junction with Argyle Gardens. These sit forward of the later properties on the street.

No.303 is a two-storey building with black painted weatherboarded exterior and tiled roof. Prominent gable with plain bargeboard, first floor jettied, low side range with a modern rear extension. Stout brick chimneystack over the side range. Large 9-over-9 sash window on first floor and other windows are 6-over-6 sashes. Small, pitched roof porch.

No 309 is a two-storey building with modern weatherboarded exterior. Pitched pantiled roof, two rendered chimneys on rear slope of the original building. A two-storey rear extension added in 2021 with parallel roof.

8. Age	1840-1913		
Exact date (if known):			
9. Authenticity	A single significant phase with significant alterations and/or extensions		
10. Architectural and Ar	10. Architectural and Artistic Interest		
Nos. 303 and 309 represent late nineteenth century buildings of vernacular design and materials. They are of architectural interest in their vernacular form and appearance.			
11. Historic Interest (Including Social and Communal Interest)			

Some historic value as examples of nineteenth century development along St Mary's Lane, earlier than the surrounding buildings.

12. Group Value			
There is some group value with nos. 303 and 309 as nineteenth century buildings.			
13. Landmark Status / Townscape Value			
Some townscape value due to their position forward of the building line and their elevational treatment which sets them			
apart from other building	apart from other buildings in the streetscape.		
14. Archaeological Interest			
There is potential for some archaeological interest from the surviving nineteenth century fabric.			
15. Overall Condition	Good		
Notes:			
16. Recommended for inclusion		Yes with amendment	
17. Date of assessment 11/01/2024			

# **U16: Trinity United Reformed Church**

#### **Section A: General Information**

1. Name	Trinity United Reformed Church	n, Upminster
2. UID	U16	And the second se
3. Address	Trinity United Reformed	
	Church, 29 Station Road,	
	Upminster	
4. Postcode	RM14 2SJ	
5. Grid Ref	TQ 56036 86700	
6a. Conservation Area	No	
6b. If yes, which CA		
7. Description (Including Asset Type)		
	Inited Reformed Church dating from 1911. Kentish Ragstone exterior, large stone gables to the front and sides with	
	rge windows with Perpendicular style tracery, quoins topped with stone pinnacles. Slate roof. Pitched roofs with	

#### Section B – Assessment

bellcote at the centre on the ridge.

8. Age	1840-1913	
Exact date (if known):	1911	
9. Authenticity	A single significant phase and which is largely intact	
10. Architectural and Artistic Interest		
The church is of considerable architectural interest deriving from its overall form and character, built quality. The stone construction and the Perpendicular style tracery windows in the gables are of particular interest.		
Description from Pevsner Architectural Guides: Buildings of England: London (Cherry, B., O'Brien. C and Pevsner, N): 'Sober Perp, stone, with tiny corbelled-out corner pinnacles to the front and side gables. A tower was intended at the SE corner, a w gallery also remained unbuilt. A spacious, unified side windows, and complete with original furnishings. Organ installed 1912. Stained Glass. Grand window commemorating local developer W.P. Griggs died 1920 by Percy Bacon The Nonconformist virtues of Education, Industry, Religion and Benevolence are		

represented by four angels. Monuments. Several tablets in the entrance lobbies: Rev. George Clayton, died 1862, classical with urn. – James Nokes died 1838, a founder of the Independent chapel which preceded this one. At the back, halls of 1914-23 by W.D. Key, given by Griggs, extended 1947 and 1992.

11. Historic Interest (Including Social and Communal Interest)

Designed by T. Stevens of Bournemouth. It replaced the original Upminster Congregational Church which was constructed in 1800 at St Mary's Lane. The stained-glass window of the church was dedicated to Sir Peter Griggs who was the local MP a visionary for building Upminster town. As local church, it is of social and communal value. 12. Group Value

N/A

13. Landmark Status / Townscape Value

The church is a local landmark deriving from its location on a prominent corner plot with attractive exterior, large gables and stone tracery windows.

14. Archaeological Interest		
Some archaeological interest in its original fabric.		
15. Overall Condition	Good	
Notes:		
16. Recommended for inclusion		Yes
17. Date of assessment		28/03/2024

# U17: Barn West of Great Sunnings

#### **Section A: General Information**

1. Name	Barn west of Great Sunnings	
2. UID	U17	
3. Address	Sunnings Lane, Corbets	
	Теу	
4. Postcode	RM14 2DQ	MAN AND
5. Grid Ref	TQ 56537 84865	AN MARKA
6a. Conservation	No	CANAMA TO A CONTRACT OF A CONTRACT
Area		
6b. If yes, which CA	N/A	
	Description (Including Asset Type)	
Timber-framed weatherboarded barn with mid-stray to the east and lean-to to the west at north end. Modern corrugated		
metal roof. The building	g is overgrown and in a dila	apidated condition.

8. Age	Pre-1840		
Exact date (if known):	N/A		
9. Authenticity	A single significant phase with some alterations and/or extensions		
10. Architectural and Ar	istic Interest		
	An early vernacular timber-frame barn with timber weatherboarded exterior. It is of architectural interest as a large historic agricultural building and its surviving historic fabric is of interest.		
11. Historic Interest (Inc	luding Social and Communal Interest)		
The barn is of local histo	pric value due to its association with Great Sunnings, a Grade II listed seventeenth century		
farmhouse.			
12. Group Value			
The barn shares group value with Great Stunnings Farmhouse, Grade II listed.			
13. Landmark Status / 1	ownscape Value		
N/A			
14. Archaeological Interest			
Any surviving historic fabric contributes to its intrinsic archaeological interest. It is possible that the barn has an early			
eighteenth-century core as a building on the same site is illustrated on the 1777 Chapman and Andre Map of Essex.			
15. Overall Condition	verall Condition Very Poor		
Notes:	otes: Severely deteriorating condition in need of urgent attention.		
16. Recommended for i	nclusion Yes		
17. Date of assessment	06/12/2023		

# U18: Cranham Hall Farm

#### **Section A: General Information**

1. Name	Cranham Hall Farm	
2. UID	U18	
3. Address	The Chase, Upminster,	
	Essex	
4. Postcode	RM14 3DB	
5. Grid Ref	TQ 57108 86113	
6a. Conservation Area	Yes	
6b. If yes, which CA	Cranham Conservation Area	
7. Description (Including As		
		oup. Comprising of a courtyard enclosed on four sides with
entrance to east, buildings facing inwards. The farmhouse is at the south-east corner, two-storey yellow stock bricks,		

A nineteenth century farmstead developed as a conesive group. Comprising of a courtyard enclosed on four sides with entrance to east, buildings facing inwards. The farmhouse is at the south-east corner, two-storey yellow stock bricks, pitched roof with an end chimney stack above north wall and another protruding through the west pitch. Modern sash windows. North of the courtyard entrance is a single-storey range with a corner two-storey dovecote with an external door and first floor window. Yellow stock bricks with slated roof, modern rooflight and weatherboarded gable to the south end. Converted to residential in 2007.

8. Age	Pre-1840	
Exact date (if known):		
9. Authenticity	A single significant phase with some alterations and/or extensions	
10. Architectural and Ar	10. Architectural and Artistic Interest	
An early nineteenth century model farm designed for efficient rearing and processing of livestock and farm produce, and storage. The entire complex is homogenous in terms of materials, architectural style and construction techniques. The buildings are constructed of high-quality materials. Minimal unnecessary adornment yet higher decorative standard on the public elevations including the pyramidal roof over the dovecote.		
11. Historic Interest (Including Social and Communal Interest)		
Cranham Hall Farm was originally part of the Cranham Hall Estate. The 1777 Map of Essex by Chapman and Andre		
shows a number of buildings on the same location of the farm complex. However, the U-shaped complex surrounding a courtyard appears on the later 1841 Tithe Map. This layout was likely built during the ownership of Sir Thomas G.		

Apreece who owned the Hall from 1833 to his death in 1842. In 1839 the farm had over 100 acres of land. From 1842 until 1867 the estate passed through several different owners.

#### 12. Group Value

The surviving historic farm buildings share strong group value between them and also form a group with the historic buildings at the core of Cranham Conservation Area.

#### 13. Landmark Status / Townscape Value

The farm complex, including the cottages and the quadrangle, make an important contribution to the character of Cranham Conservation Area

#### 14. Archaeological Interest

Surviving original fabric contributes to the intrinsic archaeological interest of the farm buildings. There is potential for remaining of the eighteenth-century buildings within the site as illustrated on the 1777 Map of Essex by Chapman and Andre.
15. Overall Condition Good

Notes:	
16. Recommended for inclusion	Yes
17. Date of assessment	26/01/2024